

CITY OF WHARTON CITY COUNCIL REGULAR MEETING

Monday, January 23, 2023 7:00 PM

CITY HALL 120 EAST CANEY STREET WHARTON, TEXAS 77488

NOTICE OF CITY OF WHARTON CITY COUNCIL REGULAR MEETING

Notice is hereby given that a City Council Regular Meeting will be held on Monday, January 23, 2023 at 7:00 PM at the Wharton City Hall, 120 East Caney Street, Wharton, Texas, at which time the following subjects will be discussed to-wit:

SEE ATTACHED AGENDA

Dated this 19th day of January 2023.

By: Maker Mayor

I, the undersigned authority, do hereby certify that the above Notice of Meeting of the City Council Regular Meeting is a true and correct copy of said Notice and that I posted a true and correct copy of said Notice on the bulletin board, at City Hall of said City or Town in Wharton, Texas, a place convenient and readily accessible to the general public at all times, and said Notice was posted on January 19, 2023, at 4:30 p.m. and remained so posted continuously for at least 72 hours preceding the scheduled time of said Meeting.

The Wharton City Hall is wheelchair accessible. Access to the building and special parking is available at the primary entrance. Persons with disabilities, who plan to attend this meeting and who may need auxiliary aids or services such as interpreters for persons who are deaf or hearing impaired, readers, or large print, are requested to contact the City Secretary's Office at (979) 532-4811 Ext. 225 or by FAX (979) 532-0181 at least two (2) days prior to the meeting date. BRAILLE IS NOT AVAILABLE.

Dated this 19th day of January 2023.

CITY OF WHARTON

City Secretary



A G E N D A CITY OF WHARTON City Council Regular Meeting Monday, January 23, 2023 City Hall - 7:00 PM

Call to Order - Opening Devotion - Pledge of Allegiance.

Roll Call and Excused Absences.

Public Comments.

Wharton Moment.

Review and Consider:

- 1. Presentation of TDA Form A1024 CDBG Section 3 Goals and Concepts as related to the CDBG Program and Grant Contract CDM-0262.
- City of Wharton Financial Report for December 2022.
- 3. City of Wharton Municipal Election 2023:

Ordinance: An ordinance ordering a City Officer's Election to be held as a joint election with Wharton County Elections Department for the purpose of electing the positions of Mayor and Councilmembers; Providing for the date, time and place of the election, Notice of the Election, Filing Applications; Drawing for Ballot Positions, Use of Accessible Voting System, Appointment of Election Workers, Early Voting and Making Election Returns.

Una ordenanza ordenando una eleccion de funcionarios de la ciudad a celebrarse de forma conjunta con el departamento de elecciones alcalde y del condado de Wharton con el proposito de elegir puestos de concejales; asignando la fecha, Horas, Y presentacion de solicitudes, sorteo para lugares en la balota, use de sistema de votacion accesible, Nombramiento de los trabaj adores de la eleccion, votacion anticipada, Y entrega de los resultados de la eleccion.

- 4. Request from the Beautification Commission to refurbish Railroad Depot Signs as a Boy Scout Eagle Project.
- 5. Resolution: A resolution of the Wharton City Council approving the purchase of an Asphalt Paving machine for the City of Wharton Public Works Department and authorizing the Mayor of the City of Wharton to execute all documents related to said purchase.
- Resolution: A resolution of the Wharton City Council authorizing and ratifying the emergency sanitary sewer line repair in the 500 Block of East Alabama Street and authorizing the City Manager of the City of Wharton to execute all documents related to said ratification.

- Pay Request No. 4 from CF McDonald Electric, Inc., for the Texas HMGP Project DR-4332-0105 COW Critical Facility Generators.
- 8. Resolution: A resolution of the Wharton City Council approving a Utility Service Agreement with the Texas Department of Transportation (TxDOT) for utility service relocations on US-59/future I-69 for reimbursement of costs and authorizing the Mayor of the City of Wharton to execute the agreement.
- 9. Update of City of Wharton Grant Programs.
- 10. Update of City of Wharton on-going Projects.
- <u>11.</u> Appointments, Resignations and Vacancies to the City of Wharton Boards, Commissions and Committees:
 - A. Appointments.
 - B. Resignations.
 - C. Vacancies.
- <u>12.</u> City Council Boards, Commissions and Committee Reports:
 - A. Economic Development Committee meeting held January 9, 2023.
- 13. City Manager's Reports:
 - A. City Secretary/Personnel.
 - B. Code Enforcement.
 - C. Community Services Department/Civic Center.
 - D. Emergency Management.
 - E. E. M. S. Department.
 - F. Facilities Maintenance Department/Wharton Municipal Pool.
 - G. Fire Department.
 - H. Fire Marshal.
 - I. Legal Department.
 - J. Municipal Court.
 - K. Police Department.
 - L. Public Works Department.
 - M. Water/Sewer Department.
 - N. Weedy Lots/Sign Ordinance.
 - O. Wharton Regional Airport.

Adjournment.

City of Wharton 120 E. Caney Street Wharton, TX 77488

CITY COUNCIL COMMUNICATION

Meeting Date:	1/23/2023	Agenda Item:	Presentation of TDA Form A1024 CDBG Section 3 Goals and Concepts as related to the CDBG
			Program and Grant Contract CDM-0262.
City Manage	er: Joseph R. Pace		Date: Thursday, January 19, 2023
Approval:			2 2 2 2 2 2 2 2 2 2 2 2 2 2 2 2 2 2 2 2
	Joseph K. face		
Mayor: Tim	Barker		



City of Wharton

120 E. Caney • Wharton, TX 77488 Phone (979) 532-2491 • Fax (979) 532-0181

MEMORANDUM

DATE: January 18, 2023

FROM: Gwyneth Teves, Director of Planning & Development

TO: Mr. Joseph R. Pace, City Manager

SUBJECT: Presentation of TDA Form A1024 CDBG Section 3 Goals and Concepts

as related to the CDBG Program and Grant Contract CDM-0262

As a requirement of the Community Development Block Grant - Texas Department of Agriculture Grant Contract CDM-0262 the city is required to provide a presentation on Section 3 Goals and Concepts as related to the CDBG Program.

The CDBG-TDA project referenced above is the addition and replacement of sidewalks in the downtown area. Sam Lilley with GrantWorks, as our program administrator, will be present to give the presentation and answer any questions.

If you should have any questions, please contact me at 979-532-2491 ext. 238. Thank You.

A1024 Section 3 Presentation to City of Wharton



The City of Wharton recently received the following grant award:

- Grant Contract No. CDM21-0262
- Award Amount: \$350,000
- Project: Downtown Revitalization
 Program with improvements to sidewalk, curb and driveways, as well as ADA improvements.



The grant is funded through the Community Development Block Grant, via:

 U.S. Department of Housing and Urban Development

and

Texas Department of Agriculture



- As a condition of funding, the City must comply with Section 3 of the Housing and Urban Development Act of 1968.
- To the greatest extent feasible, Grant Recipients must direct economic opportunities generated by CDBG funds to low- and very low-income persons.

In part, this means ensuring that:

- Section 3 Businesses have the information to submit a bid or proposal for the project; and
- Section 3 Workers have information about any available job opportunities related to the project.

For precise definitions, see TxCDBG Policy Issuance 20-01



A company may qualify as a Section 3 Business if:

- it is owned by low-income persons;
- it is owned by Section 8-Assisted housing residents; or
- 75% of all labor hours for the business in a 3 month period are performed by Section 3 Workers

Register at:

 HUD's Section 3 website: https://portalapps.hud.gov/Sec3BusReg/BRegistry/Regist-erBusiness



Section 3 Business

This project is expected to include the following contracting opportunities:

- Grant Administration services (previously selected)
- Engineering Services (previously selected)
- Prime Contractor for sidewalk area and ADA improvements to downtown
- Subcontractors to assist prime with any portion of work.





One may qualify as a Section 3 Worker if:

- Annual income is below the county threshold for the family household size
- A current or recent Youthbuild participant

Register information and search for opportunities at:

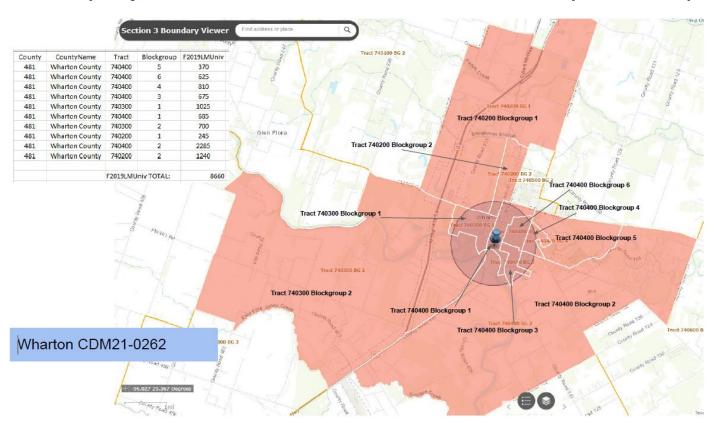
- WorkInTexas.com
- HUD's Section 3 Opportunity Portal <u>https://hudapps.hud.gov/OpportunityPortal/</u>
- [local/regional job board if applicable]



Targeted Section 3 Worker

Section 3 Workers that reside near the project location may also qualify as Targeted Section 3 Workers.

For this project, that service area is defined by this map:





The City will track all hours worked on the project based on the three categories of workers, via project records.

This will require collection of certain income information.



TxCDBG Policy Issuance 20-01

REVISED Policy Issuance 20-01 Section 3 v1.pdf (texasagriculture.gov)

24 CFR Part 75

Electronic Code of Federal Regulations (eCFR)

City of Wharton Resolution NO. 2022-50 signed by Mayor Pro-Tem Don Mueller on 23rd of May 2022.

City of Wharton 120 E. Caney Street Wharton, TX 77488

CITY COUNCIL COMMUNICATION

Meeting Date:	1/23/2023	Agenda Item:	City of Wharton Financial Report for December 2022.
Attached yo	ou will find a copy of the Ci	ty of Whartor	n Financial Report for the month of December 2022.
Finance Dir	ector, Joan Andel, will pres	sent the repo	rt.
	er: Joseph R. Pace		Date: Thursday, January 19, 2023
Approval:	Joseph K. face		
Mayor: Tim	Barker		

Item-2.

10 -General FINANCIAL SUMMARY

ACCT#	ACCOUNT NAME	ANNUAL BUDGET	CURRENT PERIOD	Y-T-D ACTUAL	% OF BUDGET	BUDGET BALANCE	
RE VENUE	SUMMARY						
Ad Valor	um Taxes	848,625.00	126,126.09	170,379.22	20.08	678,245.78	
Sales Ta	x	1,644,389.00	151,031.49	484,891.75	29.49	1,159,497.25	
Other Ta	xes	1,169,295.00	162,945.54	242,786.41	20.76	926,508.59	
License	and Permits	482,107.00	41,834.81	80,683.11	16.74	401,423.89	
Fines an	d Forfeitures	236,834.00	10,791.82	32,924.42	13.90	203,909.58	
Industri	al District Pmt.	1,679,581.00	1,300,000.00	1,300,000.00	77.40	379,581.00	
Charges	for Services	13,750.00	(5.00)	45.00	0.33	13,705.00	
-	and Miscellaneou	46,500.00	2,591.10	9,863.82	21.21	36,636.18	
	ernmental	364,705.00	12,987.00	49,990.04	13.71	314,714.96	
Fransfer		1,254,642.00	90,144.33	180,288.66	14.37	1,074,353.34	
** TOTAL	REVENUES **	7,740,428.00	1,898,447.18	2,551,852.43	32.97	5,188,575.57	
		=======================================	=======================================	##### #####	=====	=======================================	
EXPENDIT	URE SUMMARY			•			
Mayor &	Council	30,325.00	1,410.82	3,626.27	11.96	26,698.73	
City Man		276,311.00	22,457.77	62,624.32	22.66	213,686.68	
city Sec	-	244,989.00	16,358.48	51,460.26	21.01	193,528.74	
	d Professional Se	74,000.00	4,430.25	8,141.20	11.00	65,858.80	
inance		348,855.00	20,403.48	63,369.52	18.17	285,485.48	
	il Courts	178,371.00	14,163.24	37,976.81	21.29	140,394.19	
-	Services	91,900.00	6,934.31	27,595.92	30.03	64,304.08	
Police		2,462,278.00	221,801.31	521,815.84	21.19	1,940,462.16	
rire		480,501.00	83,467.14	143,329.66	29.83	337,171.34	
	forcement	437,185.00	44,997.81	85,605.83	19.58	351,579.17	
	y Management	134,045.00	16,035.14	33,315.90	24.85	100,729.10	
Animal C	• •	79,608.00	7,376.58	17,442.23	21.91	62,165.77	
Communic		637,678.00	54,464.41	123,061.48	19.30	514,616.52	
	& Drainage	1,138,430.00	111,766.53	241,882.09	21.25	896,547.91	
arage		206,051.00	18,970.03	38,007.61	18.45	168,043.39	
~	es Maintenance	300,475.00	21,840.89	58,525.35	19.48	241,949.65	
	lmin/Housing	0.00	0.00	0.00	0.00	0.00	
Recreati	•	29,650.00	3,831.19	4,954.39	16.71	24,695.61	
ool		57,225.00	676.73	3,478.15	6.08	53,746.85	
rants		258,053.00	25,120.99	55,738.50	21.60	202,314.50	
Lease Pa	ryments	0.00	0.00	0.00	0.00	0.00	
Capital	=	200,000.00	0.00	0.00	0.00	200,000.00	
Fransfer	-	74,498.00	0.00	28,000.00	37.58	46,498.00	
	· = · · · · · ·	***************************************					
++ TOTAT	EXPENDITURES **	7,740,428.00	696,507.10	1,609,951.33	20.80	6,130,476.67	

1-17-2023 04:43 PM

CITY OF WHARTON FINANCIAL STATEMENT AS OF: DECEMBER 31ST, 2022 PAGE:

Item-2.

10 -General FINANCIAL SUMMARY

EXCESS	REVENUES/EXPENDITURES	0.00	1,201,940.08	941,901.10	0.00	(941,901.10)	
ACCT#	ACCOUNT NAME	ANNUAL BUDGET	CURRENT PERIOD	Y-T-D ACTUAL	% OF BUDGET	BUDGET BALANCE	

PAGE:

Item-2.

11 -PEG FUND FINANCIAL SUMMARY

ACCT# ACCOUNT NAME	ANNUAL BUDGET	CURRENT PERIOD	Y-T-D ACTUAL	% OF BUDGET	BUDGET BALANCE
REVENUE SUMMARY_					
Other Taxes Interest and Miscellaneou	3,500.00	723.01 3.58	723.01 10.12	20.66 0.00	2,776.99 (10.12)
** TOTAL REVENUES **	3,500.00	726.59	733.13	20.95	2,766.87
EXPENDITURE SUMMARY_					
Operations	3,500.00	0.00	0.00	0.00	3,500.00
** TOTAL EXPENDITURES **	3,500.00	0.00	0.00	0.00	3,500.00
EXCESS REVENUES/EXPENDITURES	0.00	726.59	733.13	0.00	(733.13)

PAGE:

Item-2.

12 -Hotel/Motel FINANCIAL SUMMARY

ACCT# ACCOUNT NAME	ANNUAL BUDGET	CURRENT PERIOD	Y-T-D ACTUAL	% OF BUDGET	BUDGET BALANCE
REVENUE SUMMARY					
Other Taxes Interest and Miscellaneou Intergovernmental Transfers In	240,000.00 100.00 0.00 41,750.00	8,492.08 0.84 0.00 0.00	61,411.85 4.00 0.00 28,000.00	25.59 4.00 0.00 67.07	178,588.15 96.00 0.00 13,750.00
** TOTAL REVENUES **	281,850.00	8,492.92	89,415.85	31.72	192,434.15
EXPENDITURE SUMMARY_					
Operations Transfers-Out	57,500.00 224,350.00	5,571.97 0.00	57,728.16 32,000.00	100.40 14.26	(228.16) 192,350.00
** TOTAL EXPENDITURES **	281,850.00	5,571.97	89,728.16	31.84	192,121.84
EXCESS REVENUES/EXPENDITURES	0.00	2,920.95	(312.31)	0.00	312.31

PAGE:

Item-2.

14 -Seizure FINANCIAL SUMMARY

ACCT# ACCOUNT NAME	ANNUAL BUDGET	CURRENT PERIOD	Y-T-D ACTUAL	% OF BUDGET	BUDGET BALANCE	
REVENUE SUMMARY						
Interest and Miscellaneou Intergovernmental Transfers In	700.00 5,000.00 0.00	16.69 1,689.66 0.00	45.10 1,689.66 0.00	0.00	654.90 3,310.34 0.00	
** TOTAL REVENUES **	5,700.00	1,706.35	1,734.76	30.43	3,965.24	
EXPENDITURE SUMMARY_						
Operations Transfers-Out	5,700.00 0.00	500.00	3,750.00	65.79 0.00	1,950.00	
** TOTAL EXPENDITURES **	5,700.00	500.00	3,750.00	65.79	1,950.00	
EXCESS REVENUES/EXPENDITURES	0.00	1,206.35	(2,015.24)	0.00	2,015.24	

Item-2.

PAGE:

20 -Debt Service Fund FINANCIAL SUMMARY

ACCT# ACCOUNT NAME	ANNUAL BUDGET	CURRENT PERIOD	Y-T-D ACTUAL	% OF BUDGET	BUDGET BALANCE	
REVENUE SUMMARY						
Ad Valorum Taxes Interest and Miscellaneou Intergovernmental Transfers In	1,822,623.00 10,000.00 150,000.00 698,680.00	410,107.97 34.27 0.00 0.00	554,413.21 116.61 0.00 0.00	30.42 1.17 0.00 0.00	1,268,209.79 9,883.39 150,000.00 698,680.00	
** TOTAL REVENUES **	2,681,303.00	410,142.24	554,529.82	20.68	2,126,773.18	
EXPENDITURE SUMMARY						
Lease Payments Transfers-Out	2,681,303.00	58,750.25 0.00	408,805.23	15.25 0.00	2,272,497.77 0.00	
** TOTAL EXPENDITURES **	2,681,303.00	58,750.25	408,805.23	15.25	2,272,497.77	
EXCESS REVENUES/EXPENDITURES	0.00	351,391.99	145,724.59	0.00	(145,724.59)	

1-17-2023 04:43 PM

CITY OF WHARTON FINANCIAL STATEMENT AS OF: DECEMBER 31ST, 2022 PAGE:

Item-2.

30 -Capital Improvement Fund FINANCIAL SUMMARY

ACCT# ACCOUNT NAME	ANNUAL BUDGET	CURRENT PERIOD	Y-T-D ACTUAL	% OF BUDGET	BUDGET BALANCE	
REVENUE SUMMARY						
Interest and Miscellaneou Intergovernmental Transfers In	0.00 0.00 100,000.00	69.66 0.00 0.00	9,852.20 0.00 0.00	0.00 0.00 0.00	(9,852.20) 0.00 100,000.00	ŧ
** TOTAL REVENUES **	100,000.00	68.66	9,852.20	9.85 =====	90,147.80	
EXPENDITURE SUMMARY						
Capital Outlay	100,000.00	0.00	0.00	0.00	100,000.00	
** TOTAL EXPENDITURES **	100,000.00	0.00	0.00	0.00	100,000.00	
EXCESS REVENUES/EXPENDITURES	0.00	68.66	9,852.20	0.00 ======	(9,852.20)	

PAGE:

Item-2.

41 -Water & Sewer Fund FINANCIAL SUMMARY

ACCT# ACCOUNT NAME	ANNUAL BUDGET	CURRENT PERIOD	Y-T-D ACTUAL	% OF BUDGET	BUDGET BALANCE
REVENUE SUMMARY					
Charges for Services	6,021,900.00	441,713.63	1,422,763.85	23.63	4,599,136.15
Interest and Miscellaneou	11,000.00	28,018.71	37,750.20	343.18	(26,750.20)
Intergovernmental	0.00	0.00	0.00	0.00	0.00

** TOTAL REVENUES **	6,032,900.00	469,732.34	1,460,514.05	24.21	4,572,385.95
			=======================================	======	e===========
EXPENDITURE SUMMARY_					
Planning and Comm Develop	261,289.00	9,487.38	27,323.18	10.46	233,965.82
Water/Sewer Admin.	225,565.00	19,737.50	51,289.98	22,74	174,275.02
Water Operations	1,659,784.00	249,653.92	373,234.99	22.49	1,286,549.01
Sewer Operations	1,047,373.00	105,768.92	192,278.98	18.36	855,094.02
Solid Waste Operations	0.00	0.00	0.00	0.00	0.00
Lease Payments	1,053,137.00	29,399.27	209,412.24	19.88	843,724.76
Capital Outlay	604,020.00	0.00	0.00	0.00	604,020.00
Transfers-Out	1,181,732.00	90,144.33	180,288.66	15.26	1,001,443.34
** TOTAL EXPENDITURES **	6,032,900.00	504,191.32	1,033,828.03	17.14	4,999,071.97
	************	ESESS	#c========		
EXCESS REVENUES/EXPENDITURES	0.00	(34,458.98)	426,686.02	0.00	(426,686.02)
	EB355555555				

PAGE:

Item-2.

42 -Solid Waste Fund FINANCIAL SUMMARY

ACCT# ACCOUNT NAME	ANNUAL BUDGET	CURRENT PERIOD	Y-T-D ACTUAL	% OF BUDGET	BUDGET BALANCE
REVENUE SUMMARY_					
Charges for Services	1,690,549.00	141,398.64	424,346.60	25.10	1,266,202.40
Interest and Miscellaneou	800.00	75,20	379.96	47.50	420.04
	•••••		***************************************		
** TOTAL REVENUES **	1,691,349.00	141,473.84	424,726.56	25.11	1,266,622.44
	=======================================	=======================================	***********	=====	
EXPENDITURE SUMMARY					
Solid Waste Operations	1,691,349.00	178,130.60	360,173.44	21.30	1,331,175.56
Lease Payments	0.00	0.00	0.00	0.00	0.00
Transfers-Out	0.00	0.00	0.00	0.00	0.00
** TOTAL EXPENDITURES **	1,691,349.00	178,130.60	360,173.44	21.30	1,331,175.56
	=======================================	=======================================	=======================================	=====	
EXCESS REVENUES/EXPENDITURES	0.00	(36,656.76)	64,553.12	0.00	(64,553.12)

PAGE:

Item-2.

43 -EMS Fund FINANCIAL SUMMARY

ACCT# ACCOUNT NAME	ANNUAL BUDGET	CURRENT PERIOD	Y-T-D ACTUAL	% OF BUDGET	BUDGET BALANCE	
REVENUE SUMMARY						
Charges for Services Interest and Miscellaneou Intergovernmental Transfers In	801,500.00 2,455.00 1,853,681.00 0.00	78,276.77 3,449.07 200,000.00 0.00	234,817.98 9,046.34 200,000.00 0.00	29.30 368.49 10.79 0.00	566,682.02 (6,591.34) 1,653,681.00 0.00	
** TOTAL REVENUES **	2,657,636.00	281,725.84	443,864.32	16.70 =====	2,213,771.68	
EXPENDITURE SUMMARY						
EMS Operations Lease Payments Transfers-Out	2,559,224.00 0.00 98,412.00	195,805.98 0.00 0.00	.530,873.53 0.00 0.00	20.74 0.00 0.00	2,028,350.47 0.00 98,412.00	
** TOTAL EXPENDITURES **	2,657,636.00	195,805.98	530,873.53	19.98	2,126,762.47	
EXCESS REVENUES/EXPENDITURES	0.00	85,919.86	(87,009.21)	0.00	87,009.21	

PAGE: Item-2.

44 -Civic Center Fund FINANCIAL SUMMARY

ACCT# ACCOUNT NAME	ANNUAL BUDGET	CURRENT PERIOD	Y-T-D ACTUAL	% OF BUDGET	BUDGET BALANCE	
REVENUE SUMMARY						
Charges for Services Interest and Miscellaneou Intergovernmental Transfers In	69,851.00 575.00 0.00 244,098.00	4,640.00 2.60 0.00 0.00	• • • •	1.19 0.00	56,783.00 568.13 0.00 212,098.00	
** TOTAL REVENUES **	314,524.00	4,642.60	45,074.87	14.33	269,449.13	
EXPENDITURE SUMMARY						
Civic Center Operations Lease Payments	299,612.00 14,912.00	21,051.26	54,466.57 6,452.11		245,145.43 8,459.89	
** TOTAL EXPENDITURES **	314,524.00	21,051.26	60,918.68	19.37	253,605.32	
EXCESS REVENUES/EXPENDITURES	0.00	(16,408.66)	(15,843.81)	0.00	15,843.81	

PAGE:

Item-2.

45 -Airport Fund FINANCIAL SUMMARY

ACCT# ACCOUNT NAME	ANNUAL BUDGET	CURRENT PERIOD	Y-T-D ACTUAL	% OF BUDGET	BUDGET BALANCE	
REVENUE SUMMARY						
Charges for Services Interest and Miscellaneou Intergovernmental Transfers In	315,000.00 1,410.00 62,000.00 0.00	25,194.03 60.74 0.00 0.00	64,263.40 411.55 0.00 0.00	20.40 29.19 0.00 0.00	250,736.60 998.45 62,000.00 0.00	
** TOTAL REVENUES **	378,410.00	25,254.77	***********	=====		
EXPENDITURE SUMMARY						
Airport Operations Lease Payments	350,661.00 27,749.00	14,238.52 0.00	31,331.51 12,665.23	8.93 45.64	319,329.49 15,083.77	
** TOTAL EXPENDITURES **	378,410.00	14,238.52	43,996.74	11.63	334,413.26	
EXCESS REVENUES/EXPENDITURES	0.00	11,016.25	20,678.21	0.00	(20,678.21)	

1/11/2023 5:19 PM COMPANY: 61 - Consolidated Cash

Check

A11

All

Cash in Bank

ACCOUNT: 1000

TYPE:

STATUS:

FOLIO:

PAGE: 1 CHECK RECONCILIATION REGISTER CHECK DATE: 12/01/2022 THRU 12/3 CLEAR DATE: 0/00/0000 THRU 99/9 Item-2. 0/00/0000 THRU 99/94 STATEMENT:

VOIDED DATE: 0/00/0000 THRU 99/99/9999 0.00 THRU 999,999,999.99 AMOUNT: CHECK NUMBER: 000000 THRU

--DATE-- --TYPE-- NUMBER --------DESCRIPTION------- ----AMOUNT--- STATUS FOLIO CLEAR DATE ACCOUNT

CHECK:							
1000	12/05/2022 CHECK	113575	C4 CONSTRUCTION GROUP, LLC	15,150.00CR	OUTSTND	Α	0/00/0000
1000	12/05/2022 CHECK	113576	C J KEARNEY	1,875.00CR	OUTSTND	A	0/00/0000
1000	12/05/2022 CHECK	113577	ZFNB - TEXAS CORPORATE TRUST	300.00CR	OUTSTND	A	0/00/0000
1000	12/05/2022 CHECK	1.13578	TML GROUP BENEFITS RISK P	83,645.75CR	OUTSTND	Α	0/00/0000
1000	12/05/2022 CHECK	113579	VOID CHECK	0.00	OUTSTND	A	0/00/0000
1000	12/05/2022 CHECK	113580	VOID CHECK	0.00	OUTSTND	A	0/00/0000
1000	12/05/2022 CHECK	113581	VOID CHECK	0.00	OUTSTND	A	0/00/0000
1000	12/07/2022 CHECK	113582	TEXASGULF CREDIT UNION	3,107.00CR	OUTSTND	Α	0/00/0000
1000	12/07/2022 CHECK	113583	JAMES CONSTRUCTION GROUP	58.16CR	OUTSTND	G	0/00/0000
1000	12/07/2022 CHECK	113584	SSS WHARTON CENTER, LLC	94.46CR	OUTSTND	G	0/00/0000
1000	12/07/2022 CHECK	113585	TOWNSEND, WOODIE	60.19CR	OUTSTND	G	0/00/0000
1000	12/07/2022 CHECK	113586	GONZALEZ, ARACELI	32.25CR	OUTSTND	G	0/00/0000
1000	12/07/2022 CHECK	1.13587	QUIDDITY ENGINEERING, LLC	24,304.03CR	OUTSTND	A	0/00/0000
1000	12/07/2022 CHECK	113588	VOID CHECK	0.00	OUTSTND	A	0/00/0000
1000	12/07/2022 CHECK	113589	VOID CHECK	0.00	OUTSTND	A	0/00/0000
1000	12/07/2022 CHECK	113590	VOID CHECK	0.00	OUTSTND	A	0/00/0000
1000	12/07/2022 CHECK	113591	PAUL WEBB	388.00CR	OUTSTND	A	0/00/0000
1000	12/07/2022 CHECK	113592	QUIDDITY ENGINEERING, LLC	4,985.00CR	OUTSTND	Α	0/00/0000
1000	12/07/2022 CHECK	113593	AGENCY 405 - CRIME RECORDS SER	4,00CR	OUTSTND	A	0/00/0000
1000	12/07/2022 CHECK	113594	AQUA-TECH LABORATORIES, I	6,525.50CR	OUTSTND	Α	0/00/0000
1000	12/07/2022 CHECK	113595	AT & T	87,59CR	OUTSTND	A	0/00/0000
1000	12/07/2022 CHECK	113596	AT&T	231.17CR	OUTSTND	A	0/00/0000
1000	12/07/2022 CHECK	113597	AT&T	1,393.58CR	OUTSTND	A	0/00/0000
1000	12/07/2022 CHECK	113598	AUTOZONE, INC.	117.77CR	OUTSTND	A	0/00/0000
1000	12/07/2022 CHECK	113599	BACK 40 CARWASH, LLC	150.00CR	OUTSTND	A	0/00/0000
1000	12/07/2022 CHECK	113600	BARBEE SERVICES, INC.	109.73CR	OUTSTND	A	0/00/0000
1000	12/07/2022 CHECK	113601	BOUND TREE MEDICAL, LLC	1,559.19CR	OUTSTND	A	0/00/0000
1000	12/07/2022 CHECK	113602	BRAZORIA COUNTY WATER LAB	270.00CR	OUTSTND	А	0/00/0000
1000	12/07/2022 CHECK	113603	BUCKEYE CLEANING CENTER	157.83CR	OUTSTND	А	0/00/0000
1000	12/07/2022 CHECK	113604	CAPITAL ONE (WALMART)	1,854.32CR	OUTSTND	А	0/00/0000
1000	12/07/2022 CHECK	113605	VOID CHECK	0.00	OUTSTND	A	0/00/0000
1000	12/07/2022 CHECK	113606	VOID CHECK	0.00	OUTSTND	A	0/00/0000
1000	12/07/2022 CHECK	113607	CENTERPOINT ENERGY	25.61CR	OUTSTND	A	0/00/0000
1000	12/07/2022 CHECK	113608	CHERYL'S EXXON	20.00CR	OUTSTND	A	0/00/0000
1000	12/07/2022 CHECK	113609	CINTAS CORPORATION	886.16CR	OUTSTND	A	0/00/0000
1000	12/07/2022 CHECK	113610	CIVICPLUS, LLC	550.48CR	OUTSTND	A	0/00/0000
1000	12/07/2022 CHECK	113611	CORE & MAIN LP	6,087.50CR	OUTSTND	A	0/00/0000
1000	12/07/2022 CHECK	113612	CRAIG MEYER SCT LLC	1,000.00CR	OUTSTND	A	0/00/0000
1000	12/07/2022 CHECK	113613	CAMPBELL/HARRIS SECURITY EQUIP	19,074.00CR	OUTSTND	A	0/00/0000
1000	12/07/2022 CHECK	113614	CUSTOM CREATIONS	185.00CR	OUTSTND	A	0/00/0000
1000	12/07/2022 CHECK	113614	DIAMOND CLEANING EQUIP CO	2,965.95CR	OUTSTND	A	0/00/0000
1000	12/07/2022 CHECK	113616	DIRECTV	181.98CR	OUTSTND	A	0/00/0000
	· ·	113617	DON ELLIOTT AUTOWORLD	660.43CR	OUTSTND	A	0/00/0000
1000	12/07/2022 CHECK	113617	DSS DRIVING SAFETY SERVICES, L	330.00CR	OUTSTND	A	0/00/0000
1000	12/07/2022 CHECK	117918	DOS DRIVING SAFEII SERVICES, L	330.00CR	COLGIND	^	0,00,0000

CHECK RECONCILIATION REGISTER

1/11/2023 5:19 PM

12/07/2022 CHECK

12/07/2022 CHECK

12/07/2022 CHECK

1000

1000

1000

TYPE

FOLIO:

12/01/2022 THRU 12/34/2020 CHECK DATE: COMPANY: 61 - Consolidated Cash 0/00/0000 THRU 99/99 CLEAR DATE: Item-2 Cash in Bank ACCOUNT: 1000 0/00/0000 THRU 99/99 STATEMENT: Check 0/00/0000 THRU 99/99/9999 VOIDED DATE: All STATUS: 0.00 THRU 999,999,999.99 AMOUNT: A11

--DATE-- --TYPE-- NUMBER -------DESCRIPTION----- ----AMOUNT--- STATUS FOLIO CLEAR DATE ACCOUNT CHECK: 500.00CR OUTSTND A 0/00/0000 12/07/2022 CHECK 113619 JEREMY EDER 1000 390.00CR OUTSTND 0/00/0000 Α 12/07/2022 CHECK 113620 EL CAMPO MEMORIAL HOSPITAL 1000 23.73CR OUTSTND Α 0/00/0000 113621 ELDRIDGE AIR CONDITIONING 12/07/2022 CHECK 1000 OUTSTND А 0/00/0000 113622 EMERGENCY MEDICAL SUPPORT 695.11CR 12/07/2022 CHECK 1000 0/00/0000 200.00CR OUTSTND A 113623 EMMA QUINTERO 12/07/2022 CHECK 1000 OUTSTND A 0/00/0000 110.00CR 113624 SHANNON COURVILLE 12/07/2022 CHECK 1000 0/00/0000 CHTSTND А 113625 FERGUSON ENTERPRISES, INC 8,500.02CR 12/07/2022 CHECK 1000 0/00/0000 811.88CR OUTSTND Α 113626 FORECLOSURE CLEANING & MAINTEN 12/07/2022 CHECK 1000 0/00/0000 OUTSTND Α 207.34CR 113627 FRAZER LTD 12/07/2022 CHECK 1000 0/00/0000 179.00CR OUTSTND Α 12/07/2022 CHECK 113628 GALLS, LLC 1000 OUTSTND Α 0/00/0000 617.10CR 113629 GENE'S WRECKER, 12/07/2022 CHECK 1000 0/00/0000 16,003.72CR OUTSTND Α 113630 GOLD STAR PETROLEUM, INC. 12/07/2022 CHECK 1000 0/00/0000 12.987.00CR 113631 GT DISTRIBUTORS - AUSTIN 12/07/2022 CHECK 1000 0/00/0000 Α OUTSTND 2,230.00CR 113632 JEFFERY L GUBBELS 12/07/2022 CHECK 1000 Α 0/00/0000 638.64CR OUTSTND 113633 GULF COAST PAPER CO 12/07/2022 CHECK 1000 0/00/0000 360.20CR OUTSTND 113634 HALFF ASSOCIATES, INC. 12/07/2022 CHECK 1000 0/00/0000 187.50CR OUTSTND Α 113635 HARRIS COUNTY A/R RADIO 12/07/2022 CHECK 1000 391.75CR OUTSTND А 0/00/0000 113636 HENRY SCHEIN, INC 12/07/2022 CHECK 1000 0/00/0000 OUTSTND Α 113637 HODGES WELDING SUPPLY 264.00CR 12/07/2022 CHECK 1000 OUTSTND Α 0/00/0000 80.00CR 113638 DAVID HUNTER 12/07/2022 CHECK 1000 Α 0/00/0000 OUTSTND 75.71CR 113639 IMPACT PROMOTIONAL SERVICES, L 12/07/2022 CHECK 1000 0/00/0000 OUTSTND A 71.00CR 12/07/2022 CHECK 113640 INSURANCEMET 1000 81.95CR OUTSTND 0/00/0000 113641 THE J P COOKE CO. 12/07/2022 CHECK 1000 0/00/0000 Α 75.00CR OUTSTND 113642 JESSICA ROSALES 12/07/2022 CHECK 1000 0/00/0000 35.00CR OUTSTND Α 113643 KALINA NURSERY, LLC 12/07/2022 CHECK 1000 0/00/0000 OUTSTND Α 200.00CR 113644 KRISTY RICO 12/07/2022 CHECK 1000 OUTSTND 0/00/0000 5,905.00CR A 113645 LINDA ROBERTS, LLC 12/07/2022 CHECK 1000 0/00/0000 OUTSTND Α 113646 LINEBARGER GOGGAN BLAIR 2,300.06CR 12/07/2022 CHECK 1000 0/00/0000 127.41CR OUTSTND Α 113647 LUBER BROS. 12/07/2022 CHECK 1000 0/00/0000 990.59CR OUTSTND 113648 MARTIN ELECTRIC CO., INC 12/07/2022 CHECK 1000 0/00/0000 OUTSTND А 1,819.12CR 113649 MC DONALD SERVICES, INC 12/07/2022 CHECK 1000 0/00/0000 113650 MID-COAST TITLE COMPANY, 840.00CR OUTSTND Α 12/07/2022 CHECK 1000 OUTSTND 0/00/0000 113651 MOTOROLA SOLUTIONS INC. 11,294.46CR 12/07/2022 CHECK 1000 0/00/0000 OUTSTND 334.42CR 113652 MUSTANG CAT 12/07/2022 CHECK 1000 0/00/0000 884.88CR OUTSTND 113653 O'REILLY AUTOMOTIVE STORES, IN 12/07/2022 CHECK 1000 0/00/0000 CUTSTND 0.00 A 113654 VOID CHECK 12/07/2022 CHECK 1000 0/00/0000 374.00CR OUTSTND 113655 OAKBEND MEDICAL GROUP 12/07/2022 CHECK 1000 OUTSTND А 0/00/0000 172,50CR 113656 JOSEPH R PACE 12/07/2022 CHECK 1000 0/00/0000 OUTSTND Α 1,908.08CR 113657 PEKAR'S BODY SHOP, INC. 12/07/2022 CHECK 1000 0/00/0000 OUTSTND 113658 PEST ARREST LL (BUGABUG) 55.00CR 12/07/2022 CHECK 1000 0/00/0000 756.72CR OUTSTND Α PITNEY BOWES GLOBAL FINANCIAL 12/07/2022 CHECK 113659 1000 98.25CR OUTSTND Α 0/00/0000

113660 THE POLICE AND SHERIFFS PRESS,

113661 PRECISION PUMP SYSTEMS

113662 PROSPERITY BANK

0/00/0000

0/00/0000

OUTSTND

OUTSTND A

990.00CR

408.90CR

Α

PAGE:

999999

000000 THRU

CHECK NUMBER:

1/11/2023 5:19 PM

CHECK RECONCILIATION REGISTER

COMPANY: 61 - Consolidated Cash ACCOUNT: 1000 Cash in Cash in Bank

Check TYPE: All STATUS: All FOLIO:

CHECK DATE: CLEAR DATE: STATEMENT:

12/01/2022 THRU 12/3 0/00/0000 THRU 99/9 Item-2. 0/00/0000 THRU 99/9 0/00/0000 THRU 99/99/9999

PAGE: 3

VOIDED DATE: 0.00 THRU 999,999,999.99 AMOUNT: 000000 THRU 999999 CHECK NUMBER:

ACCOUNT	DATE	TYPE	NUMBER	DESCRIPTION	AMOUNT	STATUS 1	FOLIO	CLEAR DATE	
CHECK:			- 		0.00	OUTSTND	Α	0/00/0000	
1000	12/07/2022	CHECK		VOID CHECK	303.75CR	OUTSTND		0/00/0000	
1000	12/07/2022	CHECK	113664	QUIDDITY ENGINEERING, LLC	670.05CR	OUTSTND		0/00/0000	
1000	12/07/2022		113665	QUILL CORPORATION	0.00	OUTSTND		0/00/0000	
1000	12/07/2022	CHECK	113666	VOID CHECK	311.80CR	OUTSTND		0/00/0000	
1000	12/07/2022		113667	RATH PLUMBING CO	1,175.21CR	OUTSTND		0/00/0000	
1000	12/07/2022	CHECK	113668	RICHMOND RD. TRUCK & AUTO PART	0.00	OUTSTND		0/00/0000	
1000	12/07/2022	CHECK	113669	VOID CHECK	194.18CR	OUTSTND		0/00/0000	
1000	12/07/2022	CHECK	113670	SAFETY KLEEN SYSTEMS, INC	130.00CR	OUTSTND		0/00/0000	
1000	12/07/2022	CHECK	113671	SAFETY SHOE DISTRIBUTORS, LLP	33.12CR	OUTSTND		0/00/0000	
1000	12/07/2022		113672	SHOPPA'S FARM SUPPLY	348.80CR	OUTSTND	-	0/00/0000	
1000	12/07/2022	CHECK	113673	SPARKLIGHT/ NEWWAVE	204.75CR	OUTSTND		0/00/0000	
1000	12/07/2022	CHECK	113674	STAR PARTS INC	204.75CR 0.00	OUTSTND		0/00/0000	
1000	12/07/2022	CHECK	113675	VOID CHECK		OUTSTND		0/00/0000	
1000	12/07/2022	CHECK	113676	STROUHAL TIRE	2,078.88CR 0.00	OUTSTND		0/00/0000	
1000	12/07/2022	CHECK	113677	VOID CHECK	310.88CR	OUTSTNE		0/00/0000	
1000	12/07/2022	CHECK	113678	STRYKER SALES CORPORATION	181.00CR	OUTSTNE		0/00/0000	
1000	12/07/2022	CHECK	113679	PATRICK KRPEC DBA	200.00CR	OUTSTNE		0/00/0000	
1000	12/07/2022	CHECK	113680	TAMARA MCGREW		OUTSTNE		0/00/0000	
1000	12/07/2022	CHECK	113681	TEC-TRONIC SYSTEMS, INC	504.89CR	OUTSTNE		0/00/0000	
1000	12/07/2022	CHECK	113682	TEXAS COMMISSION ON	7,945.40CR 945.70CR	OUTSTNE		0/00/0000	
1000	12/07/2022	CHECK	113683	TEXAS COMMUNICATIONS OF BRYAN		OUTSTNE		0/00/0000	
1000	12/07/2022	CHECK	113684	TEXAS FLOODPLAIN	100.00CR	OUTSTNI		0/00/0000	
1000	12/07/2022	CHECK	113685	THOMSON REUTERS - WEST	242.11CR	OUTSTNI		0/00/0000	
1000	12/07/2022	CHECK	113686	TOUGH COUNTRY OUTFITTERS	404.30CR	OUTSTNI		0/00/0000	
1000	12/07/2022		113687	TRACTOR SUPPLY CREDIT PLAN	72.98CR	QUISTNI		0/00/0000	
1000	12/07/2022	CHECK	113688	TRADITIONS CHEVROLET	445.48CR	OUTSTNI		0/00/0000	
1000	12/07/2022	CHECK	113689	TRAFCO INDUSTRIES, INC.	840.00CR	OUTSTN		0/00/0000	
1000	12/07/2022		113690	TYLER TECHNOLOGIES, INC.	274.00CR	OUTSTNI		0/00/0000	
1000	12/07/2022	CHECK	113691	UPS	46.39CR	OUTSTNI		0/00/0000	
1000	12/07/2022		113692	USA BLUE BOOK	667.49CR	OUTSTN		0/00/0000	
1000	12/07/2022		113693	VC3 INC	455.93CR 97.14CR			0/00/0000	
1000	12/07/2022		113694	VERIZON CONNECT NWF, INC.	1.064.87CR			0/00/0000	
1000	12/07/2022		113695	VERIZON WIRELESS	2,513.70CR			0/00/0000	
1000	12/07/2022		113696	WALLER COUNTY ASPHALT	1,662.83CR			0/00/0000	
1000	12/07/2022		113697	WHARTON COUNTY ELECTRIC C	0.00	OUTSTN		0/00/0000	
1000	12/07/2022		113698	VOID CHECK	0.00	OUTSTN		0/00/0000	
1000	12/07/202		11369 9	VOID CHECK				0/00/0000	
1000	12/07/202		113700	PAUL WEBB	4,430.25CR 7.00CR			0/00/0000	
1000	12/07/202		113701	WHARTON EZ LUBE	140.69CR			0/00/0000	
1000	12/07/202		113702	WHARTON FEED & SUPPLY	97.14CR			0/00/0000	
1000	12/07/202		113703	WHARTON FORD	42.00CR			0/00/0000	
1000	12/07/202		113704	WHARTON LAWN & GARDEN	42.00CR 135.00CR			0/00/0000	
1000	12/07/202		113705	LARRY SITKA				0/00/0000	
1000	12/07/202	2 CHECK	113706	WHARTON VETERINARY CLINIC, PLI	, 309.75CR	. 0015114		-,,	

- Page 33 -

CHECK RECONCILIATION REGISTER

1/11/2023 5:19 PM

COMPANY: 61 - Consolidated Cash ACCOUNT: 1000 Cash in Bank

TYPE: Check STATUS: All FOLIO: All CHECK DATE: 12/01/2022
CLEAR DATE: 0/00/0000
STATEMENT: 0/00/0000
VOIDED DATE: 0/00/0000

AMOUNT:

CHECK NUMBER:

12/01/2022 THRU 12/31/2022 0/00/0000 THRU 99/99 0/00/0000 THRU 99/99 0/00/0000 THRU 99/99/9999

0.00 THRU 999,999,999.99 000000 THRU 999999

PAGE: 4

ACCOUNT --DATE-- --TYPE-- NUMBER ------DESCRIPTION----- ----AMOUNT--- STATUS FOLIO CLEAR DATE

						- -	
CHECK:				500.00CR	OUTSTND	A	0/00/0000
1000	12/16/2022 CHECK		UNITED STATES POST OFFICE	250.28CR	OUTSTND	A	0/00/0000
1000	12/16/2022 CHECK	113708	PROSPERITY BANK	58,450.25CR	OUTSTND	Α	0/00/0000
1000	12/28/2022 CHECK	113709		2,150,00CR	OUTSTND	A	0/00/0000
1000	12/19/2022 CHECK	113710	C J KEARNEY	1,227.50CR	OUTSTND	A	0/00/0000
1000	12/19/2022 CHECK	113711	PAUL WEBB	7,531.00CR	OUTSTND	A	0/00/0000
1000	12/19/2022 CHECK	113712	ABA MORIAH	353.73CR	OUTSTND	Α	0/00/0000
1000	12/19/2022 CHECK	113713	AMAZON CAPITAL SERVICES	395.00CR	OUTSTND	A	0/00/0000
1000	12/19/2022 CHECK	113714	ARCIT	212.39CR	OUTSTND	Α	0/00/0000
1000	12/19/2022 CHECK	113715	ASCO EQUIPMENT	1,624.28CR	OUTSTND	A	0/00/0000
1000	12/19/2022 CHECK	113716	AT & T	0.00	OUTSTND	A	0/00/0000
1000	12/19/2022 CHECK	113717	VOID CHECK	5,921.51CR	OUTSTND	A	0/00/0000
1000	12/19/2022 CHECK	113718	BARBEE SERVICES, INC.	5,667.23CR	OUTSTND	Α	0/00/0000
1000	12/19/2022 CHECK	113719	BOUND TREE MEDICAL, LLC	0.00	OUTSTND	A	0/00/0000
1000	12/19/2022 CHECK	113720	VOID CHECK	390,600.00CR	OUTSTND	A	0/00/0000
1000	12/19/2022 CHECK	113721	C.F. MCDONALD ELECTRIC	463,27CR	OUTSTND	A	0/00/0000
1000	12/19/2022 CHECK	113722	CAPITAL ONE (WALMART)	139.00CR	OUTSTND	A	0/00/0000
1000	12/19/2022 CHECK	113723	CE SOLUTIONS	1,253.07CR	OUTSTND	A	0/00/0000
1000	12/19/2022 CHECK	113724	CENTERPOINT ENERGY	0.00	OUTSTND	A	0/00/0000
1000	12/19/2022 CHECK	113725	VOID CHECK	10,00CR	OUTSTND	A	0/00/0000
1000	12/19/2022 CHECK	113726	CINDY HERNANDEZ	79.33CR	OUTSTND	A	0/00/0000
1000	12/19/2022 CHECK	113727	DON ELLIOTT AUTOWORLD		OUTSTND	A	0/00/0000
1000	12/19/2022 CHECK	113728	DSS DRIVING SAFETY SERVICES, L	182.50CR	OUTSTND	A	0/00/0000
1000	12/19/2022 CHECK	113729	DXI INDUSTRIES, INC.	1,919.40CR	OUTSTND	A	0/00/0000
1000	12/19/2022 CHECK	113730	EL CAMPO MEMORIAL HOSPITAL	80.00CR	OUTSTND	A	0/00/0000
1000	12/19/2022 CHECK	113731	EMERGENCY MEDICAL SUPPORT	111.00CR	1.5	A	0/00/0000
1000	12/19/2022 CHECK	113732	BEN EVANS	198.47CR	OUTSTND	A	0/00/0000
1000	12/19/2022 CHECK	113733	PAULA FAVORS	102.48CR	OUTSTND		0/00/0000
1000	12/19/2022 CHECK	113734	FERGUSON ENTERPRISES, INC	1,950.07CR	OUTSTND	A	0/00/0000
1000	12/19/2022 CHECK	113735	FLORES TIRE SERVICE, INC.	7,564.00CR	OUTSTND	A	0/00/0000
1000	12/19/2022 CHECK	113736	FORECLOSURE CLEANING & MAINTEN	811.88CR	OUTSTND	A	0/00/0000
1000	12/19/2022 CHECK	113737		283.19CR	OUTSTND	A	• •
1000	12/19/2022 CHECK	113738	GFL ENVIRONMENTAL (WCA)	115,191.45CR	OUTSTND	A	0/00/0000 0/00/0000
1000	12/19/2022 CHECK	113739		0.00	OUTSTND	A	
1000	12/19/2022 CHECK	113740	GREAT WESTERN DINING SERVICE,	260.00CR	OUTSTND	A	0/00/0000
1000	12/19/2022 CHECK	113741	HAWKINS, INC	1,980.00CR	OUTSTND	A	0/00/0000
1000	12/19/2022 CHECK	113742	HDR ENGINEERING, INC.	7,900.00CR	OUTSTND	A	0/00/0000
1000	12/19/2022 CHECK	113743	HENRY SCHEIN, INC	314.10CR	OUTSTND	A	0/00/0000
1000	12/19/2022 CHECK	113744	HTI CONSTRUCTION	92,350.80CR	OUTSTND	A	0/00/0000
1000	12/19/2022 CHECK	113745	IMPACT PROMOTIONAL SERVICES, L	153.03CR	OUTSTND	Α	0/00/0000
1000	12/19/2022 CHECK	113746	KALINA NURSERY, LLC	200.00CR	OUTSTND	A	0/00/0000
1000	12/19/2022 CHECK	113747		662.15CR	OUTSTND	A	0/00/0000
1000	12/19/2022 CHECK	113748		135.00CR	OUTSTND	Α	0/00/0000
1000	12/19/2022 CHECK	113749		66.25CR	OUTSTND	A	0/00/0000
	12/19/2022 CHECK	113750		830.00CR	OUTSTND	A	0/00/0000
1000	12/15/2022 CRECK	,,	•				

1/11/2023 5:19 PM

COMPANY: 61 - Consolidated Cash ACCOUNT: 1000 Cash in Bank

Check TYPE: STATUS: All A11

FOLIO:

12/01/2022 THRU 12/3 /2022 CHECK DATE: 0/00/0000 THRU 99/9 CLEAR DATE: Item-2 0/00/0000 THRU 99/9 STATEMENT: 0/00/0000 THRU 99/99/9999 VOIDED DATE: 0.00 THRU 999,999,999.99 AMOUNT: 000000 THRU CHECK NUMBER:

PAGE:

5

--DATE-- --TYPE-- NUMBER --------DESCRIPTION----- STATUS FOLIO CLEAR DATE ACCOUNT CHECK: 12/19/2022 CHECK 113751 MOBLIE ELECTRIC POWER SOLUTION 379.99CR OUTSTND A 0/00/0000 1000 1,438.74CR 0/00/0000 OUTSTND Α 12/19/2022 CHECK 113752 O'REILLY AUTOMOTIVE STORES, IN 1000 0/00/0000 0.00 OUTSTND А 113753 VOID CHECK 12/19/2022 CHECK 1000 365.00CR OUTSTND Α 0/00/0000 113754 PEST ARREST LL (BUGABUG) 12/19/2022 CHECK 1000 0/00/0000 500.00CR OUTSTND Α 113755 PITNEY BOWES BANK INC 12/19/2022 CHECK 1000 17.60CR OUTSTND Α 0/00/0000 113756 THE POLICE AND SHERIFFS PRESS. 12/19/2022 CHECK 1000 0/00/0000 OUTSTND Α 2,038,89CR 113757 PROSPERITY BANK 12/19/2022 CHECK 1000 12/19/2022 VOIDED 58,450.25CR VOIDED Α 113758 PROSPERITY BANK 12/19/2022 CHECK 1000 8,133.48CR OUTSTND Α 0/00/0000 113759 PRUDENTIA, INC. 1000 12/19/2022 CHECK 0/00/0000 113760 QUIDDITY ENGINEERING, LLC 472.50CR OUTSTND Α 12/19/2022 CHECK 1000 537.98CR OUTSTND Α 0/00/0000 113761 QUILL CORPORATION 12/19/2022 CHECK 1000 0/00/0000 OUTSTND Α 113762 R2G WAFFLE-WINGS & MORE 700.00CR 12/19/2022 CHECK 1000 OUTSTND 4,014.71CR Α 0/00/0000 113763 RAVE WIRELESS, INC. 12/19/2022 CHECK 1000 OUTSTND Α 0/00/0000 113764 RELIANCE CHEVROLET BUICK GMC C 318.00CR 12/19/2022 CHECK 1000 0/00/0000 OUTSTND A 29,330.14CR 113765 RELIANT ENERGY 12/19/2022 CHECK 1000 0.00 OUTSTND 0/00/0000 113766 VOID CHECK 12/19/2022 CHECK 1000 0/00/0000 OUTSTND Α 0.00 113767 VOID CHECK 12/19/2022 CHECK 1000 Α 0/00/0000 0.00 OUTSTND 113768 VOID CHECK 1000 12/19/2022 CHECK 0/00/0000 OUTSTND Α 0.00 113769 VOID CHECK 12/19/2022 CHECK 1000 0/00/0000 OUTSTND 0.00 12/19/2022 CHECK 113770 VOID CHECK 1000 OUTSTND A 0/00/0000 0.00 113771 VOID CHECK 1000 12/19/2022 CHECK 0/00/0000 OUTSTND Α 0.00 113772 VOID CHECK 12/19/2022 CHECK 1000 0/00/0000 0.00 OUTSTND 12/19/2022 CHECK 113773 VOID CHECK 1000 0/00/0000 OUTSTND Α 0.00 113774 VOID CHECK 12/19/2022 CHECK 1000 OUTSTND Α 0/00/0000 0.00 113775 VOID CHECK 12/19/2022 CHECK 1000 OUTSTND Α 0/00/0000 0.00 113776 VOID CHECK 12/19/2022 CHECK 1000 OUTSTND Α 0/00/0000 0.00 113777 VOID CHECK 12/19/2022 CHECK 1000 0/00/0000 OUTSTND Α 0.00 113778 VOID CHECK 12/19/2022 CHECK 1000 0/00/0000 0.00 OUTSTND Α 113779 VOID CHECK 12/19/2022 CHECK 1000 0/00/0000 0.00 OUTSTND VOID CHECK 12/19/2022 CHECK 113780 1000 OUTSTND 0/00/0000 Α 0.00 113781 VOID CHECK 12/19/2022 CHECK 1000 0/00/0000 OUTSTND Α 1,668.35CR 113782 RICHMOND RD. TRUCK & AUTO PART 12/19/2022 CHECK 1000 0/00/0000 OUTSTND 1,763.96CR 113783 RICOH USA, INC. 12/19/2022 CHECK 1000 0/00/0000 72.97CR OUTSTND Α 113784 SCHMIDT IMPLEMENT INC. 12/19/2022 CHECK 1000 OUTSTND Α 0/00/0000 1.623.59CR 113785 SOUTH TEXAS CORRUGATED 1000 12/19/2022 CHECK 0/00/0000 OUTSTND 111.65CR Α 113786 STAR PARTS INC 12/19/2022 CHECK 1000 OUTSTND 0/00/0000 523.89CR Α 113787 STROUHAL TIRE 12/19/2022 CHECK 1000 122.75CR QUISTND Α 0/00/0000 113788 PATRICK KRPEC DBA 12/19/2022 CHECK 1000 0/00/0000 113789 T'S QUALITY AUTOMOTIVE, INC 599.50CR OUTSTND Α 12/19/2022 CHECK 1000

113790 TEC-TRONIC SYSTEMS, INC

113793 TRACTOR SUPPLY CREDIT PLAN

113794 TX BBG CONSULTING, INC.

113792 TITAN AVIATION FUELS

113791 TERRYBERRY

12/19/2022 CHECK

12/19/2022 CHECK

12/19/2022 CHECK

12/19/2022 CHECK

12/19/2022 CHECK

1000

1000

1000

1000

1000

0/00/0000

0/00/0000

0/00/0000

0/00/0000

0/00/0000

OUTSTND

OUTSTND

QUTSTND

OUTSTND A

OUTSTND A

Α

Α

130.97CR

34.29CR

1,021.86CR

28,179.43CR

42.570.88CR

1/11/2023 5:19 PM

COMPANY: 61 - Consolidated Cash ACCOUNT: 1000 Cash in Cash in Bank

Check TYPE: STATUS: All FOLIO: A11

CHECK RECONCILIATION REGISTER

PAGE: 6 12/01/2022 THRU 12/3//2022 CHECK DATE: 0/00/0000 THRU 99/9 Item-2. CLEAR DATE: STATEMENT:

AMOUNT:

CHECK NUMBER:

0/00/0000 THRU 99/9 0/00/0000 THRU 99/99/9999 VOIDED DATE:

0.00 THRU 999,999,999.99 000000 THRU 999999

CHECK:	ACCOUNT	DATE	TYPE 	NUMBER	DESCRIE	PTION	AMOUNT	STATUS	FOLIO	CLEAR DATE	
1000 12/19/2022 CHECK 113796	CHECK:					· • • • • • • • • • • • • • • • • • • •	0.00	OUTGTNE		0/00/0000	
1000 12/19/2022 CHECK 113797 VIRILED BON	1000									•	
1000 12/19/2022 CHECK 113798 HIARTON CO CLERK 12100CR OUTSTND A 0/00/0000 12/19/2022 CHECK 113800 HIARTON CO CLERK 7.00CR OUTSTND A 0/00/0000 12/19/2022 CHECK 113801 HIARTON CO CLERK 218.40CR OUTSTND A 0/00/0000 12/19/2022 CHECK 113801 HIARTON CE LUBE 7.00CR OUTSTND A 0/00/0000 12/19/2022 CHECK 113801 HIARTON DELED & SUPPLY 218.40CR OUTSTND A 0/00/0000 12/21/2022 CHECK 113802 TEXASGUE CREDIT UNION 3,107.00CR OUTSTND A 0/00/0000 12/21/2022 CHECK 113803 HIARTON DURNAL SPECTATOR 452.15CR OUTSTND A 0/00/0000 12/21/2022 CHECK 113803 VOID CHECK 0.00 OUTSTND A 0/00/0000 12/21/2022 CHECK 113805 VOID CHECK 0.00 OUTSTND A 0/00/0000 12/21/2022 CHECK 113805 VOID CHECK 0.00 OUTSTND A 0/00/0000 12/21/2022 CHECK 113805 VOID CHECK 0.00 OUTSTND A 0/00/0000 12/21/2022 CHECK 113807 AFLAC 0.00 OUTSTND A 0/00/0000 12/21/2022 CHECK 113809 VOID CHECK 0.00 OUTSTND A 0/00/0000 12/21/2022 CHECK 113809 VOID CHECK 0.00 OUTSTND A 0/00/0000 12/21/2022 CHECK 113809 VOID CHECK 0.00 OUTSTND A 0/00/0000 12/21/2022 CHECK 113809 VOID CHECK 0.00 OUTSTND A 0/00/0000 12/21/2022 CHECK 113809 VOID CHECK 0.00 OUTSTND A 0/00/0000 12/21/2022 CHECK 113801 UNITED STATES FOST OFFICE 1,103.65CR OUTSTND A 0/00/0000	1000					-				• •	
1000 12/19/2022 CHECK 113799 WHARTON CO CLERK 1000 12/19/2022 CHECK 113800 WHARTON FED & SUPPLY 218.40CR OUTSTND A 0/00/0000 1000 12/19/2022 CHECK 113801 WHARTON JOURNAL SPECTATOR 452.15CR OUTSTND A 0/00/0000 TEXASGULE CREDIT UNION 3,107.00CR OUTSTND A 0/00/0000 T	1000									•	
1000	1000					K				•	
1000 12/19/2022 CHECK 113801 WHARTON JOURNAL SPECTATOR 452.15CR OUTSTND A 0/00/0000 12/21/2022 CHECK 113801 TEXASGULF CREDIT UNION 3,107.00CR OUTSTND A 0/00/0000 1000 12/21/2022 CHECK 113803 TEXASGULF CREDIT UNION 3,107.00CR OUTSTND A 0/00/0000 12/21/2022 CHECK 113804 VOID CHECK 0.00 OUTSTND A 0/00/0000 12/21/2022 CHECK 113805 VOID CHECK 0.00 OUTSTND A 0/00/0000 12/21/2022 CHECK 113806 Sun Life Financial 3,002.78CR OUTSTND A 0/00/0000 12/21/2022 CHECK 113807 AFLAC 1,813.65CR OUTSTND A 0/00/0000 12/21/2022 CHECK 113807 AFLAC 1,813.65CR OUTSTND A 0/00/0000 12/21/2022 CHECK 113808 VOID CHECK 0.00 OUTSTND A 0/00/0000 12/21/2022 CHECK 113807 VOID CHECK 0.00 OUTSTND A 0/00/0000 12/21/2022 CHECK 113808 VOID CHECK 0.00 OUTSTND A 0/00/0000 12/21/2022 CHECK 113807 VOID CHECK 0.00 OUTSTND A 0/00/0000 12/21/2022 CHECK 113807 VOID CHECK 0.00 OUTSTND A 0/00/0000 12/21/2022 CHECK 113801 UNITED STATES POST OFFICE 1,103.65CR OUTSTND A 0/00/0000 12/21/2022 CHECK 113801 UNITED STATES POST OFFICE 1,103.65CR OUTSTND A 0/00/0000 DEPOSIT TOTAL: 0.00 INTEREST TOTAL: 0.00 SERVICE CHARGE TOTAL: 0.00 SERVICE CH	1000										
1000 12/21/2022 CHECK 113807 TEXASCULF CREDIT UNION 3,107.00CR OUTSTND A 0/00/0000 1000 12/27/2022 CHECK 113804 VOID CHECK 0.00 OUTSTND A 0/00/0000 12/27/2022 CHECK 113805 VOID CHECK 0.00 OUTSTND A 0/00/0000 12/27/2022 CHECK 113805 VOID CHECK 0.00 OUTSTND A 0/00/0000 1000 12/27/2022 CHECK 113805 VOID CHECK 0.00 OUTSTND A 0/00/0000 1000 12/27/2022 CHECK 113806 Sun Life Financial 3,002.78CR OUTSTND A 0/00/0000 1000 12/27/2022 CHECK 113807 AFLAC 1,813.65CR OUTSTND A 0/00/0000 1000 12/27/2022 CHECK 113807 VOID CHECK 0.00 OUTSTND A 0/00/0000 1000 12/27/2022 CHECK 113808 VOID CHECK 0.00 OUTSTND A 0/00/0000 1000 12/27/2022 CHECK 113809 VOID CHECK 0.00 OUTSTND A 0/00/0000 1000 12/27/2022 CHECK 113809 VOID CHECK 0.00 OUTSTND A 0/00/0000 12/27/2022 CHECK 113801 UNITED STATES POST OFFICE 1,103.65CR OUTSTND A 0/00/0000 12/27/2022 CHECK 113810 UNITED STATES POST OFFICE 1,103.65CR OUTSTND A 0/00/0000 OUTSTN	1000	- , ,									
1000 12/21/2022 CHECK 113803 TML GROUP BENEFITS RISK P 1000 12/27/2022 CHECK 113805 VOID CHECK 0.00 OUTSTND A 0/00/0000 1000 12/27/2022 CHECK 113805 VOID CHECK 0.00 OUTSTND A 0/00/0000 1000 12/27/2022 CHECK 113805 Sun Life Financial 3,002.78CR OUTSTND A 0/00/0000 1000 12/27/2022 CHECK 113807 AFLAC 0.00 OUTSTND A 0/00/0000 1000 12/27/2022 CHECK 113808 VOID CHECK 0.00 OUTSTND A 0/00/0000 1000 12/27/2022 CHECK 113809 VOID CHECK 0.00 OUTSTND A 0/00/0000 1000 12/27/2022 CHECK 113800 VOID CHECK 0.00 OUTSTND A 0/00/0000 1000 12/27/2022 CHECK 113801 Legal Shield 425.55CR OUTSTND A 0/00/0000 1000 12/27/2022 CHECK 113801 UNITED STATES POST OFFICE 1,103.65CR OUTSTND A 0/00/0000 1000 12/27/2022 CHECK 113801 UNITED STATES POST OFFICE 1,103.65CR OUTSTND A 0/00/0000 1000 12/27/2022 CHECK 113801 UNITED STATES FOST OFFICE 1,103.65CR OUTSTND A 0/00/0000 1000 12/27/2022 CHECK 113801 UNITED STATES FOST OFFICE 1,103.65CR OUTSTND A 0/00/0000 TOTALS FOR ACCOUNT 1000 CHECK TOTAL: 0.00 MISCELLANEOUS TOTAL: 0.00 MISCELLANEOUS TOTAL: 0.00 BANK-DRAFT TOTAL: 0.00 TOTALS FOR Consolidated Cash CHECK TOTAL: 1,274,980.32CR DEPOSIT TOTAL: 0.00 TOTALS FOR CONSOLIDATED TOTAL: 0.00 SERVICE CHARGE TOTAL: 0.00 MISCELLANEOUS TOTAL: 0.00 SERVICE CHARGE TOTAL: 0.00	1000									• •	
1000 12/27/2022 CHECK 113804 VOID CHECK 0.00 OUTSTND A 0/00/0000 12/27/2022 CHECK 113805 VOID CHECK 0.00 OUTSTND A 0/00/0000 12/27/2022 CHECK 113805 VOID CHECK 0.00 OUTSTND A 0/00/0000 Sun Life Financial 3.002.78CR OUTSTND A 0/00/0000 Sun Life Financial 1.813.65CR OUTSTND A 0/00/0000 Sun Life Financial 1.813.65CR OUTSTND A 0/00/0000 OUTSTND A 0	1000						•				
1000 12/27/2022 CHECK 113805 VOID CHECK 0.00 OUTSIND A 0/00/0000 12/27/2022 CHECK 113806 Sun Life Financial 3,002.78CR OUTSIND A 0/00/0000 12/27/2022 CHECK 113807 AFLAC 1,813.65CR OUTSIND A 0/00/0000 12/27/2022 CHECK 113807 AFLAC 0.00 OUTSIND A 0/00/0000 12/27/2022 CHECK 113808 VOID CHECK 0.00 OUTSIND A 0/00/0000 12/27/2022 CHECK 113809 VOID CHECK 0.00 OUTSIND A 0/00/0000 12/27/2022 CHECK 113810 Legal Shield 425.55CR OUTSIND A 0/00/0000 12/27/2022 CHECK 113810 UNITED STATES POST OFFICE 1,103.65CR OUTSIND A 0/00/0000 DEPOSIT TOTAL: 0.00 OUTSIND A 0/00/0000 DEPO	1000					ITS RISK P	•				
1000 12/27/2022 CHECK 113805 SUN Life Financial 3,002.78CR OUTSTND A 0/00/0000 1000 12/27/2022 CHECK 113807 AFLAC 1,813.65CR OUTSTND A 0/00/0000 1000 12/27/2022 CHECK 113809 VOID CHECK 0.00 OUTSTND A 0/00/0000 1000 12/27/2022 CHECK 113809 VOID CHECK 0.00 OUTSTND A 0/00/0000 1000 12/27/2022 CHECK 113809 VOID CHECK 0.00 OUTSTND A 0/00/0000 1000 12/27/2022 CHECK 113801 Legal Shield 425.55CR OUTSTND A 0/00/0000 1000 12/27/2022 CHECK 113810 Legal Shield 425.55CR OUTSTND A 0/00/0000 1000 12/30/2022 CHECK 113811 UNITED STATES POST OFFICE 1,103.65CR OUTSTND A 0/00/0000 1000 12/30/2022 CHECK 113811 UNITED STATES POST OFFICE 1,103.65CR OUTSTND A 0/00/0000 1000 12/30/2022 CHECK 113811 UNITED STATES POST OFFICE 1,103.65CR OUTSTND A 0/00/0000 1000 12/30/2022 CHECK 113811 UNITED STATES POST OFFICE 1,103.65CR OUTSTND A 0/00/0000 1000 1000 12/30/2022 CHECK 113811 UNITED STATES POST OFFICE 1,274,980.32CR DEPOSIT TOTAL: 0.00	1000	12/27/2022	CHECK							• •	
1000 12/27/2022 CHECK 113807 AFLAC 1,813.65CR OUTSIND A 0/00/0000 12/27/2022 CHECK 113808 VOID CHECK 0.00 OUTSIND A 0/00/0000 12/27/2022 CHECK 113809 VOID CHECK 0.00 OUTSIND A 0/00/0000 1000 12/27/2022 CHECK 113809 VOID CHECK 0.00 OUTSIND A 0/00/0000 12/27/2022 CHECK 113810 Legal Shield 425.55CR OUTSIND A 0/00/0000 12/27/2022 CHECK 113811 UNITED STATES POST OFFICE 1,103.65CR OUTSIND A 0/00/0000 TOTALS FOR ACCOUNT 1000 CHECK TOTAL: 1,274,980.32CR DEPOSIT TOTAL: 0.00 MISCELLANEOUS TOTAL: 0.00 MISCELLANEOUS TOTAL: 0.00 EFT TOTAL: 0.00 TOTAL: 0.00 TOTAL: 0.00 MISCELLANEOUS TOTAL: 0.00 MI	1000									• •	
1000 12/27/2022 CHECK 113808 VOID CHECK 0.00 OUTSTND A 0/00/0000 1000 12/27/2022 CHECK 113808 VOID CHECK 0.00 OUTSTND A 0/00/0000 1000 12/27/2022 CHECK 113809 VOID CHECK 0.00 OUTSTND A 0/00/0000 1000 12/27/2022 CHECK 113801 Legal Shield 425.55CR OUTSTND A 0/00/0000 1000 12/30/2022 CHECK 113811 UNITED STATES POST OFFICE 1,103.65CR OUTSTND A 0/00/0000 1000 12/30/2022 CHECK 113811 UNITED STATES POST OFFICE 1,274,980.32CR DEPOSIT TOTAL: 0.00 MISCELLANEOUS TOTAL: 0.00 MISCELLANEOUS TOTAL: 0.00 SERVICE CHARGE TOTAL: 0.00 SERVICE CHARGE TOTAL: 0.00 MISCELLANEOUS TO	1000	12/27/2022	CHECK			ial	•			• •	
1000 12/27/2022 CHECK 113809 VOID CHECK 0.00 CUTSTND A 0/00/0000 12/27/2022 CHECK 113809 VOID CHECK 0.00 CUTSTND A 0/00/0000 12/27/2022 CHECK 113810 Legal Shield 425.55CR OUTSTND A 0/00/0000 12/27/2022 CHECK 113811 UNITED STATES POST OFFICE 1,103.65CR OUTSTND A 0/00/0000 TOTALS FOR ACCOUNT 1000 CHECK TOTAL: 1,274,980.32CR DEPOSIT TOTAL: 0.00 MISCELLANEOUS TOTAL: 0.00 MISCELLANEOU	1000	12/27/2022	CHECK	113807			•				
1000 12/27/2022 CHECK 113819 VOID CHECK 1000 12/27/2022 CHECK 113811 Legal Shield 425.55CR OUTSTND A 0/00/0000 12/30/2022 CHECK 113811 UNITED STATES POST OFFICE 1,103.65CR OUTSTND A 0/00/0000 TOTALS FOR ACCOUNT 1000 CHECK TOTAL: 1,274,980.32CR DEPOSIT TOTAL: 0.00 MISCELLANEOUS TOTAL: 0.00 SERVICE CHARGE TOTAL: 0.00 EFT TOTAL: 0.00 BANK-DRAFT TOTAL: 0.00 DEPOSIT TOTAL: 0.00 MISCELLANEOUS TOTAL: 0.00 MISCEL	1000	12/27/2022	CHECK	113808							
1000 12/27/2022 CHECK 113810 Legal Shield UNITED STATES POST OFFICE 1,103.65CR OUTSTND A 0/00/0000 TOTALS FOR ACCOUNT 1000 CHECK TOTAL: 1,274,980.32CR DEPOSIT TOTAL: 0.00 MISCELLANEOUS TOTAL: 0.00 SERVICE CHARGE TOTAL: 0.00 EFT TOTAL: 0.00 TOTALS FOR Consolidated Cash CHECK TOTAL: 1,274,980.32CR DEPOSIT TOTAL: 0.00 TOTALS FOR Consolidated Cash CHECK TOTAL: 1,274,980.32CR DEPOSIT TOTAL: 0.00 MISCELLANEOUS TOTAL: 0.00 MISCELLANEO	1000	12/27/2022	CHECK	113809						•	
TOTALS FOR ACCOUNT 1000 CHECK TOTAL: 1,274,980.32CR DEPOSIT TOTAL: 0.00 INTEREST TOTAL: 0.00 MISCELLANEOUS TOTAL: 0.00 SERVICE CHARGE TOTAL: 0.00 BANK-DRAFT TOTAL: 0.00 TOTALS FOR Consolidated Cash CHECK TOTAL: 1,274,980.32CR DEPOSIT TOTAL: 0.00 TOTALS FOR Consolidated Cash CHECK TOTAL: 1,274,980.32CR DEPOSIT TOTAL: 0.00 INTEREST TOTAL: 0.00 MISCELLANEOUS TOTAL: 0.00 MISCELLANEOUS TOTAL: 0.00 MISCELLANEOUS TOTAL: 0.00 SERVICE CHARGE TOTAL: 0.00 SERVICE CHARGE TOTAL: 0.00 SERVICE CHARGE TOTAL: 0.00	1000	12/27/2022	CHECK	113810							
DEPOSIT TOTAL: 0.00 INTEREST TOTAL: 0.00 MISCELLANEOUS TOTAL: 0.00 SERVICE CHARGE TOTAL: 0.00 EFT TOTAL: 0.00 BANK-DRAFT TOTAL: 0.00 CHECK TOTAL: 0.00 TOTALS FOR Consolidated Cash CHECK TOTAL: 0.00 INTEREST TOTAL: 0.00 INTEREST TOTAL: 0.00 MISCELLANEOUS TOTAL: 0.00 SERVICE CHARGE TOTAL: 0.00 SERVICE CHARGE TOTAL: 0.00 SERVICE CHARGE TOTAL: 0.00 SERVICE CHARGE TOTAL: 0.00	1000	12/30/2022	CHECK	113811	UNITED STATES P	OST OFFICE	1,103.65CR	OUTSIN) A	070070000	
DEPOSIT TOTAL: 0.00 INTEREST TOTAL: 0.00 MISCELLANEOUS TOTAL: 0.00 SERVICE CHARGE TOTAL: 0.00 EFT TOTAL: 0.00 BANK-DRAFT TOTAL: 0.00 TOTALS FOR Consolidated Cash CHECK TOTAL: 1,274,980.32CR DEPOSIT TOTAL: 0.00 INTEREST TOTAL: 0.00 MISCELLANEOUS TOTAL: 0.00 SERVICE CHARGE TOTAL: 0.00 SERVICE CHARGE TOTAL: 0.00 SERVICE CHARGE TOTAL: 0.00 EFT TOTAL: 0.00	TOTALS FOR AC	COUNT 1000			CHECK	TOTAL:					
MISCELLANEOUS TOTAL: 0.00 SERVICE CHARGE TOTAL: 0.00 EFT TOTAL: 0.00 BANK-DRAFT TOTAL: 0.00 CHECK TOTAL: 1,274,980.32CR DEPOSIT TOTAL: 0.00 INTEREST TOTAL: 0.00 MISCELLANEOUS TOTAL: 0.00 SERVICE CHARGE TOTAL: 0.00 SERVICE CHARGE TOTAL: 0.00 EFT TOTAL: 0.00	1011100 1011 1-1				DEPOSIT	TOTAL:					
SERVICE CHARGE TOTAL:					INTEREST	TOTAL:					
TOTALS FOR Consolidated Cash CHECK CHECK DEPOSIT TOTAL: 1,274,980.32CR DEPOSIT TOTAL: 0.00 INTEREST TOTAL: 0.00 MISCELLANEOUS SERVICE CHARGE TOTAL: 0.00 SERVICE CHARGE TOTAL: 0.00 CHECK TOTAL: 0.00					MISCELLANEOUS	TOTAL:					
BANK-DRAFT TOTAL: 0.00 TOTALS FOR Consolidated Cash CHECK TOTAL: 1,274,980.32CR DEPOSIT TOTAL: 0.00 INTEREST TOTAL: 0.00 MISCELLANEOUS TOTAL: 0.00 SERVICE CHARGE TOTAL: 0.00 EFT TOTAL: 0.00					SERVICE CHARGE	TOTAL:					
TOTALS FOR Consolidated Cash CHECK TOTAL: 1,274,980.32CR DEPOSIT TOTAL: 0.00 INTEREST TOTAL: 0.00 MISCELLANEOUS TOTAL: 0.00 SERVICE CHARGE TOTAL: 0.00 EFT TOTAL: 0.00					EFT	TOTAL:					
DEPOSIT TOTAL: 0.00 INTEREST TOTAL: 0.00 MISCELLANEOUS TOTAL: 0.00 SERVICE CHARGE TOTAL: 0.00 EFT TOTAL: 0.00					BANK-DRAFT	TOTAL:	0.00				
DEPOSIT TOTAL: 0.00 INTEREST TOTAL: 0.00 MISCELLANEOUS TOTAL: 0.00 SERVICE CHARGE TOTAL: 0.00 EFT TOTAL: 0.00	momenta FOR Co	ncolidated Cach	•		CHECK	TOTAL:	1,274,980.32CR				
INTEREST TOTAL: 0.00 MISCELLANEOUS TOTAL: 0.00 SERVICE CHARGE TOTAL: 0.00 EFT TOTAL: 0.00	TOTALS FOR CO	HPOTINGTER COSH				TOTAL:	0.00				
MISCELLANEOUS TOTAL: 0.00 SERVICE CHARGE TOTAL: 0.00 EFT TOTAL: 0.00						TOTAL:	0.00				
SERVICE CHARGE TOTAL: 0.00 EFT TOTAL: 0.00							0.00				
EFT TOTAL: 0.00						TOTAL:	0.00				
0.00							0.00				
					BANK-DRAFT	TOTAL:	0.00				

ACCOUNT: 1000

ACCOUNT

COMPANY: 61 - Consolidated Cash

Cash in Bank

--DATE-- --TYPE-- NUMBER ------DESCRIPTION------ ----AMOUNT---

CHECK RECONCILIATION REGISTER

PAGE: CHECK DATE: 12/01/2022 THRU 12/3 0/00/0000 THRU 99/9 Item-2. CLEAR DATE: STATEMENT: 0/00/0000 THRU 99/99 0/00/0000 THRU 99/99/9999 VOIDED DATE: 5,000.00 THRU 999,999,999.99

STATUS FOLIO CLEAR DATE

000000 THRU

TYPE: Check STATUS: All AMOUNT: FOLIO: All

	Account	DATE			223					
CI.D.	272							••		
CHEC	.K: 1000	12/05/2022	CHECK	113575	C4 CONSTRUCTION	GROUP. LLC	15,150.00CR	OUTSTND	A	0/00/0000 Ems Roof Deposit
***	1000	12/05/2022		113575	TML GROUP BENEFITS RISK P		83,645.75CR	OUTSTND	A	0/00/0000
***	1000	12/07/2022		113587	QUIDDITY ENGINE		24,304.03CR	OUTSTND	Α	0/00/0000
***	1000	12/07/2022		113594	AQUA-TECH LABOR		6,525,50CR	OUTSTND	A	0/00/0000
***	1000	12/07/2022		113611	CORE & MAIN LP	•	6,087.50CR	OUTSTND	A	0/00/0000
***	1000	12/07/2022		113613	CAMPBELL/HARRIS	SECURITY EQUIP	19,074.00CR	OUTSTND	Α	0/00/0000 Contraband Inspects
***	1000	12/07/2022		113625	FERGUSON ENTERP	RISES, INC	8,500.02CR	OUTSTND	Α	0/00/0000
***	1000	12/07/2022		113630	GOLD STAR PETRO	LEUM, INC.	16,003.72CR	OUTSTND	A	0/00/0000
	1000	12/07/2022		113631	GT DISTRIBUTORS	- AUSTIN	12,987.00CR	OUTSTND	Α	0/00/0000(27) Glock 9mm
***	1000	12/07/2022	CHECK	113645	LINDA ROBERTS,	LLC	5,905.00CR	OUTSTND	Α	0/00/0000@ ′^
***	1000	12/07/2022		113651	MOTOROLA SOLUTI	ONS INC.	11,294.46CR	OUTSTND	Α	0/00/0000
***	1000	12/07/2022	CHECK	113682	TEXAS COMMISSIO	N ON	7,945.40CR	OUTSTND	Α	0/00/0000
***	1000	12/28/2022		113709	PROSPERITY BANK		58,450.25CR	OUTSTND	Α	0/00/0000 1. 3. 1.
***	1000	12/19/2022	CHECK	113712	ABA MORIAH		7,531.00CR	OUTSTND	A	0/00/000 (B)
***	1000	12/19/2022		113718	BARBEE SERVICES	, INC.	5,921.51CR	OUTSTND	Α	0/00/00005guareLights
	1000	12/19/2022	CHECK	113719	BOUND TREE MEDI	CAL, LLC	5,667.23CR	OUTSTND	Α	0/00/0000
***	1000	12/19/2022		113721	C.F. MCDONALD E	LECTRIC	390,600.00CR	OUTSTND	Α	0/00/0000Generators
***	1000	12/19/2022		113735	FLORES TIRE SER	VICE, INC.	7,564.00CR	OUTSTND	A	0/00/0000 Times for Gradall
***	1000	12/19/2022	CHECK	113738	GFL ENVIRONMENT	'AL (WCA)	115,191.45CR	OUTSTND	A	0/00/0000
***	1000	12/19/2022		113742	HDR ENGINEERING	, INC.	7,900.00CR	OUTSTND	A	0/00/0000_
***	1000	12/19/2022		113744	HTI CONSTRUCTIO	N	92,350.80CR	OUTSTND	A	0/00/0000@
***	1000	12/19/2022		113758	PROSPERITY BANK	VOIDED	58,450.25CR	AOIDED	Α	12/19/2022
	1000	12/19/2022	CHECK	113759	PRUDENTIA, INC.		8,133.48CR	OUTSTND	Α	0/00/0000
***	1000	12/19/2022	CHECK	113765	RELIANT ENERGY		29,330.14CR	OUTSTND	Α	0/00/0000
***	1000	12/19/2022	CHECK	113792	TITAN AVIATION	FUELS	28,179.43CR	OUTSTND	Α	0/00/0000
***	1000	12/19/2022	CHECK	113794	TX BBG CONSULTI	NG, INC.	42,570.88CR	OUTSTND	Α	0/00/0000
***	1000	12/27/2022	CHECK	113803	TML GROUP BENEF	TTS RISK P	84,466.34CR	OUTSTND	Α	0/00/0000
т	OTALS FOR ACC	OUNT 1000			CHECK	TOTAL:	1,159,729.14CR			
					DEPOSIT	TOTAL:	0.00			
					INTEREST	TOTAL:	0.00			
					MISCELLANEOUS	TOTAL:	0.00			
					SERVICE CHARGE	TOTAL:	0.00			
					EFT	TOTAL:	0.00			
					BANK-DRAFT	TOTAL:	0.00			
T	OTALS FOR Con	solidated Cash			CHECK	TOTAL:	1,159,729.14CR			
					DEPOSIT	TOTAL:	0.00			
					INTEREST	TOTAL:	0.00			
					MISCELLANEOUS	TOTAL:	0.00			

SERVICE CHARGE TOTAL:

TOTAL:

TOTAL:

EFT

BANK-DRAFT

A Invointory Audit for Property Room (Police Department)

Buttlity Billing BILL Printer

C Armstrong ST Improvements

- Page 37 -

CHECK NUMBER:

0.00

0.00 0.00

CITY OF WHARTON PROSPERITY BANK BALANCES

Account	12/31/22
General	\$2,123,234.05
PEG	\$16,869.10
Hotel/Motel	\$3,400.62
Municipal Technology	\$10,588.36
Seizure	\$20,078.74
Fire Special Revenue	\$395.78
Municipal Building	\$10,091.64
Debt	\$337,160.42
CDBG	\$200.10
Tax Notes 2017	\$324,613.45
2011 Tax & Rev Bond	\$183,182.21
2013 Bond	\$8,169.74
Capital Improvement	\$323,434.59
QECB	\$813,577.87
2015 Bond	\$142,617.37
USDA Water Well Plant	\$154,464.16
2019 Tax Anticipation Notes	\$51,545.82
2019 Bond	\$568,281.02
Tax Notes Series 2020	\$1,074,379.98
FM 1301 Project	\$233,095.22
Utility Relocation SIB	\$4,248,586.67
Water/Sewer	\$1,506,559.29
Solid Waste	\$95,252.55
EMS	\$169,462.18
Civic Center	\$1,869.68
Airport	\$45,918.75
Consolidated Cash	\$336,625.79
Payroll	\$8,424.37
Credit Card Clearing	\$9,501.21
Railroad Depot	<u>\$874.47</u>
- -	\$12,822,455.20

Monthly average yield for December 2022 was .25%

OTHER INVESTMENTS

DEBT FUND

Texasgulf Credit Union

\$2,841.63

TEXPOOL INVESTMENTS SUMMARY OF ACCOUNTS FOR THE MONTH ENDING DECEMBER 2022

ACCOUNT	BEGINNING BALANCE 12/01/22	INVESTMENTS	RETIREMENTS	INTEREST EARNED	ENDING BALANCE 12/31/22
General Fund	610,744.50	0.00	0.00	2,064.37	612,808.87
Hotel/Motel Fund	103.27	0.00	0.00	0.31	103.58
Municipal Court Technology	276.10	0.00	0.00	0.93	277.03
Seizure Fund	3,727.19	0.00	0.00	12.57	3,739.76
Municipal Court Building Security	54,485.41	0.00	0.00	184.18	54,669.59
Debt Service	2,833.58	0.00	0.00	9.49	2,843.07
2011 Tax & Revenue	4,949.15	0.00	0.00	16.74	4,965.89
2019 Tax Anticipation Notes	601.06	0.00	0.00	2.03	603.09
2019 Bond Fund	812,799.63	0.00	0.00	2,747.36	815,546.99
Utility Relocation SIB	1,011,139.63	0.00	0.00	3,417.79	1,014,557.42
Water & Sewer Fund	1,013,029.67	0.00	0.00	3,424.22	1,016,453.89
Solid Water Fund	492.74	0.00	0.00	1.71	494.45
EMS Fund	1,015,132.54	0.00	0.00	3,431.37	1,018,563.91
Civic Center Fund	474.46	0.00	0.00	1.55	476.01
Airport Fund	14,612.05	0.00	0.00	49.42	14,661.47
TOTAL TEXPOOL INVESTMENTS	\$4,545,400.98	\$0.00	\$0.00	\$15,364.04	\$4,560,765.02

The monthly average yield for December was 3.98%

The City of Wharton's investments are in compliance with the investment strategy as expressed in the investment policy and with the relevant provisions of Chapter 2256 of the Texas Government Code and with Generally Accepted Accounting Principles.

Joseph R. Pace., City Manager

Joan Andel, Finance Director

CITY OF WHARTON

SELECTED FINANCIAL INFORMATION

January 2023

AD VOLAREM TAXES - CURRENT TAXES	Actual YTD FY 2021-2022	Actual YTD FY 2022-2023	% Change
Assessed Value	598,254,016	664,840,640	11.13%
Exemptions	(11,884,280)	(12,646,607)	6.41%
Net Taxable Value Before Freeze	586,369,736	652,194,033	11.23%
Less: Total Freeze Taxable	(87,310,619)	(98,508,729)	N/A
Freeze Adjusted Taxable	499,059,117	553,685,304	10.95%
Tax Rate per \$100 Value	0.41917	0.41761	-0.37%
Tax Levy Before Freeze Ceiling	2,091,906	2,312,245	10.53%
Plus: Freeze Ceiling	272,141	289,292	N/A
Tax Levy	2,364,047	2,601,537	10.05%
Estimated Delinquency	(70,921)	(78,046)	10.05%
Estimated Tax Revenue	2,293,126	2,523,491	10.05%
Actual Collections to Date-Current	653,156	711,150	8.88%
Variance Over (Under) from Estimated Collections	(1,639,970)	(1,812,341)	

A TAT A	T 7	CTC	OF	Y A T	T.C	TAX
IAINA			CJH ?	AI		IAA

	ANADIGIO GI GIALLO IIII										
	FY 20	FY 2021-2022 Actual			2022-2023 A	etual	FY 2023	Comparisons			
							Net	2020-21_to	2021-22	2022-23 to	Budget
	City	WEDCO	Total	City	WEDCO	Total	Budget	\$ Dif	% Dif	\$ Dif	% Dif
October	129,433	64,717	194,150	151,031	75,516	226,547	114,966	21,598	16.69%	36,065	31.37%
November	145,513	72,757	218,270	155,562	77,781	233,344	130,885	10,049	6.91%	24,677	18.85%
December	189,606	94,803	284,409	0	0	-	174,537	1			
January	124,993	62,497	187,490	0	0		110,571	ļ			
February	124,026	62,013	186,039	0	0		109,613	1			
March	162,437	81,219	243,656	0	0		147,640	1			
April	144,558	72,279	216,837	0	0		129,940	l l			
May	151,204	75,602	226,806	0	0		136,519	[
June	168,733	84,367	253,100	0	0		153,873				
July	159,433	79,717	239,150	0	0		144,666	ŀ			
August	149,620	74,810	224,430	0	0		134,951				
September	184,240	92,120	276,360	0	0		169,225				
Total	1,833,798	916,899	2,750,697	306,594	153,297	459,891	1,657,389	31,648	11.51%	60,742	24.71%





Monthly Newsletter: January 2023

ANNOUNCEMENTS

We welcome the following entities who joined TexPool in December 2022:

TexPool

Cumberland Academy Southeast Regional MD Defined Area No. 1

TexPool Prime

Cumberland Academy City of Fair Oaks Ranch

Upcoming Events

January 28, 2023 - February 1, 2023 Texas Association of School Administrators (TASA) Midwinter conference 2023 Austin, TX

February 2, 2023 - February 4, 2023 **SAFE-D 2023 Annual Conference** Round Rock, TX

February 13, 2023 - February 17, 2023 Texas Association of School Business Officials (TASBO) Annual Conference San Antonio, TX

February 26, 2023 - March 1, 2023 Government Treasurers' Organization of Texas (GTOT) Winter Seminar San Antonio, TX

TexPool Advisory Board Members

Patrick Krishock
Belinda Weaver
Deborah
Laudermilk
Valarie Van Vlack

David Landeros
Sharon Matthews
David Garcia
Dina Edgar

Overseen by the State of Texas Comptroller of Public Accounts Glenn Hegar Operated under the supervision of the Texas Treasury Safekeeping Trust Company

Economic and Market Commentary:

Sweet spot

January 1, 2023

In December, the Federal Reserve loosened the reins of its galloping monetary policy but did not signal an imminent return trip. Based on still-accelerating inflation in September and October, the Federal Open Market Committee (FOMC) pressed forward with its fourth 75 basis-point hike of the fed funds range at its early November meeting. But as inflation data softened in November, the committee opted to raise rates by 50 basis points at its mid-December meeting, setting the new range at 4.25-4.50%. The markets responded enthusiastically to both the new inflation figures, predicting the aggressive campaign was drawing to an end. Chair Jerome Powell pushed back at this notion in his post-meeting press conference, emphasizing the central bank is determined not just to restore price stability but also prevent a rebound similar to what happened in the 1970s, when many now think policymakers stopped their anti-inflation campaign too soon.

The Summary of Economic Projections released in December indicated other Fed officials agreed with the tightening policy. No less than 17 of 19 FOMC participants expected the target rate to be in a range of at least 5-5.25% at the end of 2023—and most thought a sharp economic slowdown, if not an outright recession, will be needed to pull inflation down to

(continued page 6)

Performance as of December 31,	2022	
1 CHOI mance as of Becomes 5	TexPool	TexPool Prime
Current Invested Balance	\$27,858,879,006	\$9,928,590,231
Weighted Average Maturity**	15 Days	17 Days
Weighted Average Life**	77 Days	56 Days
Net Asset Value	0.99972	0.99988
Total Number of Participants	2,749	472
Management Fee on Invested Balance	0.0450%	0.0550%
Interest Distributed	\$87,542,966.02	\$34,172,551.00
Management Fee Collected	\$767,162.86	\$368,718.85
Standard & Poor's Current Rating	AAAm	AAAm
Month Averages		
Average Invested Balance	\$25,905,379,983	\$9,391,856,477
Average Monthly Rate*	3.98%	4.28%
Average Weighted Average Maturity**	17	15
Average Weighted Average Life**	83	60

^{*}This average monthly rate for TexPool Prime for each date may reflect a waiver of some portion or all of each of the management fees.

Managed and

Serviced by

Past performance is no guarantee of future results.

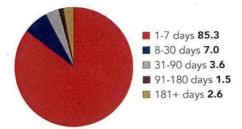
Federa Herme

^{**}See page 2 for definitions.



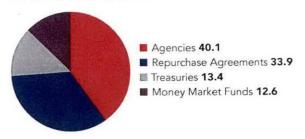
Portfolio by Maturity (%)

As of December 31, 2022



Portfolio by Type of Investment (%)

As of December 31, 2022



	Book Value	Market Value
Uninvested Balance	\$1,036.73	\$1,036.73
Receivable for Investments Sold	0.00	0.00
Accrual of Interest Income	69,879,816.93	69,879,816.93
Interest and Management Fees Payable	-87,542,996.68	-87,542,996.68
Payable for Investments Purchased	-640,000,000.00	-640,000,000.00
Accrued Expenses & Taxes	-50,640.24	-50,640.24
Repurchase Agreements	9,670,213,000.00	9,670,213,000.00
Mutual Fund Investments	3,609,074,000.00	3,609,085,200.00
Government Securities	11,431,103,560.39	11,424,520,129.78
US Treasury Bills	2,117,305,021.30	2,116,404,005.57
US Treasury Notes	1,688,896,207.15	1,688,696,445.24
Total	27,858,879,005.58	27,851,205,997.33

Market value of collateral supporting the Repurchase Agreements is at least 102% of the Book Value. The portfolio is managed by Federated Investment Counseling and the assets are safe kept in a separate custodial account at State Street Bank in the name of TexPool. The only source of payment to the Participants is the assets of TexPool. There is no secondary source of payment for the pool such as insurance or State guarantee. Should you require a copy of the portfolio, please contact TexPool Participant Services.

Participant Summary					
	Number of Participants	Balance			
School District	603	\$8,330,391,475.63			
Higher Education	60	\$1,404,269,600.79			
County	196	\$3,655,090,681.66			
Healthcare	92	\$1,410,001,197.85			
Utility District	906	\$4,103,724,891.76			
City	487	\$7,582,757,017.97			
Emergency Districts	99	\$334,557,857.15			
Economic Development Districts	85	\$169,921,033.30			
Other	221	\$868,124,506.54			

**Definition of Weighted Average Maturity and Weighted Average Life

WAM is the mean average of the periods of time remaining until the securities held in TexPool (a) are scheduled to be repaid, (b) would be repaid upon a demand by TexPool, or (c) are scheduled to have their interest rate readjusted to reflect current market rates. Securities with adjustable rates payable upon demand are treated as maturing on the earlier of the two dates set forth in (b) and (c) if their scheduled maturity is 397 days or less; and the later of the two dates set forth in (b) and (c) if their scheduled maturity is more than 397 days. The mean is weighted based on the percentage of the amortized cost of the portfolio invested in each period.

WAL is calculated in the same manner as WAM, but is based solely on the periods of time remaining until the securities held in TexPool (a) are scheduled to be repaid or (b) would be repaid upon a demand by TexPool, without reference to when interest rates of securities within TexPool are scheduled to be readjusted.



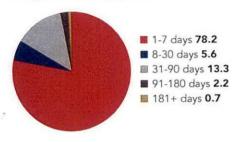
Daily Summary							
Date,	Money Mkt: Fund, Equiv: (SEC Std!))	Djvidendl Fàctor	Texikoollinvested Balance	Ņay	W <u>AM</u> I Ōaysı	WAL Days)	
12/1	3.7622%	0.000103073	\$24,841,559,693.68	0.99952	20	89	
12/2	3.7635%	0.000103110	\$24,834,108,284.13	0.99955	21	90	
12/3	3.7635%	0.000103110	\$24,834,108,284.13	0.99955	21	90	
12/4	3.7635%	0.000103110	\$24,834,108,284.13	0.99955	21	90	
12/5	3.7702%	0.000103292	\$24,864,789,190.87	0.99954	19	87	
12/6	3.7688%	0.000103254	\$24,864,557,320.52	0.99954	19	88	
12/7	3.7631%	0.000103098	\$24,958,141,078.21	0.99957	19	87	
12/8	3.7634%	0.000103107	\$24,977,998,672.82	0.99958	18	86	
12/9	3.7637%	0.000103115	\$25,149,447,525.62	0.99960	19	86	
12/10	3.7637%	0:000103115	\$25,149,447,525.62	0.99960	. 19	86	
12/11	3.7637%	0.000103115	\$25,149,447,525.62	0.99960 .	19	86	
12/12	3.7648%	0.000103145	\$25,220,228,050.25	0.99958	17	83	
12/13	3.7647%	0.000103142	\$25,205,911,936.85	0.99960	17	82	
12/14	3.7646%	0.000103141	\$25,113,521,588.97	0.99959	17	82	
12/15	3.9601%	0.000108495	\$25,136,176,308.71	0.99960	17	83	
12/16	4.1651%	0.000114111	\$25,313,382,936.21	0.99965	18	83	
12/17	4.1651%	0.000114111	\$25,313,382,936.21	0.99965	18	83	
12/18	· 4.1651%	0.000114111	\$25,313,382,936.21	0.99965	18	83	
12/19	4.1692%	0.000114225	\$25,398,593,249.84	0.99963	16	80	
12/20	4.1499%	0.000113697	\$26,561,221,939.50	0.99965	15	77	
12/21	4.1540%	0.000113807	\$26,655,398,098.53	0.99968	15	77	
12/22	4.1567%	0.000113882	\$27,082,759,739.20	0.99968	15	79	
12/23	4.1729%	0.000114327	\$27,389,361,816.11	0.99972	16	79	
12/24	4.1729%	0.000114327	\$27,389,361,816.11	0.99972	16	79	
12/25	4.1729%	0.000114327	\$27,389,361,816.11	0.99972	16	79	
12/26	4.1729%	0.000114327	\$27,389,361,816.11	0.99972	16	79	
12/27	4.1812%	0.000114554	\$26,719,343,313.40	0.99969	14	80	
12/28	4.1814%	0.000114560	\$26,924,057,725.07	0.99968	14	79	
12/29	4.1801%	0.000114524	\$27,376,500,039.82	0.99968	14	77	
12/30	4.1765%	0.000114424	\$27,858,879,005.58	0.99972	15	77	
12/31	4.1765%	0.000114424	\$27,858,879,005.58	0.99972	15	77	
Average:	3.9799%	0.000109037	\$25,905,379,982.57	0.99963	17	83	





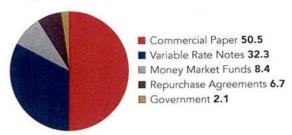
TEXPOOL Prime

Portfolio by Maturity (%) As of December 31, 2022



Portfolio by Type of Investment (%)

As of December 31, 2022



Portfolio Asset Summary as of December 31, 2022					
	Book Value	Market Value			
Uninvested Balance	-\$1,441.93	-\$1,441.93			
Receivable for Investments Sold	0.00	0.00			
Accrual of Interest Income	17,559,282.32	17,559,282.32			
Interest and Management Fees Payable	-34,172,550.23	-34,172,550.23			
Payable for Investments Purchased	0.00	0.00			
Accrued Expenses & Taxes	-25,401.16	-25,401.16			
Repurchase Agreements	672,426,000.00	672,426,000.00			
Commercial Paper	5,033,039,629.84	5,031,411,089.53			
Mutual Fund Investments	830,153,483.22	829,777,066.44			
Government Securities	217,503,072.47	217,582,836.33			
Variable Rate Notes	3,192,108,156.25	3,192,784,856.40			
Total	9,928,590,230.78	9,927,341,737.70			

Market value of collateral supporting the Repurchase Agreements is at least 102% of the Book Value. The portfolio is managed by Federated Investment Counseling and the assets are safe kept in a separate custodial account at State Street Bank in the name of TexPool Prime. The assets of TexPool Prime are the only source of payments to the Participants. There is no secondary source of payment for the pool such as insurance or State guarantee. Should you require a copy of the portfolio, please contact TexPool Participant Services

Participant Summary					
	Number of Participants	Balance			
School District	135	\$2,901,782,499.39			
Higher Education	19	\$617,127,265.16			
County	50	\$949,292,106.88			
Healthcare	20	\$413,903,864.66			
Utility District	50	\$428,462,625.71			
City	92	\$2,145,150,025.99			
Emergency Districts	21	\$51,305,792.80			
Economic Development Districts	17	\$29,096,313.47			
Other	68	\$2,392,344,498.82			



TEXPOOL Prime

Daily Summary						
Date	Money Mkt. Fund Equiv. (SEC Std.)	Dividend Factor	TexPool Prime Invested Balance	NAV	WAM Days	WAL Days
12/1	4.0197%	0.000110128	\$9,427,946,288.38	0.99968	11	56
12/2	4.0196%	0.000110125	\$9,433,981,910.90	0.99960	12	57
12/3	4.0196%	0.000110125	\$9,433,981,910.90	0.99960	12	57
12/4	4.0196%	0.000110125	\$9,433,981,910.90	0.99960	12	57
12/5	4.0125%	0.000109931	\$9,443,355,469.78	0.99972	10	56
12/6	4.0180%	0.000110081	\$9,434,549,148.29	0.99975	10	56
12/7	4.0127%	0.000109938	\$9,451,149,306.79	0.99977	10	55
12/8	4.0151%	0.000110004	\$9,437,193,378.97	0.99979	10	55
12/9	4.0081%	0.000109812	\$9,454,872,711.65	0.99970	11	55
12/10	4.0081%	0.000109812	\$9,454,872,711.65	0.99970	11	55
12/11	4.0081%	0.000109812	\$9,454,872,711.65	0.99970	11	55
12/12	4.0476%	0.000110892	\$9,426,651,166.83	0.99981	9	55
12/13	4.0865%	0.000111958	\$9,287,226,131.49	0.99981	10	57
12/14	4.1307%	0.000113170	\$9,226,242,954.47	0.99984	14	63
12/15	4.2240%	0.000115726	\$9,272,611,070.75	0.99984	17	66
12/16	4.4433%	0.000121733	\$9,188,846,344.03	0.99974	19	67
12/17	4.4433%	0.000121733	\$9,188,846,344.03	0.99974	19	67
12/18	4.4433%	0.000121733	\$9,188,846,344.03	0.99974	19	67
12/19	4.5468%	0.000124569	\$9,142,725,650.28	0.99988	17	66
12/20	4.5350%	0.000124246	\$9,159,280,005.61	0.99990	17	65
12/21	4.5271%	0.000124031	\$9,194,233,245.26	0.99991	17	64
12/22	4.5253%	0.000123982	\$9,287,916,720.63	0.99992	17	63
12/23	4.5324%	0.000124176	\$9,341,264,071.94	0.99976	18	63
12/24	4.5324%	0.000124176	\$9,341,264,071.94	0.99976	18	63
12/25	4.5324%	0.000124176	\$9,341,264,071.94	0.99976	18	63
12/26	4.5324%	0.000124176	\$9,341,264,071.94	0.99976	18	63
12/27	4.5290%	0.000124081	\$9,375,441,347.90	0.99993	16	59
12/28	4.5334%	0.000124202	\$9,455,016,939.51	0.99993	16	59
12/29	4.5177%	0.000123772	\$9,670,672,324.94	0.99993	16	57
12/30	4.5015%	0.000123330	\$9,928,590,230.78	0.99988	17	56
12/31	4.5015%	0.000123330	\$9,928,590,230.78	0.99988	17	56
Average:	4.2847%	0.000117390	\$9,391,856,477.39	0.99978	14	60



EXPOOL

PRSRT STD U.S. POSTAGE PAID AUSTIN, TX PERMIT NO. 1264

Participant Services 1001 Texas Ave. Suite 1150 Houston, TX 77002

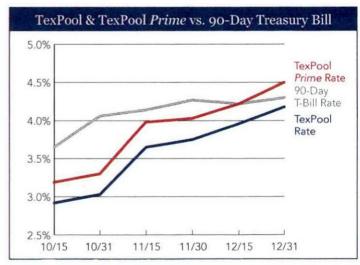
their preferred 2% level. They predicted that the robust labor market will finally roll over in 2023, with unemployment rate reaching 4.6%.

2023 Outlook

Cash should still reign The liquidity industry's gain from stock and bond investor pain should continue in 2023. In particular, with yields rising with each Fed hike. The Fed's quantitative tightening should finally have a meaningful effect on the front end of the curve as the amount of Treasuries moving from its balance sheet to the marketplace becomes big enough to provide relief

Inflation and the Fed Neither the elephant nor the 800-pound gorilla, respectively, will exit the room in 2023. Market enthusiasm over inflation's recent softening and expectations for a policy pivot suggest investors do not respect the Fed's resolve. They would be wise not to focus on the reduced magnitude of upcoming hikes (we expect 50 and 25 basis-point increases, respectively, in the next two meetings) but on the length of a pause that likely will follow. This is where the Fed will have wiggle room to bully the economy as it sees fit. The longer it maintains an elevated terminal rate—possibly a touch over 5%—the more pressure it will put on the economy. While we think inflation has peaked, we are pesitioning for a hawkish Fed in 2023.

At the end of December, yields on 1-, 3-, 6- and 12-month U.S. Treasuries were 4%, 4.42%, 4.70% and 4.70%, respectively; the 1-, 3-, 6- and 12-month Bloomberg Short-Term Bank Yield Index rates



90-Day Treasury Bill is a short-term debt instrument backed by the national government. These are used to collect immediate cash to meet outstanding obligations.

Any private investor can invest in a Treasury bill. The 90-Day Treasury Bill is a weighted average rate of the weekly auctions of 90-Day Treasury Bills.

Past performance is no guarantee of future results.

(BSBY) were 4.36%, 4.62%, 5.01% and 5.43%, respectively; and the 1-, 3-, 6- and 12-month London interbank offered rates were 4.39%, 4.77%, 5.14% and 5.48%, respectively.

Item-2.

Wharton County Tax Office

Run Date: 1/3/2023

1:51:11PM

Distribution Summary 2 Report

Page 6 of 23

Start Date from 12/01/2022 to 12/31/2022 and Tax Unit Numbers = {multiple}

		·
153,679,57	Delinquent Levy M&0 .	578.63
0.00	Delinquent Penalty M&O	65.98
0.00	Delinquent Interest M&O	173.65
0.00	Delinquent Other M&O	0.00
213.01	Delq Rendition Penalty M&O	8.70
0.00	Delq Rendition Fraud M&O	0.00
153,892.58	Total Delinquent M&O	826.96
505,301.18	Delinquent Levy I&S	1,675.54
0.00	Delinquent Penalty I&S	198.13
0.00	Delinquent Interest I&S	319.72
0.00	Delinquent Other I&S	0.00
0.00	Delq Rendition Penalty I&S	0.00
0.00	Delg Rendition Fraud I&S	0.00
505,301.18	Total Delinquent I&S	2,193.39
	0.00 0.00 213.01 0.00 153,892.58 505,301.18 0.00 0.00 0.00 0.00	0.00 Delinquent Penalty M&O 0.00 Delinquent Interest M&O 0.00 Delinquent Other M&O 213.01 Delq Rendition Penalty M&O 0.00 Delq Rendition Fraud M&O 153,892.58 Total Delinquent M&O 505,301.18 Delinquent Levy I&S 0.00 Delinquent Penalty I&S 0.00 Delinquent Interest I&S 0.00 Delinquent Other I&S 0.00 Delq Rendition Penalty I&S 0.00 Delq Rendition Fraud I&S 0.00 Delq Rendition Fraud I&S

Total Current	659,193.76	Total Delinquent	3,020.35
Cur Rendition Fraud	0.00	Delq Rendition Fraud	0.00
Cur Rendition Penalty	213.01	Delq Rendition Penalty	8.70
Current Other	0.00	Delinquent Other	0.0
Current Interest	0.00	Delinquent Interest	493.37
Current Penalty	0.00	Delinquent Penalty	264.1
Current Levy	658,980.75	Delinquent Levy	2,254.17

--- Grand Total M&O---

154,719:54 -----

Grand Total 1&S

507,494.57

Grand Total S1

0.00

Total Due to Jurisdiction

662,214.11

Total Due to Delq Tax Atty

580.51

Total Due to CAD

11.66

City of Wharton 120 E. Caney Street Wharton, TX 77488

CITY COUNCIL COMMUNICATION

	T	1			
Meeting	1/23/2023	Agenda	City of Wharton Municipal Election 2023:		
Date:		Item:	Ordinance: An ordinance ordering a City Officer's		
			Election to be held as a joint election with Wharton		
			County Elections Department for the purpose of		
			electing the positions of Mayor and		
			Councilmembers; Providing for the date, time and		
			place of the election, Notice of the Election, Filing		
			Applications; Drawing for Ballot Positions, Use of Accessible Voting System, Appointment of Election		
			Workers, Early Voting and Making Election Returns.		
			workers, Early voting and waking Election Returns.		
			Una ordenanza ordenando una eleccion de		
			funcionarios de la ciudad a celebrarse de forma		
			conjunta con el departamento de elecciones alcalde		
			y del condado de Wharton con el proposito de elegir		
			puestos de concejales; asignando la fecha, Horas, Y		
			presentacion de solicitudes, sorteo para lugares en		
			la balota, use de sistema de votacion accesible,		
			Nombramiento de los trabaj adores de la eleccion, votacion anticipada, Y entrega de los resultados de		
			la eleccion.		
Attached is a draft copy of the ordinance, in English and Spanish versions as required by law, ordering a City's Officer's Election to be held as a joint election with the Wharton County Elections Department. The City Council positions that are up for election are three (3) City Council positions, which are District No.'s 1, 3, & 5 At-Large. City Secretary, Paula Favors, will be available during the meeting to answer questions regarding the City's election.					
City Manag	er: Joseph R. Pace		Date: Thursday, January 19, 2023		
Approval:	Joseph K. face				
Mayor: Tim	Barker				

CITY OF WHARTON, TEXAS ORDINANCE NO. 2023-XX

AN ORDINANCE ORDERING A CITY OFFICERS ELECTION TO BE HELD AS A JOINT ELECTION WITH WHARTON COUNTY ELECTIONS DEPARTMENT FOR THE PURPOSE OF ELECTING THE POSITIONS OF COUNCILMEMBERS; PROVIDING FOR THE DATE, TIME, AND PLACE OF THE ELECTION, NOTICE OF THE ELECTION, FILING APPLICATIONS, DRAWING FOR BALLOT POSITIONS, USE OF ACCESSIBLE VOTING SYSTEM, APPOINTMENT OF ELECTION WORKERS, EARLY VOTING, AND MAKING ELECTION RETURNS.

BE IT ORDAINED by the City Council of the City of Wharton, Texas:

"Section 32 of the City Charter provides that regular elections to elect members of the city council shall be held on the first Saturday of May each year. At the regular election in each even-numbered year, the voters shall elect a mayor and three councilmen. At the regular election in each odd-numbered year, the voters shall elect three (3) councilmen. The mayor and councilmen shall serve for terms and numbered places as provided in Article II of this charter. The city council may, by ordinance or resolution, order special elections, fix the dates, give notice, and provide all means for holding such special elections."

Joint Election

Wharton County Elections Department will be conducting the duties as described in the Joint Election Agreement.

Position

An election shall be held in the City of Wharton, Texas, for the purpose of electing the following officials for the City:

Councilmember - District No. 1 Councilmember - District No. 3 Councilmember at Large - Place No. 5

Date

An election shall be held in the City of Wharton, Texas, on May 6, 2023.

Time

The polls shall open for voting at 7:00 a.m. and shall close at 7:00 p.m.

Location

The election shall be held at the Wharton Civic Center – Duncan Auditorium, 1924 N. Fulton St., Wharton, Texas; Wharton County Library – El Campo Branch 200 W. Church. El Campo, Texas 77437 and Wharton County Library – East Bernard Branch 746 Clubside Drive East Bernard, Texas 77435.

Notice of City Officers' Election

The Mayor shall cause a notice by publication of this election to be published at least once in a newspaper that is published in the City of Wharton, Texas, and that is in the jurisdiction of the City of Wharton, Texas, which publication shall be not earlier that the **30th day** nor later than the **10th day** before election day.

The Mayor shall also give notice of the election by causing a copy of the notice of election to be posted not later than the **21st day** before election day on the bulletin board located at the City Hall, 120 East Caney, Wharton, Texas, and used for posting notices of meetings of the Wharton City Council. The notice shall include the location of the polling place.

Eligibility to Vote

The election shall be held in accordance with the Election Code of the State of Texas. Only qualified resident voters of the City of Wharton, Texas, shall be eligible to vote in the election.

Candidate Names

The City Secretary shall, in accordance with the terms and provisions of the Texas Election Code, order the candidate names to be printed on the ballots for said General Election.

Filing

Candidates must file applications for a place on the ballot with the City Secretary of the City of Wharton, Texas, beginning on **January 18, 2023**, and continuing through **5:00 p.m.** on **February 17, 2023**. A declaration of write-in candidacy must be filed not later than **5:00 p.m.** on **February 21, 2023**.

Candidates for City Councilmember must designate the position filed for either Councilmember - District No. 1, Councilmember - District No. 3 or Councilmember at Large - Place No. 5.

Drawing for Ballot Positions

On **February 27, 2023**, at **10:00 a.m.**, a drawing will take place in the office of the City Secretary for the purpose of determining the order of the candidates' names as they are to appear on the ballot.

The City Secretary shall post a notice of the date, hour, and place of the drawing and this notice shall remain posted continuously for at least 72 hours immediately preceding the scheduled time of the drawing.

Ballots

Paper ballots shall be used for the purposes of provisional and mail-out for early voting and provisional for election day.

Accessible Voting System

Section 61.012 of the Texas Election Code requires that the City of Wharton must provide at least one accessible voting system in each polling place used in a Texas election on or after January 1, 2006. This system must comply with state and federal laws setting the requirements for voting systems that permit voters with physical disabilities to cast a secret ballot.

The Office of the Texas Secretary of State has certified that the ExpressVote BMD voting machines are an accessible voting system that may legally be used in Texas elections.

Sections 123.032 and 123.035 of the Texas Election Code authorize the acquisition of voting systems by local political subdivisions and further mandate certain minimum requirements for contracts relating to the acquisition of such voting systems. The City of Wharton shall lease or rent from the County of Wharton as authorized by Section 123.032.

The City of Wharton hereby adopts for use in Early Voting and Election Day Voting the ExpressVote BMD voting machines as approved by the Secretary of State to comply with HAVA requirements.

Elections Recording Management Tabulation System

The City of Wharton shall lease or rent from the County the ERM (Elections Recording Management) systems for tabulation purposes, if needed.

Election Officers

The Wharton County Elections Department (WCED) will be responsible for the appointment of the presiding judge and alternate judge. The following-named persons are appointed officers for the election:

Early Voting Presiding Judge: Lorna Kaiser Early Voting Alternate Presiding Judge: Melvin Sands

Election Day Presiding Judge: Lorna Kaiser Election Day Alternate Judge: Melvin Sands

WCED shall arrange the training. WCED is responsible for notifying the election presiding and alternate judges of the eligibility requirements of Subchapter C of Chapter 32 of the Texas Election Code, and will take the necessary steps to insure that the presiding and alternate judges appointed are eligible to serve. The presiding judge, with the assistance from WCED, will be responsible for insuring the eligibility of each appointed clerk hired to assist the judge in the conduct of the election.

Early Voting

Wharton County Elections Administrator is Cindy Richter, appointed early voting clerk and is authorized to appoint other deputies to serve as early voting clerks.

The early voting by personal appearance for the above-designated election shall take place at the Wharton County Annex D, Suite 115, E. Milam, Wharton, Texas. The place for early voting shall remain open on each day that is not a Saturday, Sunday, or an official state holiday, between the hours of 8:00 a.m. and 5:00 p.m., beginning on April 24, 2023, and continuing through April 28, 2023; Monday, May 1, 2023, and continuing through May 2, 2023, between the hours of 7:00 p.m. to 7:00 p.m.

Voters may send ballot applications and mailed ballots to the Wharton County Elections Administrator's office at P.O. Box 390, Wharton, TX 77488.

Early Voting Ballot Board

An Early Voting Ballot Board is hereby established for the purpose of early voting results. Wharton County Elections Administrator shall appoint the Presiding Judge of the Early Voting Ballot Board. Wharton County Elections Administrator shall act as Early Voting Ballot Board Clerk.

Compensation for Election Officials and Clerks

The election officials and clerks shall be compensated in the following manner:

The Election Judge for the **May 6, 2023**, General Election shall be paid \$9.25 per hour. The Election Judge shall also be paid \$25.00 for delivering the precinct records, keys to ballot box or other election equipment and unused election supplies after the election.

The Alternate Judge for the May 6, 2023, General Election shall be paid \$8.75 per hour.

The Election Clerk(s) for the **May 6, 2023**, General Election shall be paid \$8.75 per hour.

Writ of Election

Wharton County Elections Administrator shall deliver to the above-appointed presiding judge for the election not later than the **15th day** before election day.

APPROVED AS:

Returns

"Section 41 of the City Charter provides that city elections shall be canvassed within one (1) week after the election; however, pursuant to changes in the Texas Election Code, Section 67.003, the local canvass shall convene not earlier than the third day or later than the 11th day after the election day." The period for official canvass shall be from May 9 - 17, 2023. The officers holding the election shall make returns of the results thereof to the Mayor of this City, as required by the Election Code of the State of Texas.

Order

The City Council of the City of Wharton, Texas, shall order the election, in accordance with the foregoing provisions.

Severability

If any court of competent jurisdiction rules that any section, subsection, sentence, clause, phrase, or portion of this ordinance is invalid or unconstitutional, any such portion shall be deemed to be a separate, distinct, and independent provision, and any such ruling shall not affect the validity of the remaining portions hereof.

Passage and Approval

PASSED AND APPROVED by the City Council of the City of Wharton, Texas, on this 23rd day of January, 2023.

CITY OF WHARTON, TEXAS	ATTEST:	
By:		
Tim Barker	Paula Favors	
Mayor	City Secretary	

Paul Webb City Attorney



CIUDAD DE WHARTON, TEXAS ORDENANZA Nº 2023-XX

UNA ORDENANZA ORDENANDO UNA ELECCIÓN DE FUNCIONARIOS DE LA CIUDAD A CELEBRARSE DE FORMA CONJUNTA CON EL DEPARTAMENTO DE ELECCIONES DEL CONDADO DE WHARTON CON EL PROPÓSITO DE ELEGIR PUESTOS DE CONCEJALES; ASIGNANDO LA FECHA, HORAS, Y LUGAR DE LA ELECCIÓN, EL AVISO DE LA ELECCIÓN, PRESENTACION DE SOLICITUDES, SORTEO PARA LUGARES EN LA BALOTA, USO DE SISTEMA DE VOTACIÓN ACCESIBLE, NOMBRAMIENTO DE LOS TRABAJADORES DE LA ELECCION, VOTACIÓN ANTICIPADA, Y ENTREGA DE LOS RESULTADOS DE LA ELECCIÓN.

El Consejo Municipal de La Ciudad De Wharton, Texas, ORDENA:

"La Sección 32 de la Carta Constitutiva establece que se realicen elecciones ordinarias para elegir concejales el primer sábado de mayo de cada año. En la elección regular de cada año par, los votantes elegirán un alcalde y tres concejales. En la elección regular de cada año impar, los votantes elegirán tres (3) concejales. El alcalde y los concejales desempeñarán sus puestos durante el periodo de tiempo y en los lugares numerados según se establece en el Artículo II de esta carta. El consejo municipal puede, ya sea por medio de una ordenanza o de una resolución, ordenar elecciones especiales, fijar las fechas, dar aviso, y ofrecer todos los medios para realizar tales elecciones especiales"

Elección conjunta

El Departamento de elecciones del condado de Wharton realizará las obligaciones descritas en el Acuerdo de Elección Conjunta.

Puesto

Se celebrará una elección en la ciudad de Wharton, Texas, con el propósito de elegir a los siguientes oficiales de la Ciudad:

Concejal - Distrito No. 1 Concejal - Distrito No. 3 Concejal de forma irrestricta - Posición No. 5

Fecha

Se celebrará una elección en la ciudad de Wharton, Texas, el 6 de mayo de 2023.

Horas

Los lugares de votación abrirán para votar a las 7:00 a.m. y se cerrarán a las 7:00 p.m.

Lugares

La elección se celebrará en el Auditorio Duncan del Centro Cívico de Wharton, 1924 N. Fulton Street, Wharton, Texas; la Biblioteca del condado de Wharton – sucursal de El Campo 200 W. Church, El Campo, Texas 77437 y la Biblioteca del condado de Wharton – sucursal de East Bernard 746 Clubside Drive, East Bernard, Texas 77435.

Aviso de elección de oficiales municipales

El Alcalde anunciará el aviso de la elección mediante la publicación del aviso por lo menos una vez en un periódico publicado en la ciudad de Wharton, Texas, y que esté en la jurisdicción de la ciudad de Wharton, Texas, cuya publicación no sea anterior a **30 días** antes ni posterior a **10 días** antes de la fecha del día de la elección.

El Alcalde también anunciará el aviso de la elección mediante la publicación del aviso en el tablero de anuncios ubicado en la Alcaldía, 120 East Caney, Wharton, Texas, utilizado para publicar los avisos de las reuniones del Concejo Municipal de Wharton no después de **21 días** antes de la elección. El aviso contendrá la ubicación del lugar de la votación.

Elegibilidad para votar

La elección se realizará de acuerdo con el Código de Elecciones del estado de Texas. Solamente los electores capacitados de la ciudad de Wharton, Texas, serán elegibles para votar en la elección.

Nombres de los candidatos

La Secretaria Municipal de acuerdo con los términos y disposiciones del Código de Elecciones del estado de Texas ordenará que los nombres de los candidatos sean impresos en las balotas para dicha Elección General.

Período de presentación

Los candidatos deben presentar sus solicitudes para un lugar en la balota a la Secretaria Municipal de la Ciudad de Wharton, Texas, a partir del **18 de enero de 2023** y continuando hasta las **5:00 de la tarde** del **17 de febrero de 2023**. La declaración de solicitud de candidato anotado se debe presentar no más tarde de las 5:00 de la tarde del **21 de febrero de 2023**.

Los candidatos para concejales municipales deben designar el puesto al que se están postulando, ya sea para concejal- Distrito No. 1, concejal - Distrito No. 3, o concejal - Distrito No. 5 de forma irrestricta.

Sorteo para los lugares en las balotas

El 27 de febrero de 2023, a las 10:00 de la mañana se celebrará un sorteo en las oficinas de la Secretaria Municipal con el propósito de determinar el orden en que los nombres de los candidatos se imprimirán en la balota.

La Secretaria Municipal publicará el aviso de la fecha, hora y lugar del sorteo y este aviso deberá permanecer anunciado continuamente por lo menos las 72 horas inmediatamente anteriores a la hora programada para tal sorteo

Balotas

Se usarán balotas de papel con los propósitos de los votos provisionales y por correo para la votación anticipada y provisionales para el día de la elección.

Sistema de votación Accesible

La sección 61.012 del Código de Elecciones de Texas requiere que la Ciudad de Wharton deberá ofrecer al menos un sistema de votación accesible en cada lugar de votación usado en cualquier elección de Texas a partir del 1º de enero de 2006. Este sistema debe de cumplir con las leyes federales y estatales que establecen los requisitos para sistemas de votaciones para que los votantes con discapacidades físicas voten en una balota secreta.

La oficina del Secretario de Texas ha certificado que las máquinas de votación Express Vote BMD son un sistema de votación accesible que puede ser usado legalmente en las elecciones de Texas.

Las secciones 123.032 y 123.035 del Código de Elecciones de Texas autorizan a las subdivisiones políticas la adquisición de sistemas de votación y además ordenan ciertos requisitos mínimos para los contratos relacionados con la adquisición de tales sistemas de votación. La Ciudad de Wharton arrendará o alquilará del condado de Wharton según está autorizado por la sección 123.032.

La Ciudad de Wharton por medio del presente adopta para su uso en la votación anticipada y en el día de la elección las máquinas de votación Express Vote BMD según está aprobado por el Secretario del Estado para cumplir con los requisitos HAVA.

Sistema de Administración de la Tabulación de los Registros

La Ciudad de Wharton arrendará o alquilará del condado la (ERM) (Administración de Registros de Elecciones) con los propósitos de tabulación, si fuera necesario.

Oficiales de la elección

El Departamento de Elecciones del Condado de Wharton (WCED) será responsable del nombramiento del juez presidente y del juez presidente alterno. Las siguientes personas designadas son nombradas como oficiales para la elección;

Juez Presidente de la Votación Anticipada: Lorna Kaiser Juez Presidente Alterno de la Votación Anticipada: Melvin Sands

Juez Presidente el Día de la Elección: Lorna Kaiser Juez Presidente Alterno el Día de la Elección: Melvin Sands

El WCED dispondrá el entrenamiento. El WCED es responsable de notificar al juez presidente y al juez presidente alterno de los requisitos del Subcapítulo C del Capítulo 32 del Código de Elecciones de Texas, y tomará las medidas necesarias para asegurar que los jueces presidentes y los jueces presidentes alternos nombrados sean elegibles para desempeñar el cargo. El juez presidente, con la asistencia del WCED, será responsable de asegurar la elegibilidad de cada secretaria nombrada para asistir al juez presidente a realizar la elección.

Votación anticipada

La administradora de elecciones del Condado de Wharton es Cindy Richter nombrada como secretaria de la votación anticipada y queda autorizada a nombrar a otros asistentes para desempeñarse como secretarias de la votación anticipada.

La votación anticipada por comparecencia personal para la elección nombrada aquí arriba se realizará en el Anexo D del Condado de Wharton, Sala 115, E. Milam, Wharton, Texas. El lugar de votación anticipada permanecerá abierto cada día que no sea sábado, domingo, o fiesta estatal oficial, desde las 8:00 de la mañana hasta las 5:00 de la tarde, comenzando el 24 de abril de 2023 y continuando hasta abril 28 de 2023 inclusive; el lunes 28 de abril de 2023 y continuando el 2 de mayo de 2023 desde las 7:00 de la mañana a las 7:00 de la noche.

Los votantes deben enviar las solicitudes de balotas y las balotas votadas por correo a la oficina de la administradora de elecciones del Condado de Wharton: P.O. Box 390, Wharton, Texas 77488.

Junta de Balotas de la Votación Anticipada

Por medio del presente se establece una Junta de Balotas de la Votación Anticipada con el propósito de los resultados de la votación anticipada. La administradora de elecciones del Condado de Wharton nombrará al juez presidente de la Junta de Balotas de la Votación Anticipada. La administradora de elecciones del Condado de Wharton actuará como secretaria de de la Junta de Balotas de la Votación Anticipada.

Compensación para los Oficiales y los Secretarios de la Elección

Los oficiales y los secretarios de la elección serán compensados de la siguiente forma:

El juez de la elección de la elección general del 6 de mayo de 2023 será remunerado a \$9.25 por hora. El juez de la elección también será pagado \$25.00 por entregar los registros de los precintos, las llaves de la caja de las balotas u otro equipo electoral y los suministros electorales que no se hayan usado después de la elección.

El Juez alterno para la elección general del 6 de mayo de 2023 será remunerado a \$8.75 por hora.

Los secretarios de la elección para la elección general del 6 de mayo de 2023 serán remunerados a \$8.75 por hora.

Oficio de Elección

La administradora de elecciones del Condado de Wharton entregará al arriba nombrado juez presidente para la elección no más tarde de **15 días** antes del día de la elección.

Resultados

"La Sección 41 de la Carta Constitutiva dispone que las elecciones municipales serán escrutinadas durante una (1) semana después de la elección; sin embargo, de acuerdo con los cambios del Código de Elecciones de Texas, Sección 67.003, el escrutinio local se congregará no antes del tercer día ni más tarde del onceavo (11) día después del día de la elección.". El periodo para los escrutinios oficiales será desde el 9 hasta el 17 de mayo de 2023. Los oficiales

CIUDAD DE WHARTON ORDENANZA Nº 2023-XX

que realicen la elección deberán entregar los resultados de ella al alcalde de esta Ciudad, según lo requiere el Código de Elecciones de Texas.

Orden

El Consejo Municipal de la Ciudad de Wharton, Texas, ordenará la elección de acuerdo con las siguientes disposiciones.

Divisibilidad

Si algún tribunal de jurisdicción competente dicta que cualquier sección, subsección, oración, claúsula, frase, o parte de esta orden sea inválida o inconstitucional, dicha parte será considerada como disposición separada, distinta e independiente, y dicho dictamen no afectará a la validez de las partes restantes de esta.

Promulgación y Aprobación

PASADO Y APROBADO por El Consejo Municipal de la Ciudad de Wharton, Texas, este día 23 de enero de 2023.

CIUDAD DE WHARTON, TEXAS AT ESTIGUACIÓN:

Abogado Municipal

Por:	Por:
Tim Barker	Paula Favors
Alcalde	Secretaria Municipal
APROBADO:	
Paul Webb	

City of Wharton 120 E. Caney Street Wharton, TX 77488

CITY COUNCIL COMMUNICATION

Meeting Date:	1/23/2023	Agenda Item:	Request from the Beautification Commission to refurbish Railroad Depot Signs as a Boy Scout Eagle Project.
Railroad De replace with		agle Project.	rain approval from the City Council to refurbish four Mr. Austin Howell is proposing to paint the signs, the existing poles.
	Howell, with Boy Scout Troent for any questions.	oop 326, and	Beautification Commission Member, Debbie Folks,
City Manage	er: Joseph R. Pace Joseph R. Face		Date: Thursday, January 19, 2023
Mayor: Tim	Barker		



City of Wharton

120 E. Caney Street ° Wharton, TX 77488 Phone (979) 532-2491 °(979) 532-0181 FAX

Date: January 17, 2023

From: Claudia Velasquez, Building Official

To: Beautification Commission

Subject: Refurbishing Railroad Depot Signs

The Beautification Commission wishes to obtain approval from City Council to refurbish four Railroad Depot Signs as a Boy Scout Eagle Project. Mr. Austin Howell is proposing to paint the signs, replace with vinyl lettering and secure the signs on the existing poles. Attached are two sketches.

Mr. Austin Howell with Boy Scout Troop 326 and Beautification Commission Member Debbie Folks will be present for any questions.

If you have any questions, please contact me at City Hall (979) 532-4811, Ext. 232. Thank you.

Item-4.

Presentation at meeting

From:

Sun, Jan 15, 2023 04:49 PM

Subject: Presentation at meeting


To: cvelasquez@cityofwharton.com


Hello,

I would like to present my idea for approval by the council at the upcoming meeting to refurbish the Railroad Depot signs in town. There are 4 signs total. I would like to do this as a Boy Scout Eagle project.

Thank you,

Austin Howell Troop 326





City of Wharton 120 E. Caney Street Wharton, TX 77488

CITY COUNCIL COMMUNICATION

Meeting Date:	1/23/2023	Agenda Item:	Resolution: A resolution of the Wharton City Council approving the purchase of an Asphalt Paving machine for the City of Wharton Public Works Department and authorizing the Mayor of
			the City of Wharton to execute all documents related to said purchase.
This machin	ne is lightly used with very	low hours ar	PF6160 Asphalt Paving Machine from Servinor Corp. and will allow the Public Works Department to pave Capital Improvement Fund.
Servinor Co	rp.: \$30,000 -\$1,500 (Deposit)		
	\$28,500		
	er: Joseph R. Pace		Date: Thursday, January 19, 2023
Approval:	Joseph R. face		
Mayor: Tim	Barker		



City of Wharton Public Works Department

1005 E. Milam Street ° Wharton, TX 77488 Phone (979) 532-2491 ext. 801 ° Fax (979) 531-1744

MEMORANDUM

Date: January 17, 2023

To: Mr. Joseph R. Pace, City Manager

From: Anthony Arcidiacono, Public Works Director

Re: 2009 Volvo PF6160 Apshalt Paving Machine

Attached please find the quote for a 2009 Volvo PF6160 Asphalt Paving Machine from Servinor Corp. This machine is lightly used with very low hours and will allow our crews to pave streets in-house. The funds will be taken from the Capital Improvement Fund.

Servinor Corp.: \$30,000

-\$1,500 (Deposit)

\$28,500

I would like this placed on the City Council agenda for January 23, 2023.

Should you have any questions, please contact me. (979) 358-0032

Thank you.

Servinor, Corp.

2800 Glades Circle Suite 134 Weston, FL 33327-2270 US 954-756-8207 info@servinorcorpfl.com



Estimate

ADDRESS SHIP TO 1019 **ESTIMATE** Mr Antony Arcidiacono Mr Antony Arcidiacono DATE 01/05/2023

City of Wharton City of Wharton

DATE	DESCRIP [*]	TION	QTY	RATE	AMOUNT
Sales	SERVING Wire Trar 2800 Gla Weston, F BANK NA ACCOUN Account # Wire ABA	2009 Volvo PF 6160 SERVINOR CORP Wire Transfer Instructions 2800 Glades circle suite 134 Weston, FI 33327 BANK NAME: PNC BANK ACCOUNT NAME: SERVINOR CORP Account # 1238902578 Wire ABA: 043000096 Swift Code: PNCCUS33		30,000.00	30,000.00
The equipment is "SOLD AS IS and WHERE IS". No WARRANTY		SUBTOTAL			30,000.00
		TAX TOTAL			\$30,000.00

Accepted By

Accepted Date

VOLVO WHEELED PAVERS

PF6160, PF6170







WE'RE AS DEDICATED TO PAVING AS YOU ARE

The new highway-class pavers from Volvo Construction Equipment have been designed to take you to the next level of paving, with independent auger and conveyor systems, automatic conveyor tensioning, and a patented front-wheel suspension. Features like these, born of the Blaw-Knox and ABG legacy, have combined with our never-ending commitment to reliable performance to make Volvo the name to trust in road equipment.

Decades of innovations

For years, these pavers have featured innovations that were ahead of their time but quickly became paving industry standards, including:

- Fast-attach extensions
- Extendible tunnels
- Pneumatic rubber tires
- Hydrostatic drive
- Sonic feed controls
- Off-set bogie wheels
- Raising hopper
- Dual operator stations

Tractive effort

The PF6160 is designed without front-wheel assist (FWA). The PF6170 comes standard with two-wheel FWA, and can be equipped with optional industry-leading four-wheel FWA. The FWA includes load-dependent torque control to optimize tractive effort and minimize slippage.

Unsurpassed operator comfort

The operator seats extend beyond the edge of the machine for improved visibility. Each operator seat can be adjusted forward or rearward, and each console rotates and adjusts at two pivot points for enhanced operator comfort.

Improved material flow control

Independent control of the augers and conveyors provides optimal control of material flow. Sonic sensors are used to control each of the two auger and conveyor drives while self-priming function simplifies the filling of the auger tunnel. Reversible augers and conveyors are available as options.

Power comes standard

A paver mounted 30 kW (37.5 kVA) generator has been integrated as standard into the machine to electrically heat the screed while providing plenty of power for auxiliary applications such as lighting or other jobsite tools.

Environmentally friendly cleaning

An integrated track coating system is standard on all PF6000 Series pavers. The environmentally friendly Blaw-Kote coating system can be used on the complete machine and applied to the tracks with the push of a button.

Ease of operation

Automatic tensioning of the chains ensures the proper performance of the conveyor system — saving maintenance time and costs.









NEW VOLVO HIGHWAY-CLASS PAVERS, DESIGNED WITH INNOVATION FROM AROUND THE GLOBE

Screed versatility

Multiple screed configurations are available on the PF6160 and PF6170 tractors, including vibratory with front- or rear-mounted extensions.

2 Ease of use

The intuitive control panel places all controls within the reach of the operator. This design built with rocker switches, a single diagnostic panel and steering wheel makes it easy to learn and easy to operate.

3 Efficient screed heating

All screeds for the PF6160 and PF6170 pavers are heated electrically with heater bar technology, reducing set-up and heating times. The heat bars are interchangeable and can be replaced without removing the screed plate.

4 Better flotation

The PF6160 and PF6170 utilize low-pressure tires, exclusive to Volvo, providing a larger footprint for flotation and better traction.

5 Lower operating costs

The Volvo PF6160 and PF6170 pavers are powered by an efficient 152,9 kW (205 hp) Cummins QSB6.7 Tier 3 diesel engines that operate at 1,800 rpm to provide better fuel economy and lower operating costs.

6 Level-load steering

The Volvo wheeled pavers are equipped with a patented level-load suspension system to improve stability and extend the life of the bogie wheels.

7 Easy access to cooling system

The variable speed cooling fan provides on-demand cooling, reducing engine power stress. The tiered design of the radiator supplies easy access and serviceability.

8 Foldable exhaust system

The SmokEater fumes extraction and engine exhaust are discharged through a combined exhaust tube. The exhaust system is foldable for transport purposes (as shown).

9 431,8 mm (17") auger assembly

The auger assembly consists of 431,8 mm (17") auger segments to effectively move the material to the endgate.

10 Onboard diagnostic system

An integrated diagnostic panel provides clear information for quick problem diagnosis and less downtime. It also retrieves and stores error logs for further analysis.

Power tunnel synchronization

Standard, two-stage power tunnels operate from the tractor or from the screed and are synchronized to retract in conjunction with the screed. Tunnel extensions range from 3 m (10') to 5 m (16.25'). This feature provides the contractor more control of the head of material to improve performance.

12 Hopper lock system

This safety mechanism locks the hopper in place for safer transport and service.





Job specifications and requirements are impacted by global influences, and Volvo has developed a new line of pavers incorporating technology and innovation from around the world. As an industry-leading manufacturer of paving and compaction products, Volvo has designed the PF6160 and the PF6170 with proven components and systems to offer pavers that give you a competitive edge.



SPECIFICATIONS



Blaw-Knox screeds — matched to your application

Gain an advantage with the versatility of Blaw-Knox screeds. Attach a high-density screed to your PF6000 Series paver for base or difficult jobs; switch to a high-production vibratory screed for routine projects.

High-Production

Omni 318 Power extendible screed

High-Density

Omni 1000 Vibratory screed



Front-mounted extensions		Omni 318
Vibration / Tamping System		Vibratory
Basic Screed Width	m (ft)	3,05 (10)
Standard Paving Width	m (ft)	3,05 - 5,49 (10 - 18)
Max Paving Width	m (ft)	7,92 (26)
Paving Depth	mm (in)	6 - 305 (0.25 - 12)
Screed Width	mm (in) Main	457 (18)
	Optional	635 (25)
	Extensions (front to rear)	457 (18)
Screed Plate Thickness (All)	mm (in)	13 (0.5)
Screed Weight	kg (lb)	3 425 (7,550)
Vibratory Speed	Hz (vpm)	16,67 - 40 (1,000 - 2,400)

Rear-mounted extensions		Omni 1000
Vibration / Tamping System		Vibratory
Basic Screed Width	m (ft)	3 (9.8)
Standard Paving Width	m (ft)	3 - 6 (9.8 - 19.7)
Max Paving Width	m (ft)	8 (26.2)
Paving Depth	mm (in)	6 - 305 (0.25 - 12)
Screed Width	mm (in) Main	450 (17.7)
	Optional	635 (25)
	Extensions (front to rear)	450 (17.7)
Screed Plate Thickness (all)	mm (in)	15 (0.59)
Screed Weight	kg (lb)	4 000 (8,818)
Vibratory Speed	Hz (vpm)	8,33 - 50 (500 - 3,000)

Designed for the customer, by the customer

While we put all of our global engineering resources into these pavers, we also sought input from our customers to help us better understand the challenges contractors face on a daily basis.

You're not just buying equipment — you're investing in the future of your business. We're committed to serving you after the sale through our dealer support system and their understanding of the paving industry. Working together, Volvo and your dealer protect the value of your investment by providing financial solutions, Road Institute training, and aftermarket support. Make Volvo your equipment manufacturer of choice.

· ·			
Model		PF6160	PF6170
Machine Dimensions Basic Screed Width		2.05 (1.0)	2.05 (1.0)
	m (ft)	3,05 (10)	3,05 (10)
Max Paving Width	m (ft)	7,92 (26)	7,92 (26)
Paving Depth	mm (in)	6,35 - 304,8 (0.25 - 12)	6,35 - 304,8 (0.25 - 12)
Hopper Capacity	T (t) / m³ (cu ft)	13,04 (14.38) / 6,51 (230)	13,04 (14.38) / 6,51 (230)
Weight Of Tractor Only	• • • •	16 385 (36,122)	16 521 (36,422)
	w/ Omni 318	19 672 (43,370)	19 808 (43,670)
	w/ Omni 1000	20 248 (44,640)	20 384 (44,940)
Wheelbase	mm (in)	2 616 (103)	2 616 (103)
Operating Height	mm (in)	3 556 (140)	3 556 (140)
Width m	ım (in) Hopper Sides Up	2 997 (118)	2 997 (118)
	Hopper Sides Down	3 277 (129)	3 277 (129)
Inside Hopper Width	mm (in)	3 226 (127)	3 226 (127)
Max Paver Length	mm (in)	6 388,3 (251.5)	6 388,3 (251.5)
Engine			
Make / Model		Cummins QSB 6.7 Tier 3	Cummins QSB 6.7 Tier 3
		electronic engine with CAC	electronic engine with CAC
Rated Power @ Installe	ed Speed kW (hp)	152,9 (205)	152,9 (205)
Propulsion			
Suspension		2-speed planetaries, 2-speed	2-speed planetaries, 2-speed
		drive motors	drive motors, optional 4-wheel FWA
Drive Tire Size	mm (in)	457,2 x 635 (18 x 25)	457,2 x 635 (18 x 25)
Front Wheel Size	mm (in)	356 x 559 (14 x 22)	356 x 559 (14 x 22)
Traction Drive		Hydrostatic direct drive	Hydrostatic direct drive
Paving Speed	m/min (fpm)	90,5 (297)	90,5 (297)
Travel Speed	km/h (mph)	19,3 (12)	19,3 (12)
Miscellaneous			
Fuel Tank Capacity	l (gal)	303 (80)	303 (80)
Hydraulic Tank Capacit	y I (gal)	236,6 (62.5)	236,6 (62.5)
Cooling Capacity	l (qt)	54,9 (58)	54,9 (58)
Auger Diameter	mm (in)	431,8 (17)	431,8 (17)
Adj Height Augers	mm (in)	114,3 - 241,3 (4.5 - 9.5)	114,3 - 241,3 (4.5 - 9.5)

Available Options

Available Options
3-function screed assist
Air intake screen
Balloon light kit (as shown)
Beacon
Blaw-Kontrol
Floating beam
Flood light
Light tower
Material indicator alarm
Reversible augers
Reversible conveyors
Screed remote control
Special paint
Truck hitch
Ultra® 4 reference kit









Volvo Construction Equipment is different. Our machines are designed, built and supported in a different way. That difference comes from an engineering heritage of over 175 years. A heritage of thinking first about the people who actually use the machines. About how to help them be safer, more comfortable, more productive. About the environment we all share. The result of that thinking is a growing range of machines and a global support network dedicated to helping you do more. People around the world are proud to use Volvo. And we're proud of what makes Volvo different – **More care. Built in.**



Not all products are available in all markets. Under our policy of continuous improvement, we reserve the right to change specifications and design without prior notice. The illustrations do not necessarily show the standard version of the machine.



Volvo Construction Equipment www.volvoce.com

Ref. No. VOE 21 A 100 4080 Printed in Sweden 2008.09-5,0 Volvo, Sweden English

CITY OF WHARTON RESOLUTION NO. 2023-XX

A RESOLUTION OF THE WHARTON CITY COUNCIL APPROVING THE PURCHASE OF AN ASPHALT PAVING MACHINE FOR THE CITY OF WHARTON PUBLIC WORKS DEPARTMENT AND AUTHORIZING THE MAYOR OF THE CITY OF WHARTON TO EXECUTE ALL DOCUMENTS RELATED TO SAID PURCHASE.

- **WHEREAS,** It is in the best interest of the City of Wharton to purchase a 2009 Volvo PF6160 Asphalt Paving Machine from Servinor Corp., for the Public Works Department; and,
- **WHEREAS,** The Wharton City Council wishes to approve funding from the Capital Improvement Fund in the amount of \$30,000.00 to be used to purchase said equipment; and,
- **WHEREAS,** The Wharton City Council wishes to authorize the Mayor of the City of Wharton to execute any and all documents related to said purchase.

NOW, THEREFORE, BE IT RESOLVED BY THE CITY COUNCIL OF THE CITY OF WHARTON, TEXAS as follows:

- **Section I.** That the Wharton City Council hereby approves the purchase in the amount of \$30,000.00 to purchase a 2009 Volvo PF6160 Asphalt Paving Machine from Servinor Corp.
- **Section II.** That the Mayor of the City of Wharton is hereby authorized to execute any and all documents related to said purchase.
- **Section III.** That this resolution shall become effective immediately upon its passage.

Passed, Approved, and Adopted this 23rd day of January 2023.

	CITY OF WHARTON, TEXAS
ATTEST:	By:TIM BARKER Mayor
PAULA FAVORS City Secretary	

City of Wharton 120 E. Caney Street Wharton, TX 77488

CITY COUNCIL COMMUNICATION

Meeting Date:	1/23/2023	Agenda Item:	Resolution: A resolution of the Wharton City Council authorizing and ratifying the emergency sanitary sewer line repair in the 500 Block of East Alabama Street and authorizing the City Manager of the City of Wharton to execute all documents related to said ratification.					
emergency Wednesda	Sanitary Sewer Line Repai	r on Alabama olic Works De	orks Director, Anthony Arcidiacono, regarding the Street between Olive Street and Walnut Street. On partment went to replace the Sanitary Sewer Service oppages at this property.					
_			ews worked to remove debris and to expose good he section could be replaced.					
On January	17, 2023, 270' of 8" Sanita	ry Sewer Line	e was replaced by pipe bursting by Ram Rod Utilities.					
Mr. Arcidia	cono, will be present to an	swer any que	estions.					
	ger: Joseph R. Pace		Date: Thursday, January 19, 2023					
Approval:	Joseph R. face							
Mayor: Tim	n Barker							



City of Wharton

120 E. Caney Street ° Wharton, TX 77488 Phone (979) 532-2491° Fax (979) 532-0181

MEMORANDUM

To: Mr. Joseph R. Pace, City Manager

From: Anthony Arcidiacono, Public Works Director

Date: January 17, 2023

Re: Emergency 8" Sanitary Sewer Main Line Repair; East Alabama Street between Olive Street

and Walnut Street

On Wednesday, January 11, 2023, City Crews went to replace the Sanitary Sewer Service Line at 506 East Alabama Street due to multiple stoppages at this property.


During the repair the main crumbled to pieces and crews worked very carefully to remove debris and to expose good sections of pipe to make a temporary repair until the section could be replaced.

On January 17, 2023, 270' of 8" Sanitary Sewer Line was replaced by pipe bursting by Ram Rod Utilities.

I would like this placed on the City Council agenda for January 23, 2023, for ratification.

Should you have any questions, please contact me. (979) 358-0032

Thank you.



Invoice

Ram Rod Utilities, LLC

Company Address

26116 Interstate 45 North Suite 215 Spring Tx, 77380

(832)418-7951

Date 1/18/2023

Invoice # 137

Customer ID

Invoice For

Customer Name City Of Wharton

Emergency 8" PB- Job Site 506 E. Alabama

Prepared by: Daniel H

Comments or Special Instructions

None

Quantity	Description Unit Price		Amount		
1	Emergency Mobilization	\$	3,500.00	\$	3,500.00
275	8" Pipe Bursting HDPE	\$	77.00	\$	21,175.00
1	Sanitary Service Reconnection	\$	1,000.00	\$	1,000.00
1	Traffic Control	\$	1,000.00	\$	1,000.00
1	Trench Saety	\$	1,000.00	\$	1,000.00
2	Manhole Reconnections	\$	1,400.00	\$	2,800.00
1	Obstruction Removal	\$	1,000.00	\$	1,000.00

For any questions please contact Daniel

Daniel@Ramrodutilities.com

(832)418-7951

Subtotal

Sales Tax

TOTAL

31,475.00

31,475.00

CITY OF WHARTON RESOLUTION NO. 2023-XX

A RESOLUTION OF THE WHARTON CITY COUNCIL AUTHORIZING AND RATIFYING THE EMERGENCY SANITARY SEWER LINE REPAIR IN THE 500 BLOCK OF EAST ALABAMA STREET AND AUTHORIZING THE CITY MANAGER OF THE CITY OF WHARTON TO EXECUTE ALL DOCUMENTS RELATED TO SAID RATIFICATION.

- **WHEREAS,** The Public Works Department had to make emergency repairs due to a main sanitary sewer line collapse on Alabama Street between Olive Street and Walnut Street; and,
- **WHEREAS,** The Wharton City Council ratifies the emergency repairs and wishes to authorize the City Manager of the City of Wharton to execute all documents related to the repair.

NOW, THEREFORE, BE IT RESOLVED BY THE CITY COUNCIL OF THE CITY OF WHARTON, TEXAS as follows:

- Section I. The Wharton City Council hereby authorizes the City Manager of the City of Wharton to execute all documents related to the emergency repairs due to a main sanitary sewer line collapse on Alabama Street between Olive Street and Walnut Street
- **Section II.** That this resolution shall become effective immediately upon its passage.

Passed, Approved, and Adopted this 23rd day of January 2023.

	CITY OF WHARTON, TEXAS
	By:
	TIM BARKER
	Mayor
ATTEST:	
PAULA FAVORS City Secretary	

City of Wharton 120 E. Caney Street Wharton, TX 77488

CITY COUNCIL COMMUNICATION

Meeting Date:	1/23/2023	Agenda Item:	for the Texas HMGP Project DR-4332-0105 COW Critical Facility Generators.						
Attached you will find Pay Request No. 4 from CF McDonald Electric, Inc., for the Texas HMGP Project DR-4332-0105 COW Critical Facility Generators in the amount of \$37,308.60.									
Director of	Planning & Development,	Gwyn Teves,	will be present to answer any questions.						
	er: Joseph R. Pace		Date: Thursday, January 19, 2023						
Approval:	Joseph R. face								
Mayor: Tim	Mayor: Tim Barker								



City of Wharton

120 E. Caney • Wharton, TX 77488 Phone (979) 532-2491 • Fax (979) 532-0181

MEMORANDUM

DATE: January 18, 2023

FROM: Gwyneth Teves, Director of Planning & Development

TO: Honorable Mayor and City Council

SUBJECT: Recommendation for payment to CF McDonald Electric, Inc. for Pay

Estimate No. 4 for the Texas HMGP Project DR-4332-0105 COW Critical

Facility Generators

The City Council awarded a contract for construction to CF McDonald Electric, Inc. for the Texas HMGP Project DR-4332-0105 COW Critical Facility Generators Project.

Pay Estimate No. 4 has been sent and recommendation for payment by the engineer is attached.

It is my recommendation that the City Council approve Pay Estimate 4 for \$37,308.60 and recommend payment.

If you should have any questions, please contact me at 979-532-2491 ext. 238. Thank You.



2322 W Grand Pkwy N, Suite 150 Katy, Texas 77449 Tel: 832.913.4000 Fax: 832.913.4001 www.quiddity.com

January 9, 2023

The Honorable Tim Barker City of Wharton 120 East Caney Wharton, TX 77488

Re:

Construction of Water Plants & WWTP No. 2 Generator Addition

City of Wharton

Texas Division of Emergency Management (TDEM) Hazard Mitigation Grant Program (HMGP), DR-4332

Dear Mayor Barker:

Enclosed is Progress Payment No. 4 from CF McDonald Electric, Inc. for the referenced project. The estimate is in order and we recommend payment in the amount of \$37,308.60 to CF McDonald Electric, Inc. .

Also enclosed is Construction Progress Report No. 4, which covers construction activities for the referenced project during the period of September 22, 2022 through December 31, 2022.

Sincerely,

Michael C. Mawdsley, PMP

MCM:dme

05135-0233-00

K:\05135\05135-0233-00 City of Wharton Generator Addition\3 Construction Phase\Pay Estimates\PE Water Plants & WWTP No. 2 05135-0233-00.xlsm

Enclosure

cc: CF McDonald Electric, Inc.

January 9, 2023

Construction Progress Report No. 4

Period September 22, 2022 to December 31, 2022

Construction of Water Plants & WWTP No. 2 Generator Addition

City of Wharton

Texas Division of Emergency Management (TDEM)

Hazard Mitigation Grant Program (HMGP), DR-4332

Contract:

A. Contractor: CF McDonald Electric, Inc.

B. Contract Date: June 29, 2022

C. Authorization to Proceed: June 29, 2022 (337 Calendar Days)

D. Completion Date: May 31, 2023

E. Contract Time Used: 186 Calendar Days (55%)F. Days Remaining 152 Calendar Days

G. Impact Days Requested this Pay Period: 0, Impact Days Approved this Pay Period: 0

H. Impact Days Approved to Date: 0, Change Order Days: 0

I. General

Contractor has mobilized on the Cloud Street Water Plant; contractor has installed electrical equipment at the sites and worked on the CP energy gas line meters.

II. Change Orders

None Issued this Report.

III. Completion Report

Report

	 Contract Bid Price 	\$ 1,518,268.00
	2. Change Orders	\$ 0.00
	3. Total Estimated Contract Price	\$ 1,518,269.00
B.	Actual cost as of this Report	\$ 730,454.00
C.	Amount Retained (10% of B)	\$ 73,045.40
D.	Total Paid Contractor	\$ 657,408.59
E.	Estimated Cost Remaining (A.3 - B)	\$ 787,815.00
F.	Construction Complete (B/A.3)	48%

IV. Frequency of Observation - Periodically

V. Problems

No Problems This Report.





OWNER: Texas Division of Emergency Management (TDEM)

PROGRESS PAYMENT # 4

PROJECT: Construction of Water Plants & WWTP No. 2 Generator Addition

CONTRACT DATES TO FROM

City of Wharton

ORIGINAL 29-Jun-22 31-May-23 **REVISED** 29-Jun-22 31-May-23

JOB NO.: 05135-0233-00

	ACTOR: CF McDonald Electric, Inc.									THIS EST.	29-Juli-22 22-Sep-22	31-May-23
	ITEM ESTIMATED UNIT THIS ESTIMATE PREVIOUS ESTIMATES TOTAL TO DATE								REMARKS			
NO.	DESCRIPTION	UNIT	QUANTITY		PRICE	QUANTITY	AMOUNT	QUANTITY	AMOUNT	QUANTITY	AMOUNT	TIEIVII II II I
1	BASE BID Bonds and insurance for all work associated with base bid items. Complete as specified.	LS	1	\$	50,000.00	0.0%	\$0.00	100.0%	\$50,000.00	100.0%	\$50,000.00	100.0%
2	Move-in and set up for all work associated with the Alabama Water Plant. Complete as specified.	LS	1	\$	20,000.00	0.0%	\$0.00	100.0%	\$20,000.00	100.0%	\$20,000.00	100.0%
3	Move-in and set up for all work associated with the Cloud Street Road Water Plant. Complete as specified.	LS	1	\$	20,000.00	100.0%	\$20,000.00	0.0%	\$0.00	100.0%	\$20,000.00	100.0%
4	Move-in and set up for all work associated with the Valhalla Water Plant. Complete as specified.	LS	1	\$	20,000.00	0.0%	\$0.00	100.0%	\$20,000.00	100.0%	\$20,000.00	100.0%
5	Move-in and set up for all work associated with the Wastewater Treatment Plant No. 2. Complete as specified.	LS	1	\$	30,000.00	0.0%	\$0.00	100.0%	\$30,000.00	100.0%	\$30,000.00	100.0%
6	Installation, maintenance, and record keeping of a Storm Water Pollution Prevention Plan (SWPPP) for the three (3) water plant sites and one (1) wastewater treatment plant site, complete as specified.	LS	1	\$	100.00	100.0%	\$100.00	0.0%	\$0.00	100.0%	\$100.00	100.0%
7	Construction of Alabama Water Plant Generator Addition which includes, but is not limited to the demolition of existing manual transfer switch, cam-lok connectors, construction of a proposed 400kW natural gas generator with a sound attenuated enclosure, automatic transfer switch, surge protection device, duct bank, conduit, and all else as shown on the construction drawings and detailed in the specifications, complete in place.	LS	1	\$	338,000.00	1.1%	\$3,750.00	52.4%	\$177,000.00	53.5%	\$180,750.00	53.5%

QUIDDITY

OWNER: Texas Division of Emergency Management (TDEM) PROGRESS PAYMENT # 4

PROJECT: Construction of Water Plants & WWTP No. 2 Generator Addition

FROM TO ORIGINAL 29-Jun-22 31-May-23

CONTRACT DATES

City of Wharton JOB NO.: 05135-0233-00

REVISED 29-Jun-22 31-May-23
THIS EST 22-Sep-22 31-Dec-22

CONTRACTOR: CF McDonald Electric, Inc. THIS EST. 22-Sep-22 31-Dec-22 ITEM **ESTIMATED** UNIT THIS ESTIMATE PREVIOUS ESTIMATES TOTAL TO DATE REMARKS QUANTITY NO. DESCRIPTION UNIT PRICE QUANTITY **AMOUNT** QUANTITY **AMOUNT** QUANTITY **AMOUNT** 8 Construction of Cloud Street Water Plant LS 233,000.00 1% \$2,500.00 46.4% \$108,000.00 47.4% \$110,500.00 47.4% Generator Addition which includes, but is not limited to the demolition of existing manual transfer switch, cam-lok connectors, construction of a proposed 250kW natural gas generator with a sound attenuated enclosure, automatic transfer switch, main breaker, surge protection device, duct bank, conduit, and all else as shown on the construction drawings and detailed in the specifications, complete in place. 9 Construction of Valhalla Water Plant LS 387,000.00 1.3% \$5,000.00 40.3% \$156,000.00 41.6% \$161,000.00 41.6% Generator Addition which includes, but is not limited to the demolition of existing manual transfer switch, cam-lok connectors, main breaker, construction of a proposed 400kW natural gas generator with a sound attenuated enclosure, automatic transfer switch, main breaker, surge protection device, duct bank, conduit, and all else as shown on the construction drawings and detailed in the specifications, complete in place.

QUIDDITY

OWNER: Texas Division of Emergency Management (TDEM)

PROGRESS PAYMENT # 4

PROJECT: Construction of Water Plants & WWTP No. 2 Generator Addition

FROM TO

CONTRACT DATES

City of Wharton

ORIGINAL 29-Jun-22 31-May-23

JOB NO.: 05135-0233-00

REVISED 29-Jun-22 31-May-23 THIS EST. 22-Sep-22 31-Dec-22

CONTRACTOR: CF McDonald Electric, Inc.

ITEM			ESTIMATED	UNIT	THIS	ESTIMATE	PREVIO	US ESTIMATES	ТОТ	AL TO DATE	REMARKS
NO.	DESCRIPTION	UNIT	QUANTITY	PRICE	QUANTITY	AMOUNT	QUANTITY	AMOUNT	QUANTITY	AMOUNT	
10	Construction of Wastewater Treatment Plant No. 2 Generator Addition which includes, but is not limited to the demolition of existing manual transfer switch, cam-lok connectors, construction of a proposed 550kW diesel generator with a sound attenuated enclosure, automatic transfer switch, MCC modifications, surge protection device, duct bank, conduit, and all else as shown on the construction drawings and detailed in the specifications, complete in place.	LS	1	\$ 330,169.00		\$0.00	38.8%	\$128,000.00	38.8%		38.8%
11	Allowance for the Utility Company (CenterPoint Energy) to extend a natural gas line to the site and installation of a natura gas meter at N. Alabama Road Water Plant.	LS	1	\$ 27,500.00	13.8%	\$3,795.00	0.0%	\$0.00	13.8%	\$3,795.00	13.8%
12	Allowance for the Utility Company (CenterPoint Energy) to extend a natural gas line to the site and installation of a natural gas meter at N. Cloud Street Water Plant.	LS	1	\$ 20,000.00	12.6%	\$2,514.00	0.0%	\$0.00	12.6%	\$2,514.00	12.6%
13	Allowance for the Utility Company (CenterPoint Energy) to extend a natural gas line to the site and installation of a natural gas meter at Valhalla Drive Water Plant.	LS	1	\$ 18,500.00	20.5%	\$3,795.00	0.0%	\$0.00	20.5%	\$3,795.00	20.5%

CONTRACT DATES

TO

31-May-23

QUIDDITY

OWNER: Texas Division of Emergency Management (TDEM) PROGRESS PAYMENT # 4

PROJECT: Construction of Water Plants & WWTP No. 2 Generator Addition

FROM City of Wharton ORIGINAL 29-Jun-22

JOB NO.: 05135-0233-00 **REVISED** 29-Jun-22 31-May-23 CONTRACTOR: CF McDonald Electric, Inc. 31-Dec-22 THIS EST. 22-Sep-22

CONTRA	ACTOR: CF MICDONAID Electric, Inc.								THIS EST.	22-Sep-22	31-Dec-22
ITEM			ESTIMATED	UNIT	THIS	ESTIMATE	PREVIO	US ESTIMATES	TOT	AL TO DATE	REMARKS
NO.	DESCRIPTION	UNIT	QUANTITY	PRICE	QUANTITY	AMOUNT	QUANTITY	AMOUNT	QUANTITY	AMOUNT	
	Wastewater Plant 2, provide a generator platform that is designed and sign/sealed by a Texas licensed Professional Engineer. Provide required access and working space accessories and tools, in accordance with NEC and OSHA requirements, including but not liminted to Generator platform, step ladder.	LS	1	\$ 24,000.00	0.0%	\$0.00	0.0%	\$0.00	0.0%	\$0.00	0.0%

QUIDDITY

OWNER:	Texas Division of Emergency Management	(TDEM)	PROC	GRESS PAYMENT # 4	4					
PROJECT	CONTRACT DATES PROJECT: Construction of Water Plants & WWTP No. 2 Generator Addition TO									
1	City of Wharton							ORIGINAL	29-Jun-22	31-May-23
	: 05135-0233-00							REVISED	29-Jun-22	31-May-23
CONTRA	CTOR: CF McDonald Electric, Inc.							THIS EST.	22-Sep-22	31-Dec-22
ITEM		ESTIMATED	UNIT	THIS E	STIMATE	PREVIO	US ESTIMATES	TOT	AL TO DATE	REMARKS
NO.	DESCRIPTION	UNIT QUANTITY	PRICE	QUANTITY	AMOUNT	QUANTITY	AMOUNT	QUANTITY	AMOUNT	
MATERIA	ALS ON HAND								\$0.00	
				-	\$0.00	9	\$0.00	2	\$0.00	-
TOTAL M	ATERIALS ON HAND									
		CHANGE ORDER PLUS/N	MINUS	VALUE	DAYS					
		Change Order No. 001		\$0.00					\$0.00	
		Change Order No. 002		\$0.00					\$0.00	
		Change Order No. 003		\$0.00					\$0.00	
		Change Order No. 004		\$0.00					\$0.00	-
		TOTAL CONTRAC	T MODIFICA	TIONS					\$0.00	
		Subtotal (Line Items)			\$41,454.00		\$689,000.00		\$730,454.00	
		Materials on Hand		-	\$0.00		\$0.00		\$0.00	-
0	Impact Days Requested this Pay Period	Subtotal (Materials on I	Hand/Line Items)		\$41,454.00		\$689,000.00		\$730,454.00	
0	Impact Days Approved this Pay Period	Less Retainage (10%)		_	\$4,145.40	1 9	\$68,900.00		\$73,045.40	_
0	Impact Days Approved to Date	Total			\$37,308.60		\$620,100.00		\$657,408.59	
0	Change Order Days	Less Previous Estimates							\$620,100.00	-
151	Days Remaining								\$37,308.60	
55%	Complete by Time	Orig. Contract Amount	or a	\$1,518,269.00						
48%	Complete by Value	Contract Modifications		\$0.00						
		Total Contract Amount	,	\$1,518,269.00						
		Construction Remaining	3	\$787,815.00		APPROVED BY C	QUIDDITY	11/1	7	
		Amount Approved	,	\$37,308.60		By: Michael C. N	Mawdsley, PMP			

City of Wharton 120 E. Caney Street Wharton, TX 77488

CITY COUNCIL COMMUNICATION

Meeting Date:	1/23/2023	Agenda Item:	Resolution: A resolution of the Wharton City Council approving a Utility Service Agreement with the Texas Department of Transportation (TxDOT) for utility service relocations on US-59/future I-69 for reimbursement of costs and authorizing the Mayor of the City of Wharton to execute the agreement.						
The construction of future I-69 through the City Limits is eminent, and City Staff has been working with the Texas Department of Transportation (TxDOT) on required utility services to be relocated. To be reimbursed for utility relocation that is being displaced in current City of Wharton Easements, it is required to have the attached Utility Service Agreement in place prior to beginning the acquisition of replacement easements and then construction. Attached is the agreement and resolution to enter into the agreement. This agreement has been sent to City Attorney, Paul Webb, for review.									
			will be present to answer any questions.						
	er: Joseph R. Pace		Date: Thursday, January 19, 2023						
Approval:	Joseph K. face								
Mayor: Tim	Barker								



City of Wharton

120 E. Caney • Wharton, TX 77488 Phone (979) 532-2491 • Fax (979) 532-0181

MEMORANDUM

DATE: January 18, 2023

FROM: Gwyneth Teves, Director of Planning & Development

TO: Honorable Mayor and City Council

SUBJECT: Utility Service Agreement with TxDOT for reimbursement of the Utility

Relocation in future I-69

The construction of future I-69 through the City Limits is eminent, and City Staff has been working with TxDOT on required utility services to be relocated. In order to be reimbursed for utility relocation that is being displaced in current City of Wharton Easements it is required to have the attached Utility Service Agreement in place prior to beginning the acquisition of replacement easements and then construction.

Attached is the agreement and resolution to enter into the agreement. This agreement has been sent to the City Attorney for review. It is my recommendation that the Council consider approving this agreement at this time due to time sensitivity on relocating the utilities prior to TxDOT construction.

If you should have any questions, please contact me at 979-532-2491 ext. 238. Thank You.



STANDARD UTILITY AGREEMENT

U Number: N/A Utility ID: U00012996

District: Yoakum County: Wharton Federal Project No.: F 2022(412) Highway: US 59 ROW CSJ: 0089-08-104 From: SH 60

Highway Project Letting Date: 12/05/23 To: 0.26 Mi. N. of FM 102

This Agreement by and between the State of Texas, acting by and through the Texas Transportation Commission, ("State"), and City of Wharton, A Texas Municipality, ("Utility"), acting by and through its duly authorized representative, shall be effective on the date of approval and execution by and on behalf of the State.

WHEREAS, the State has deemed it necessary to make certain highway improvements as designated by the State and approved by the Federal Highway Administration within the limits of the highway as indicated above (the "Highway Project");

WHEREAS, the proposed Highway Project will necessitate the adjustment, removal, and/or relocation of certain facilities of the **Utility** as indicated in the following statement of work: Relocate 11,541 ft. of Waterline. (10,060 ft of 16 inch and 1,481 ft. of 12 inch). 1,481 ft of existing 12 inch Waterline will be upgraded to 16 inch resulting in a 10.72% Betterment. 7,536 ft of Waterline is currently in easement while 4,005 ft is in TxDot ROW; and more specifically as shown in the **Utility's** plans, specifications and estimated costs, which are attached hereto as Attachment "A".

WHEREAS, the **State** will participate in the costs of the adjustment, removal, and relocation of certain facilities to the extent as may be eligible for State and/or Federal participation.

WHEREAS, the State, upon receipt of evidence it deems sufficient, acknowledges the Utility's interest in certain lands and facilities that entitle it to reimbursement for the adjustment, removal, and relocation of certain of its facilities located upon the lands as indicated in the statement of work above.

NOW, THEREFORE, BE IT AGREED:

The **State** will pay to the **Utility** the costs incurred in adjustment, removal, and relocation of the **Utility's** facilities up to the amount said costs may be eligible for **State** participation.

All conduct under this agreement, including but not limited to the adjustment, removal, and relocation of the facility, the development and reimbursement of costs, any environmental requirements, and retention of records will be in accordance with all applicable federal and state laws, rules and regulations, including, without limitation, the Federal Uniform Relocation Assistance and Real Property Acquisition Policies Act, 42 U.S.C. §§ 4601, et seq., the National Environmental Policy Act, 42 U.S.C. §§ 4321, et seq., the Buy America provisions of 23 U.S.C. § 313 and 23 CFR 635.410, as amended, Texas Transportation Code § 223.045, the Utility Relocations, Adjustments, and Reimbursements provisions of 23 CFR 645, Subpart A, and the Utility Accommodation provisions of 23 CFR 645, Subpart B.

The **Utility** shall supply, upon request by the **State**, proof of compliance with the aforementioned laws, rules, regulations, and guidelines prior to the commencement of the adjustment, removal, and relocation of the facility.

The Utility shall not commence any physical work, including without limitation site preparation, on the State's right of way or future right of way, until TxDOT provides the Utility with written authorization to proceed with the physical work upon TxDOT's completion and clearance of its environmental review of the Highway Project. Any such work

Initial	Date	Initial	Date
	TxDOT	Utili	ty

Form ROW-U-35 (Rev. 10/20) Page 2

by the Utility prior to TxDOT's written authorization to proceed will not be eligible for reimbursement and the Utility is responsible for entering any property within the proposed limits of the Highway Project that has not yet been acquired by TxDOT. This written authorization to proceed with the physical work is in addition to the authorization to commence work outlined below. Notwithstanding the foregoing, the provisions of this paragraph are required only when TxDOT has not obtained completion and clearance of its environmental review of the Highway Project prior to the execution of this Agreement by the State and the Utility.

The **Utility** shall comply with the Buy America provisions of 23 U.S.C. § 313, 23 CFR 635.410, as amended, and the Steel and Iron Preference provisions of Texas Transportation Code § 223.045 and, when products that are composed predominately of steel and/or iron are incorporated into the permanent installation of the utility facility, use domestically manufactured products. TxDOT Form 1818 (Material Statement), along with all required attachments, must be submitted, prior to the commencement of the adjustment, removal, and relocation of the facility, as evidence of compliance with the aforementioned provisions. Failure to submit the required documentation or to comply with the Buy America, and Steel and Iron Preference requirements shall result in: (1) the **Utility** becoming ineligible to receive any contract or subcontract made with funds authorized under the Intermodal Surface Transportation Efficiency Act of 1991; (2) the **State** withholding reimbursement for the costs incurred by the **Utility** in the adjustment, removal, and relocation of the **Utility's** facilities; and (3) removal and replacement of the noncompliant products.

The **Utility** agrees to develop relocation or adjustment costs by accumulating actual direct and related indirect costs in accordance with a work order accounting procedure prescribed by the **State**, or may, with the **State's** approval, accumulate actual direct and related indirect costs in accordance with an established accounting procedure developed by the **Utility**. Bills for work hereunder are to be submitted to the **State** not later than one (1) year after completion of the work. Failure to submit the request for final payment, in addition to all supporting documentation, within one (1) year after completion of the work may result in forfeiture of payment for said work.

When requested, the **State** will make intermediate payments at not less than monthly intervals to the **Utility** when properly billed. Such payments will not exceed 90 percent (90%) of the eligible cost as shown in each such billing. Intermediate payments shall not be construed as final payment for any items included in the intermediate payment.

The **State** will, upon satisfactory completion of the adjustment, removal, and/or relocation and upon receipt of final billing prepared in an approved form and manner and accounting for any intermediate payments, make payment in the amount of 90 percent (90%) of the eligible costs as shown in the final billing prior to audit and after such audit shall make an additional final payment totaling the reimbursement amount found eligible for **State** reimbursement.

Alternatively, the **State** agrees to pay the **Utility** an agreed lump sum of \$N/A as supported by the attached estimated costs. The **State** will, upon satisfactory completion of the adjustments, removals, and relocations and upon receipt of a final billing, make payment to the **Utility** in the agreed amount.

Upon execution of this agreement by both parties hereto, the **State** will, by written notice, authorize the **Utility** to perform such work diligently and to conclude said adjustment, removal, and relocation by the stated completion date which is attached hereto in Attachment "C". The completion date shall be extended for delays caused by events outside the **Utility's** control, including an event of Force Majeure, which shall include a strike, war or act of war (whether an actual declaration of war is made or not), insurrection, riot, act of public enemy, accident, fire, flood or other act of God, sabotage, or other events, interference by the **State** or any other party with the **Utility's** ability to proceed with the work, or any other event in which the **Utility** has exercised all due care in the prevention thereof so that the causes of other events are beyond the control and without the fault or negligence of the **Utility**.

This agreement in its entirety consists of the following elements:

Standard Utility Agreement - ROW-U-35;

- Plans, Specifications, and Estimated Costs (Attachment "A");
- Accounting Method (Attachment "B");
- Schedule of Work (Attachment "C");
- Statement Covering Contract Work ROW-U-48 (Attachment "D");

Initial	Date	Initial	Date
	TxDOT	Utilit	ty

Item-8.

Form ROW-U-35 (Rev. 10/20) Page 3

- Utility Joint Use Agreement ROW-U-JUA and/or Utility Installation Request Form 1082 (Attachment "E");
- Eligibility Ratio (Attachment "F");
- Betterment Calculation and Estimate (Attachment "G"); and
- Proof of Property Interest ROW-U-Affidavit (Attachment "H").

All attachments are included herein as if fully set forth. In the event it is determined that a substantial change from the statement of work contained in this agreement is required, reimbursement therefore shall be limited to costs covered by a modification or amendment of this agreement or a written change or extra work order approved by the **State** and the **Utility**.

This agreement is subject to cancellation by the **State** at any time up to the date that work under this agreement has been authorized, and such cancellation will not create any liability on the part of the **State**. However, the **State** will review and reimburse the **Utility** for eligible costs incurred by the **Utility** in preparation of this Agreement.

The State Auditor may conduct an audit or investigation of any entity receiving funds from the **State** directly under this contract or indirectly through a subcontract under this contract. Acceptance of funds directly under this contract or indirectly through a subcontract under this contract acts as acceptance of the authority of the State Auditor, under the direction of the Legislative Audit Committee, to conduct an audit or investigation in connection with those funds. An entity that is the subject of an audit or investigation must provide the state auditor with access to any information the state auditor considers relevant to the investigation or audit.

The **Utility** by execution of this agreement does not waive any of the rights that the **Utility** may have within the limits of the law.

It is expressly understood that the **Utility** conducts the adjustment, removal, and relocation at its own risk, and that the **State** makes no warranties or representations regarding the existence or location of utilities currently within its right of way.

Initial	Date	Initial	Date		
TxDOT		Utilit	Utility		

Form ROW-U-35 (Rev. 10/20) Page 4

The signatories to this agreement warrant that each has the authority to enter into this agreement on behalf of the party represented.

UTILITY	(EXECUTION RECOMMENDED:
Utility:	City of Wharton	
	Name of Utility	Director of TP&D (or designee), Yoakum District
Ву:		
	Authorized Signature	THE STATE OF TEXAS
	Tim Barker Print or Type Name	Executed and approved for the Texas Transportation Commission for the purpose and effect of activating and/or carrying out the
Title:	Mayor	orders, established policies or work programs heretofore approved and authorized by the Texas Transportation Commission.
Date:		
		By: District Engineer (or designee)
		Date:

Initial	Date	Initial	Date
	TxDOT	Utilit	у

Form ROW-U-35 (Rev. 10/20) Page 5

Attachment "A" Plans, Specifications, and Estimated Costs

All material items within cost estimate that must meet Buy America or Steel and Iron Preference Provision requirements must be indicated with an asterisk (*).
Currently, we do not have Buy America required materials planned for this project. In the event that Buy America compliant materials are used during construction on this project, compliance documentation will be provided.
There are non-domestic iron and steel materials in this project that fall under the De Minimus equation. Calculation showing the total cost does not exceed one-tenth of one percent (0.1 %) of the individual utility agreement amount or \$2,500.00, whichever is greater is required.
We understand the Buy America Compliance Requirements and will supply the required documentation to TxDOT indicating compliance with this provision. The following documents will be supplied prior to installation of the materials:

- 1) Form 1818 Material Statement
- 2) Material Test Reports or Certifications

Initial Date Initial Date Utility

SUA Cost Summary

	SUA Costs
\$ 1,531,629.80	Construction (11,541 ft. Of 16" Waterline)
\$ 127,247.33	Misc. Items
\$ 135,962.00	Engineering/Consulting
\$ 1,794,839.13	Total Cost of Adjustment
\$ 192,406.75	Less Betterment Ratio of 10.72%
\$ 1,602,432.38	Sub Total
\$ 1,046,388.34	Apply Eligibility Ratio of 65.30%
\$ 75,011.97	100% Replacement Easement Costs (Quitclaim required) Exception to Policy Approved
\$ 1,121,400.31	Total Cost of Agreement

Eligibiliy Ratio						
Easement	7536 ft	65.30%				
ROW	4005 ft	34.70%				
Total Waterline	11541 ft					

Betterment Ratio	
Construction Cost for 11,541 ft. of 16" Waterline	\$1,794,839.13
Construction Cost for 1,481 ft. of 12" & 10,060 ft. of 16" Waterline	\$1,602,403.88
Betterment Value (Upgrading 1481' of 12" to 16" Waterline)	\$192,435.25
Betterment Percent 10.72%	

City of Wharton Costs						
\$	192,406.75	City of Wharton Cost - 10.72% Betterment				
\$	556,044.04	City of Wharton Portion 34.70%				
\$	748,450.79	Total Cost for City of Wharton				



Cost Estimate Details

90% SUBMITTAL CLASS 3 ENGINEER'S OPINION OF PROBABLE CONSTRUCTION COST FOR THE CONSTRUCTION OF US 59 WATER UTILITY RELOCATIONS CITY OF WHARTON NOVEMBER 2022

Cost Estimate with Betterment Included

Cost Estimate without Betterment included

Engineering/Consulting Costs

Sub-Total Eng/Consuting Costs

\$135,962

\$1,602,403.88

	Cost Estimate with Betterment included								Cost Estimate without Betterment included						
<u>Item</u>	-	11.21	0.1	Lloit Dries		- (1)	0.1	Linit Duine			- (1)				
<u>No.</u>	Description	<u>Unit</u>	Qty.		<u>Unit Price</u>	Total ⁽¹⁾	<u>Qty.</u>		<u>Unit Price</u>		Total ⁽¹⁾				
		<u>Unit</u>	Qty. of 16" WL			Total 16" WL ⁽¹⁾	<u>Qty. 12" WL</u>		Unit Price 12" WL		tal 12" WL ⁽¹⁾	"▲ " DELTA			
1.	16" Waterline by Open Cut	L.F.	8,487	\$	104 \$	•	914	\$		\$	94,599.00				
2.	16" Waterline by Open Cut w/ Restrained Joints	L.F.	2,954	\$	127 \$, , , , , , , , , , , , , , , , , , , ,	567	\$		\$	71,725.50				
3.*	16" Waterline by Open Cut w/ Steel Casing (Buy America)	L.F.	100	\$	207 \$,	0	\$		\$		20,700.00			
4.	12" Waterline by Open Cut	L.F.	0	\$	86 \$	-	7,573	\$	86		653,171.25	,			
5.	12" Waterline by Open Cut w/ Restrained Joints	L.F.	0	\$	104 \$	-	2,387	\$	104	\$	247,054.50				
6.	12" Waterline by Open Cut w/ Steel Casing	L.F.	0	\$	173 \$	-	100	\$	173	\$	17,250.00	. , ,			
7.*	16-inch (16") gate valve & box	EA.	8	\$	4,025 \$	32,200.00	2	\$	4,025	\$	8,050.00	,			
8.*	12-inch (12") gate valve & box	EA.	0	\$	3,450 \$	-	6	\$	3,450	\$	20,700.00	(20,700.00)			
9.*	2" ARV in Manhole	EA.	4	\$	14,950 \$	59,800.00	4	\$	14,950	\$	59,800.00	-			
10.*	Fire Hydrant Assembly	EA.	21	\$	5,750 \$	120,750.00	21	\$	5,750	\$	120,750.00	-			
11.	Connect to Exist 16-inch (16") Waterline	EA.	2	\$	4,600 \$	9,200.00	2	\$	4,600	\$	9,200.00	-			
12.	Connect to Exist 12-inch (12") Waterline	EA.	3	\$	3,450 \$	10,350.00	3	\$	3,450	\$	10,350.00	-			
13.	Cap and Grout Fill Exist 16" Water	L.F.	0	\$	29 \$	-	0	\$	29	\$	- 9	-			
14.	Cap and Grout Fill Exist 12" Water	L.F.	0	\$	17 \$	-	0	\$	17	\$	- 9	-			
15.	Remove existing 12" Water Line	L.F.	0	\$	6 \$	-	0	\$	6	\$	- 9	-			
16.	Remove existing 16" Water Line	L.F.	0	\$	6 \$	-	0	\$	6	\$	- 9	-			
17.	Trench Safety System	L.F.	11,541	\$	2 \$	26,544.30	11,541	\$	2	\$	26,544.30				
			Sub-Tota	l Cons	struction Costs with Betterment \$	1,531,629.80	Sub-Total without Betterment \$ 1,3			339,194.55	_				
					Miscellaneous Items		Miscellaneous Items								
		<u>Unit</u>	<u>Qty.</u>		<u>Unit Price</u>	<u>Total(1)</u>	<u>Qty.</u>		<u>Unit Price</u>		Total(1)				
18.	Mobilization, Bonds & Insurance	L.S.	1.0	\$	64,000 \$	64,000.00	1.0	\$	64,000	\$	64,000.00				
19.	Remove and Replace Asphalt Pavement	S.Y.	0	\$	69 \$	-	0	\$	69	\$	-				
20.	Remove and Replace Gravel Driveway	S.Y.	8	\$	46 \$	368.00	8	\$	46	\$	368.00				
21.	Tree Trim and Brush Removal	AC.	0.06	\$	5,750 \$	345.00	0.06	\$	5,750	\$	345.00				
22.	Site Restoration (Grading, Landscaping, Irrigation, etc.)	L.S.	1	\$	15,000 \$	15,000.00	1	\$	15,000	\$	15,000.00				
23.	Hydro Mulch Seeding	AC.	2.65	\$	5,750 \$	15,234.33	2.65	\$	5,750	\$	15,234.33				
24.	Traffic Control	L.S.	1	\$	13,800 \$	13,800.00	1	\$	13,800	\$	13,800.00				
25.	Bypass Pumping	L.S.	0	\$	28,750 \$	-	0	\$	28,750	\$	-				
26.	Well Pointing/Dewatering	L.S.	1	\$	11,500 \$	11,500.00	1	\$	11,500	\$	11,500.00				
27.	Storm Water Pollution Prevention Plan	L.S.	1	\$	7,000 \$	7,000.00	1	\$	7,000	\$	7,000.00				
					Sub-Total Miscellaneous Items \$	127,247.33		Sub-To	otal Miscellaneous Items	\$	127,247.33				

Engineering/Consultant Costs

Sub-Total Eng/Consulting Costs

\$135,962

\$1,794,839.13 ⁽⁴⁾

Engineering/Consultant Costs - Details on Next Page

Notes: (1) All Totals have been rounded to the nearest \$1,000.

(2) Costs associated with acquistion of easements are not included with this estimate.

(3) This estimate represents my best judgment as a design professional familiar with the construction industry. Quiddity, Inc. has no control over the cost of labor, materials, or equipment; over the Contractor's methods of determining bid prices; or over competitive bidding or market conditions. The current construction market has experienced a significant increase in labor cost as well as an increase in cost on equipment due to tariffs. Accordingly, we cannot and do not guarantee that bids will not vary from this cost estimate.

TOTAL⁽²⁾⁽³⁾

(4) Cost includes all items to install 16-inch waterline in place of the existing 12-inch waterline

(5) Cost includes all items to replace the 12-inch waterline in kind

(6) Costs associated with the engineering design required for the project. Costs include engineering design, bidding services, construction phase services, inspection services, topographic surveying, preparation of metes & bounds descriptions for easements, geotechnical investigation and project coordination.

(7) This estimate does not include inflation or escalation. Market conditions remain volatile due to, but not limited to, labor shortages, material shortages, and supply chain disruptions since the start of the COVID-19 pandemic. More recently, market conditions are experiencing an added strain due to recent and ongoing global conflicts. The U.S. Bureau of Labor Statistics Consumer Index reported an average overall inflation of 7.5% over the last 12 months. The unknown decisions of federal government monetary policy, in connection with the events noted above, may increase or decrease the current inflation rates. In addition to inflation, Quiddity has seen a significant market escalation, on the order of 30-40%, over the past 24 months due to the significant deficit in supply versus demand in the local construction industry in connection with the events noted above. It is recommended the Client take these items in consideration when preparing the budget for the project.

(8) Items noted with an asterix (*) are Buy America items.



40/00/0000



90% SUBMITTAL LEVEL OF EFFORT FOR THE CONSTRUCTION OF US 59 WATER RELOCATIONS CITY OF WHARTON DESIGN CONSULTANT COMPENSATION

																		Pr	oject No.	05135-02390-00
		Practice	Prof Eng V	Prof Eng IV	Prof Eng IV	Prof Eng III	Prof Eng I	Des Eng II	Des Eng I	Des III	CSM III	FPR III	3 Person	Surv	RPLS	Sub-Total	JC	Sub Cons.	Other	Total
		\$260	\$240	\$225	\$225	\$195	\$150	\$130	\$110	\$140	\$150	Trt Fac \$110	\$220	Tech II \$95	\$170				Directs	Budget
Task 001 - Prelimina	arv Design	0	10	22	39	11	197	0	253	0	0	0	0	0	0					
	- Schedule, EFB, Budget, QMP Forms, Kick Off Meeting		2	4	4	1	10	I	1						Ι	\$4,085		I		\$4,08
	ty Coordination Meetings			3	3		3									\$1,800				\$1,80
1 3 1	gement (Schedule, Risk Tracker, Monthly Reports, PHA			4	4		14									\$3,900				\$3,900
Meetings, Etc.	,			2			26		14					<u> </u>		\$6,790				
	prographic Survey Review			2	2		14		14					<u> </u>		\$6,790			\$350	\$6,790 \$4,090
6 Sheet Setup	spographic survey neview						30		95						 	\$14,950			7550	\$14,95
	esign & Conflict Analysis			2	8	4	40		60							\$15,630				\$15,63
8 Assessment a	nd Recommendation of Easements/Property Acquisition			1	4	2	20		10							\$5,615				\$5,61
9 QTO & OPCC			2	2	2		10		41							\$7,390				\$7,39
	s & Addressing Comments		4	4	8	4	20		18							\$9,420				\$9,42
11 Sub-Consultar	nt Coordination		2				10									\$1,980				\$1,98
Task 002 - Detailed	Total Task 100	0	14	14	101	41	494	13	760	220	0	0	0	0	0	\$75,650				\$76,00
	Consultant Reports & Incorporate in Design	8	14	14	101	41	494 Δ	15	760	220	l U		U	<u> </u>	l U	\$990		I		\$99
	& Design Report		2		4	4	20		60						 	\$11,760				\$11,76
-	Design - Markups of Plans		6	2	8	•	60	10	40							\$18,390				\$18,39
4 Drafting of Pla							60	3	400	150						\$74,390				\$74,39
5 TCP & SWPPP						8	10		30	30						\$10,560				\$10,56
6 Prepare Speci	ifications & Contract Documents		2	2	7		30		30							\$10,305				\$10,30
	gement Plan, implementation & documentation	8	4	8	20	10	20		40							\$18,690				\$18,69
	inal Quantity Takeoffs and Cost Estimates				4	8	40		40							\$12,860				\$12,86
9 Submittals, Re	eviews, and Addressing Comments for 60% & 90% Design with				8	5	40		40	40						\$18,775				\$18,77
10 Site Visit(s)					8		30		40							\$10,700			\$500	\$10,70
—	with CIvilCorp - Pavement Design Changes				8	4	20		20							\$7,780				\$7,780
12 Coordination	with Agencies and Private Utilities			2	2		20		20							\$6,100				\$6,10
13 Project Manag	gement - Schedule Updates				8		40									\$7,800				\$7,800
14 Project Manag	gement - Coummincation (Monthly Reports & Meetings)				8		40									\$7,800				\$7,800
15 Project Manag	gement - PHA Meetings				8		20									\$4,800				\$4,80
16 Project Manag	gement - Staff Management				8		40									\$7,800				\$7,80
T 1 000 0 1	Total Task 200															\$229,500				\$230,00
	tion Engineering Services	0	8	31	39	<u> </u>	163	0 T	168	0	116	0	0	0	0 T	¢2.210	I			¢2.24
	of Bidding Documents Id and Bid Opening		2	2	6		10	<u> </u>	8						-	\$3,310 \$4,670			-	\$3,31 \$4,67
3 Addenda and			2	4	2		10		10							\$4,430				\$4,43
4 Tabulation of	· ·			4			1		10							\$2,150				\$2,15
	dation of Award			4	1		4		4							\$2,165				\$2,16
6 Preparing and	d Executing Contracts				10		20		40							\$9,650				\$9,650
7 Construction	Contract Administration						10		8		40					\$8,380				\$8,38
8 Submittal Rev	riew						10		50		10					\$8,500				\$8,50
9 Answering RF				1	2		10		30		10					\$6,975				\$6,97
10 Pre-constructi				4	4		10				8					\$4,500				\$4,50
	ge Orders as required			2	2		20		4		10					\$5,840				\$5,84
	yment Applications ompletion Review		2	2	1		12 10				24 14					\$5,850 \$4,980				\$5,85 \$4,98
14 Monthly Site V			2	4	4		32				14					\$6,600			\$0	\$6,60
	Total Task 300			· ·			02									\$78,000			7.	\$78,00
Task 004 - Field Proj	ject Representation	0	0	0	0	0	26	63	36	0	49	460	0	0	0				_	
1 Field Project F	Representation - FPR											460				\$50,600				\$50,60
	Representation - CSA		<u> </u>				20		36		49					\$7,350				\$7,35
3 FIEIA Project F	Representation - Engineer Total Task 400						26	63	36							\$16,050 \$74,000				\$16,05 \$74,00
Task 005 - Additiona		0	0	0	8	0	0	3	0	0	0	0	47	50	16	\$7 4,000				\$74,00
Topo or Boun	· · · · · · · · · · · · · · · · · · ·	•			4			1		.			38	40	8	\$14,550				\$14,55
Construction					1		<u> </u>	1					9		<u> </u>	\$2,335				\$2,33
M&B and Ease	ement Preparation				3			1						10	8	\$3,115				\$3,11
	Total Task 500															\$20,000				\$20,00
Hours Subtota		8	32	67	187	52	880	79	1,217	220	165	460	47	50	16	4				
SUBTOTAL ALL SERV	VICES	\$ 2,080	\$ 7,680	\$ 15,075	\$ 42,075	\$ 10,140	\$ 132,000	\$ 10,270	\$ 133,870	\$ 30,800	\$ 24,750	\$ 50,600	\$ 10,340	\$ 4,750	\$ 2,720	\$477,150	\$0	\$0	\$850	\$478,000

^{***}The present compensation and effort distribution is for a **single** project consisting of 11,541 linear feet of water line and 17,392 linear feet of sanitary sewer for the City of Wharton. A ratio of estimated construction cost for waterline items was applied to determine consulting fees for the waterline for use in calculating the amount applicable for the SUA cost estimate. The actual costs for the engineering \consulting fees for the waterline only will be invoiced for this SUA at the time of billing.

Item-8.

Engineering/Consultant Rate Sheet



JONES CARTER (Quiddity)

SCHEDULE OF HOURLY RATES

Effective January 2021 - Subject to Annual Revision in January 2022

ENGINEERING PERSONNEL	DESIGNERS/DRAFTING PERSONNEL				
Design Engineer I	\$110	CAD Operator I	\$ 60		
Design Engineer II	\$130	CAD Operator II	\$ 85		
Professional Engineer I	\$150	CAD Operator III	\$ 100		
Professional Engineer II	\$170	Designer I	\$100		
Professional Engineer III	\$195	Designer II	\$120		
Professional Engineer IV	\$225	Designer III	\$140		
Professional Engineer V	\$240	GIS I	\$ 85		
Practice Leader	\$260	GIS II	\$110		
		GIS III	\$145		
		GIS IV	\$180		
ELECTRICAL ENGINEERING PERSONNEL					
Electrical Design Engineer I	\$120	SURVEYING PERSONNEL			
Electrical Design Engineer II	\$140	1-Person Field Crew	\$130		
Electrical Professional Engineer I	\$165	2-Person Field Crew	\$180		
Electrical Professional Engineer II	\$180	3-Person Field Crew	\$220		
Electrical Professional Engineer III	\$200	4-Person Field Crew	\$250		
Electrical Professional Engineer IV	\$235	Scanner Equipment	\$100		
Electrical Professional Engineer V	\$250	Survey Technician I	\$ 85		
		Survey Technician II	\$ 95		
CONSTRUCTION PERSONNEL (Includes Mileage)		Project Surveyor I	\$ 90		
Construction Manager I	\$110	Project Surveyor II	\$105		
Construction Manager II	\$130	Project Surveyor III	\$125		
Construction Manager III	\$150	Project Surveyor IV	\$150		
Construction Manager IV	\$170	Chief of Survey Crews	\$110		
Construction Manager V	\$195	Certified Photogrammetrist	\$140		
Field Project Representative I	\$ 65	Remote Pilot I	\$ 85		
Field Project Representative II	\$ 90	Remote Pilot II	\$115		
Field Project Representative III	\$110	Remote Pilot III	\$150		
Specialist Field Project Representative I	\$120	Visual Observer	\$ 85		
Specialist Field Project Representative II	\$135	LiDAR Tech	\$ 95		
Senior Specialist Field Project Representative	\$150	Aerial Tech	\$ 80		
		Registered Professional Land Surveyor	\$170		
SPECIALIST		Survey Manager	\$195		
Specialist I	\$100				
Specialist II	\$125	OFFICE PERSONNEL			
Specialist III	\$195	Engineer's Assistant I	\$ 60		
Specialist IV	\$240	Engineer's Assistant II	\$ 75		
		Engineer's Assistant III	\$ 85		
PLANNING PERSONNEL		Admin I	\$ 60		
Planner I	\$ 95	Admin II	\$ 80		
Planner II	\$125	Admin III	\$105		
Planner III	\$155	Assistant Controller/ Chief Accountant	\$120		
Planner Manager	\$225	Corporate/Project Accountant	\$100		



Replacement Easement Cost Estimate

90% SUBMITTAL **ESTIMATED PURCHASING OF EASEMENTS** FOR THE CONSTRUCTION OF **US 59 WATER RELOCATIONS RELOCATIONS CITY OF WHARTON NOVEMBER 2022**

Purchasing Cost

PAR	RCEL	Property ID	Owner	Address	Parcel Size (Sq Ft) (1)	Appra		Cost per Sq Ft (Parcel Size/Appraised Cost)	Proposed Easement Size (Sq Ft)	Easement Cost (Cost per SqFt * Proposed Easement Size)
	1	R070093	IMSO LTD %OLITLAR MYRTIS S GENERAL PARTNER	PO BOX 748 WHARTON, TX 77488-0000	1,208,790	\$	555,861	\$ 0.46	36,005	\$16,556.69
	2	R070092	IMSO I TD %OUTI AR MYRTIS S GENERAL PARTNER	PO BOX 748 WHARTON, TX 77488-0000	405,195	\$	186,065	\$ 0.46	60,096	\$27,596.17
	3	R075798	IGUILLORY KIMBERLY SCOTT & ARVELLE ANNETTE S	4731 BELL MOUNTAIN DR KATY, TX 77494	493,099	\$	185,004	\$ 0.38	13,484	\$5,059.11

Easement Purchase Subtotal	\$49,211.97

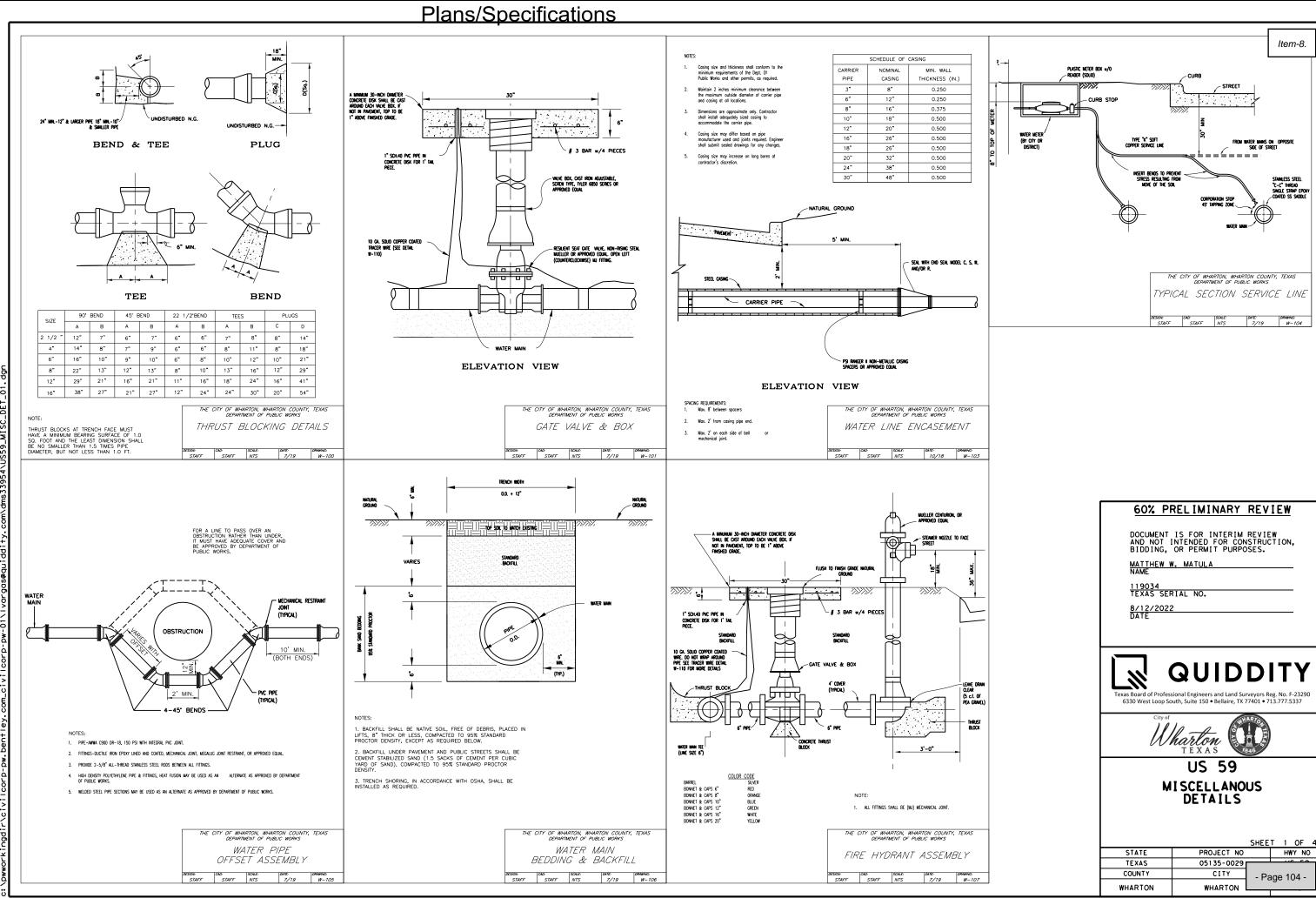
Acquisition Costs

Item	Description	Cost Per Parcel	# of Parcels	Total Acquisition Cost
1	Obtain Right of Entry	\$ 100	3	\$300.00
2	Title Service	\$ 750	3	\$2,250.00
3	Surveying and Mapping	\$ 2,500	3	\$7,500.00
4	Appraisal	\$ 3,000	3	\$9,000.00
5	Review Appraisals	\$ 2,000	3	\$6,000.00
6	Closing Services	\$ 250	3	\$750.00

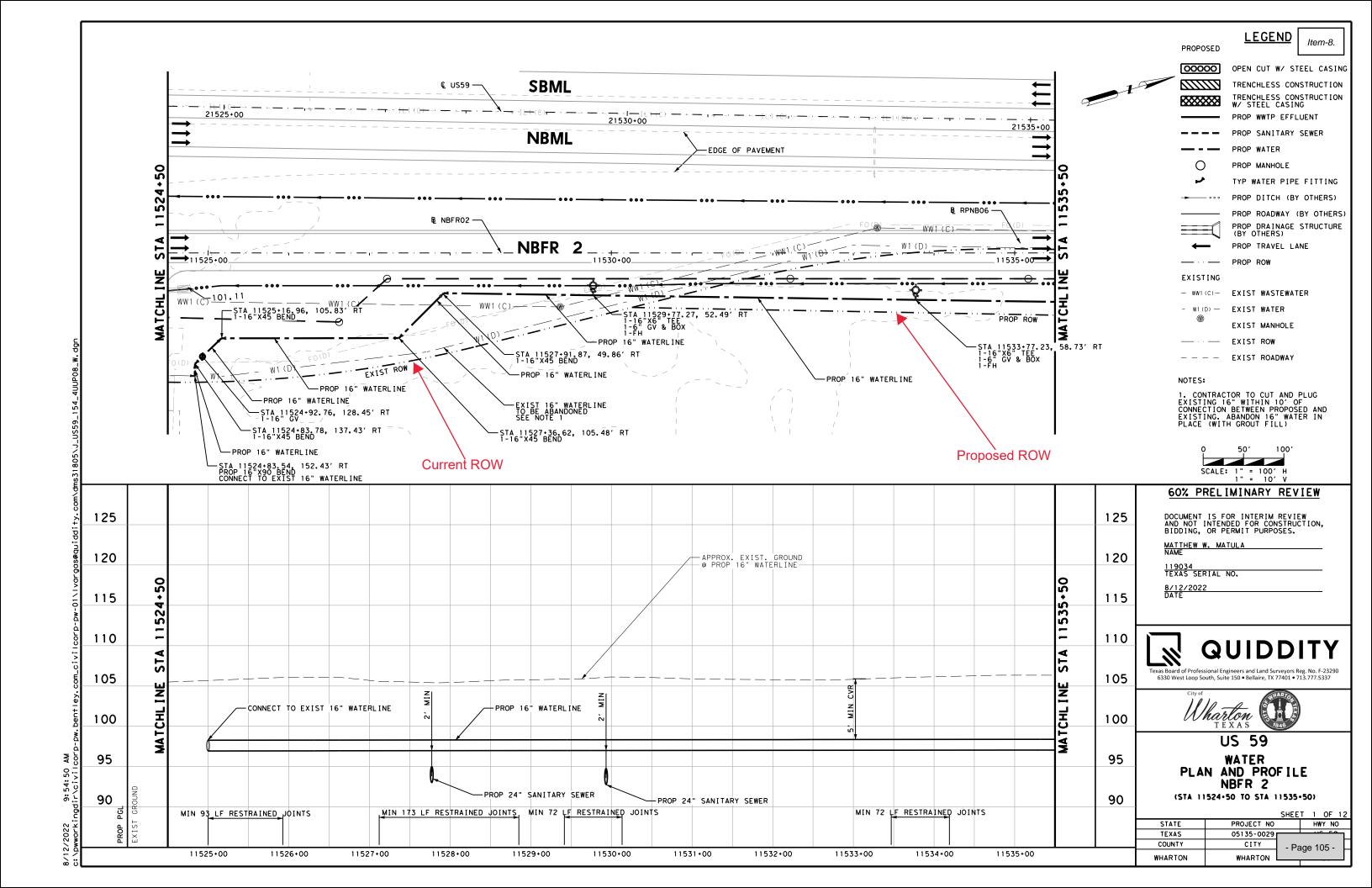
Easement Auisition Cost	\$25,800.00
Total Easement Cost	\$75,011.97

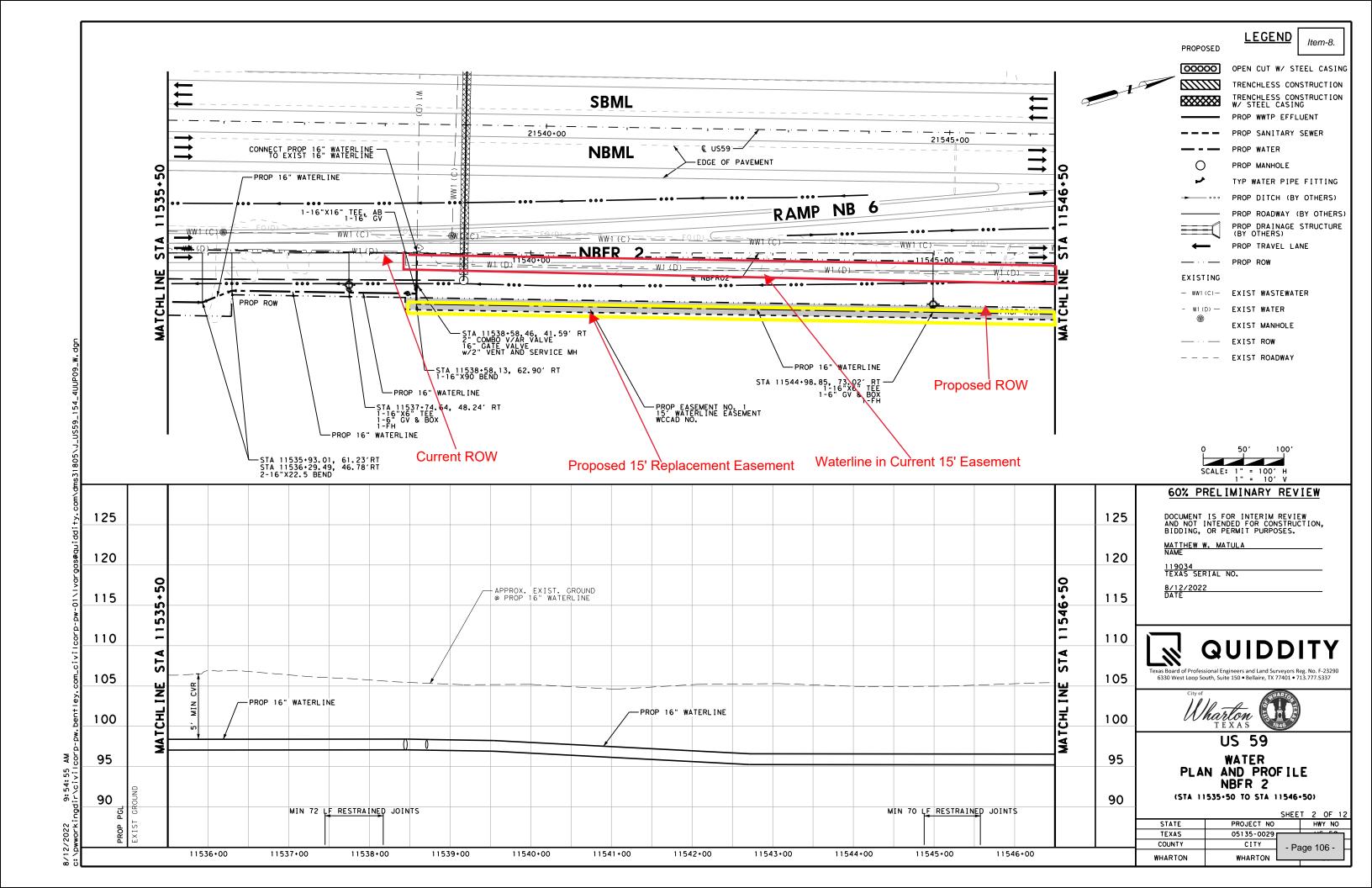
⁽¹⁾ Parcel size is pulled from Wharton County Tax Appraisal District

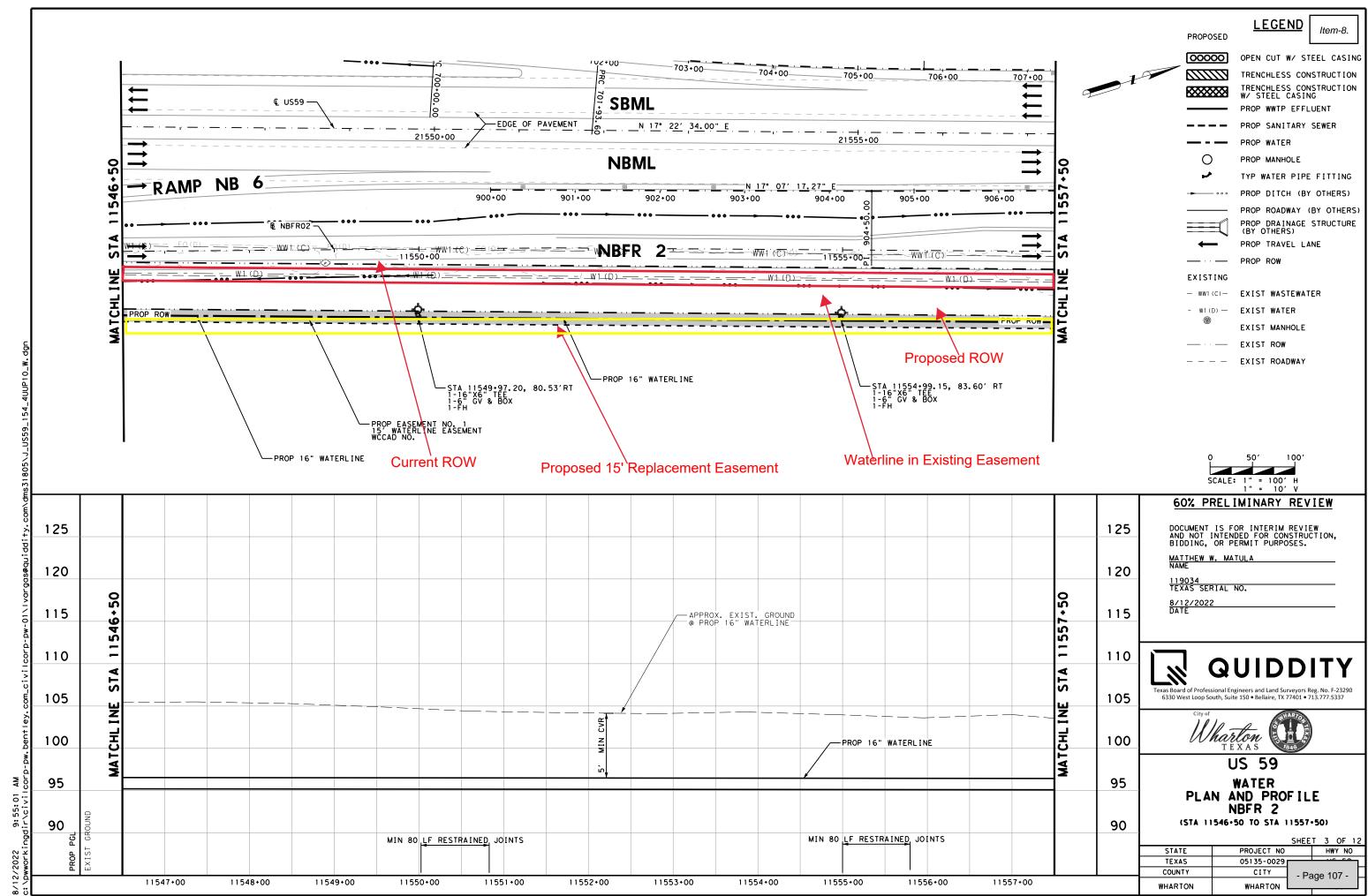
⁽²⁾ Parcel appraised cost is from Wharton County Tax Appraisal District

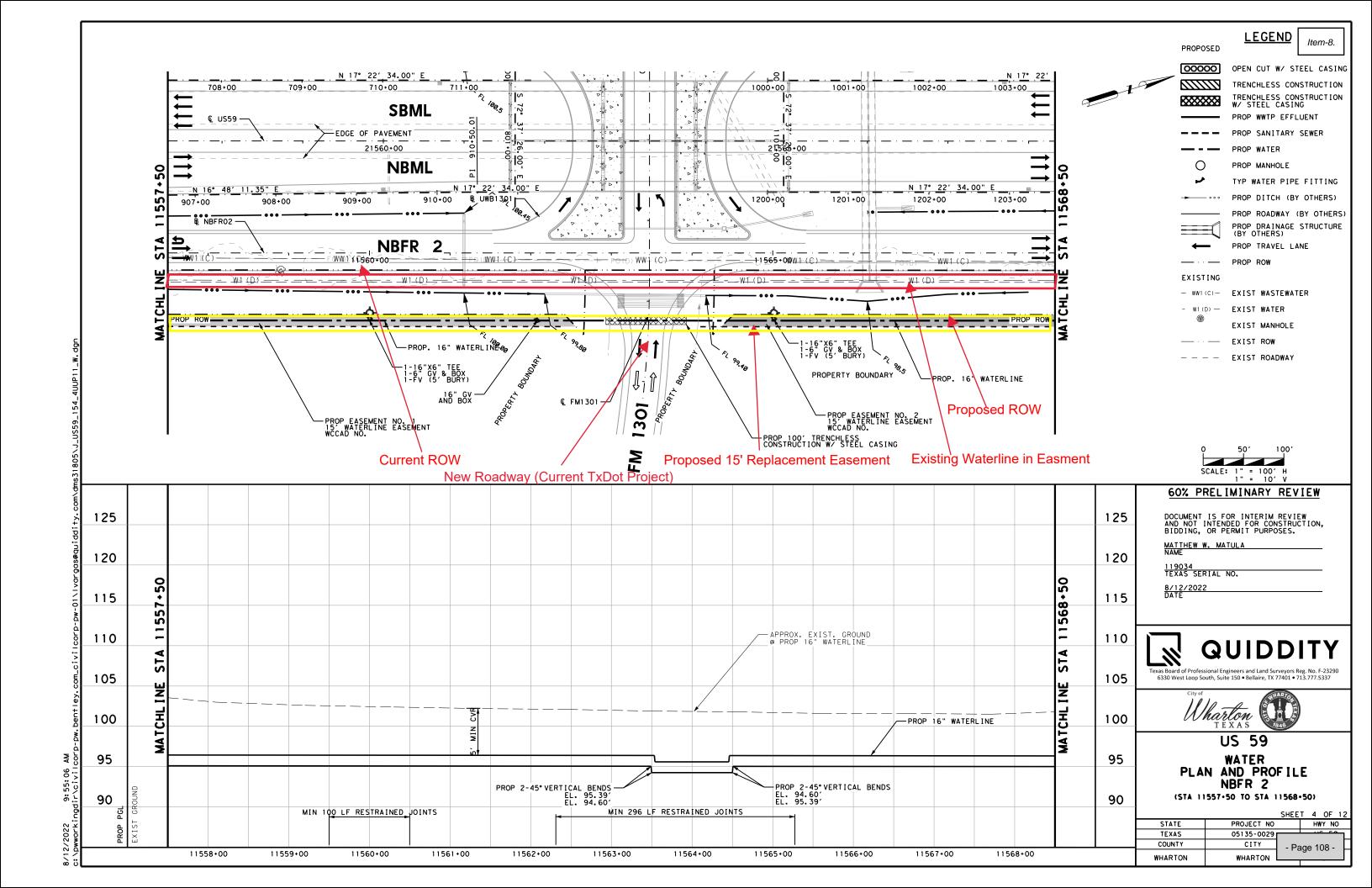


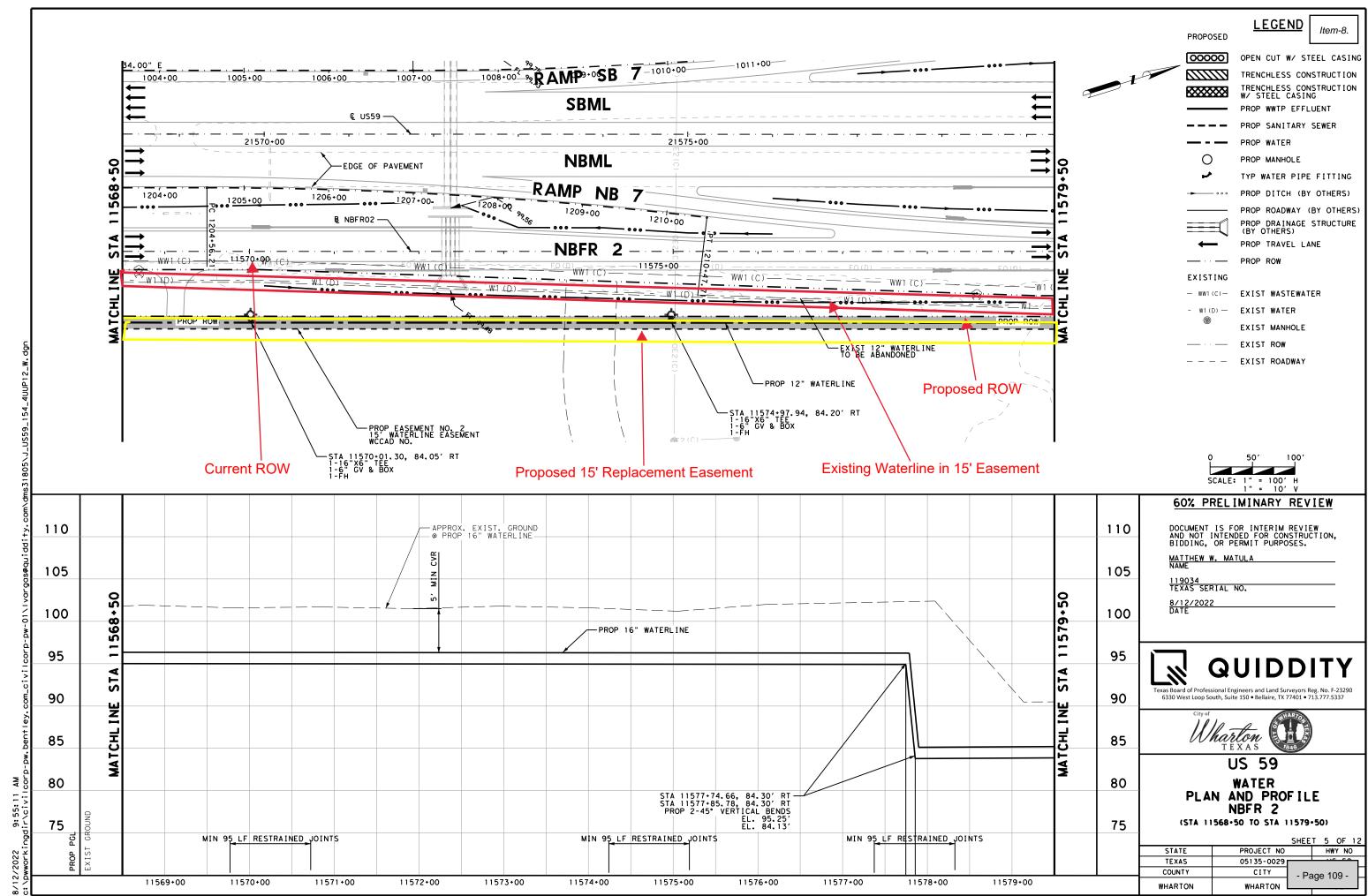
12/2022 9:55:42 AM \pwworkingdir\civilcorp-bw.bentley.com_civilcorp-pw-01\lvargas@quic

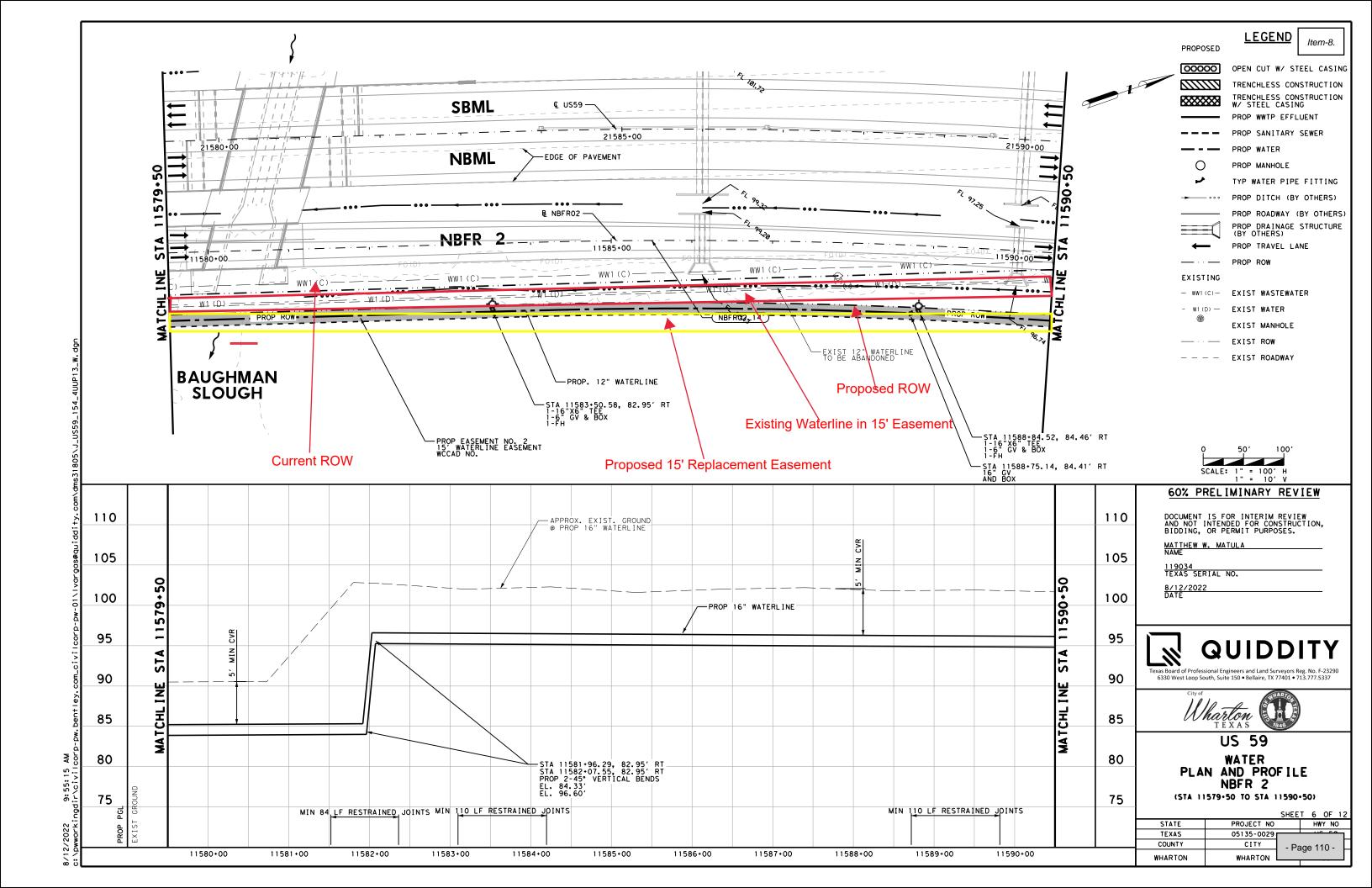


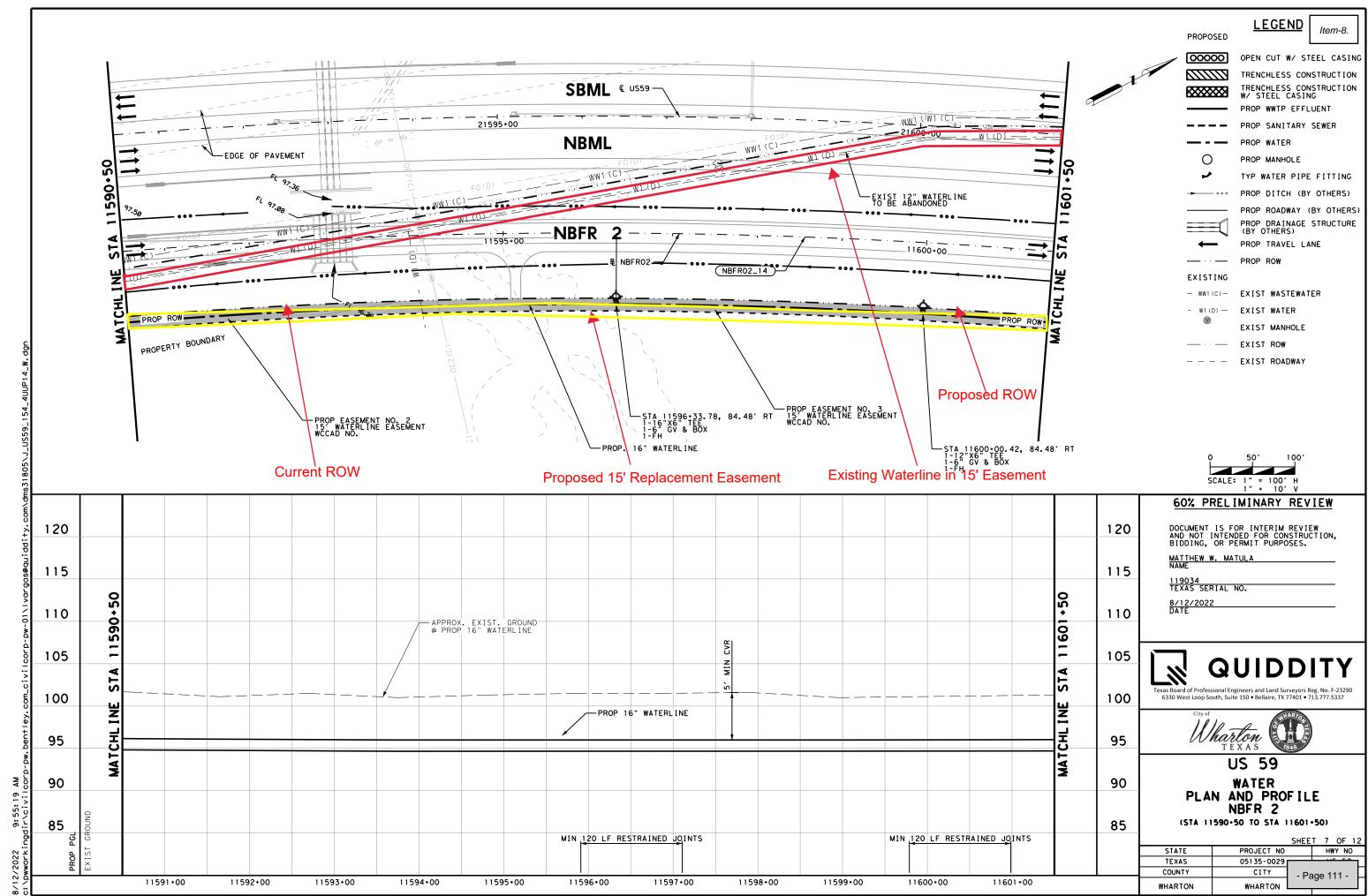


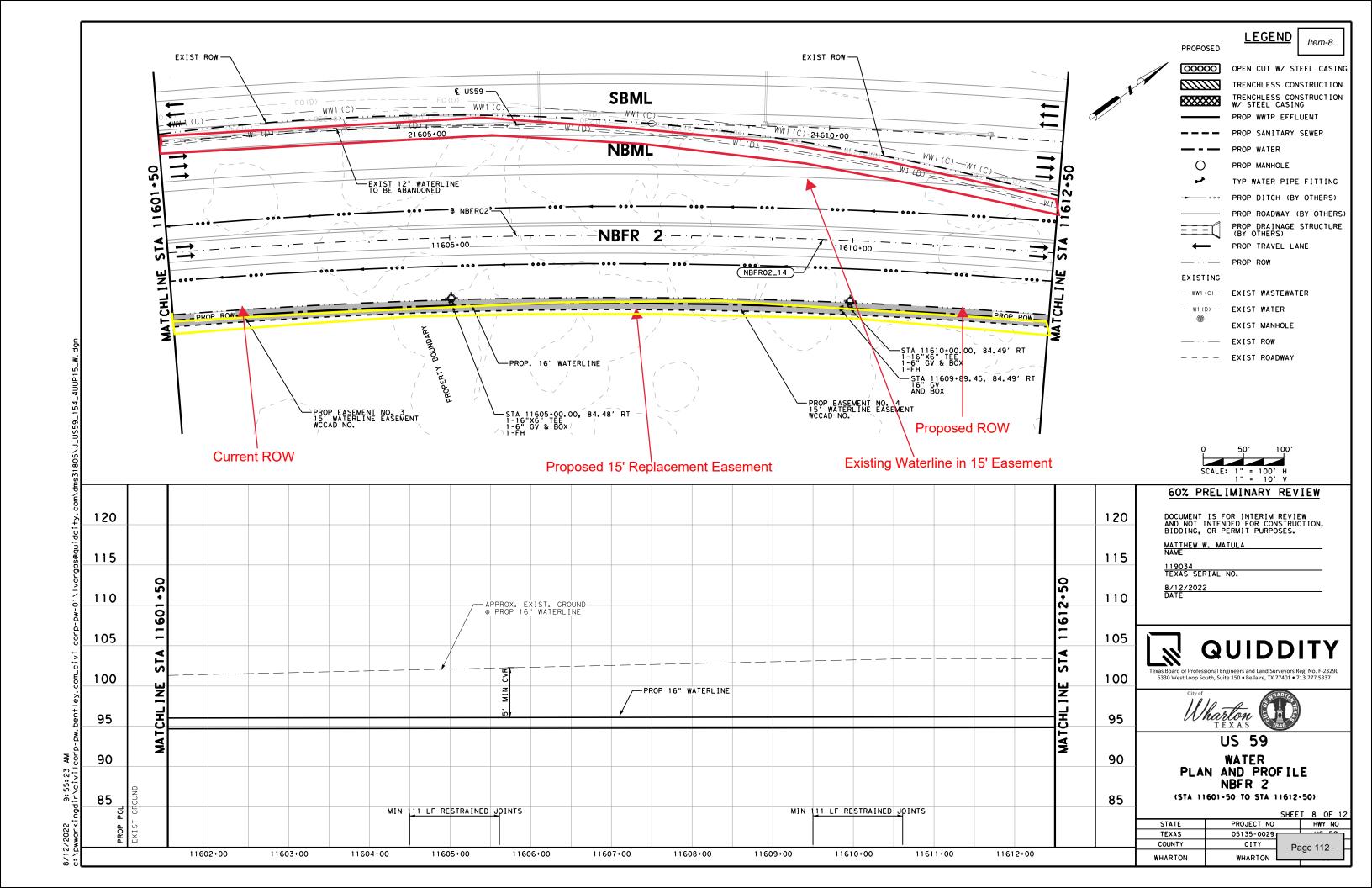


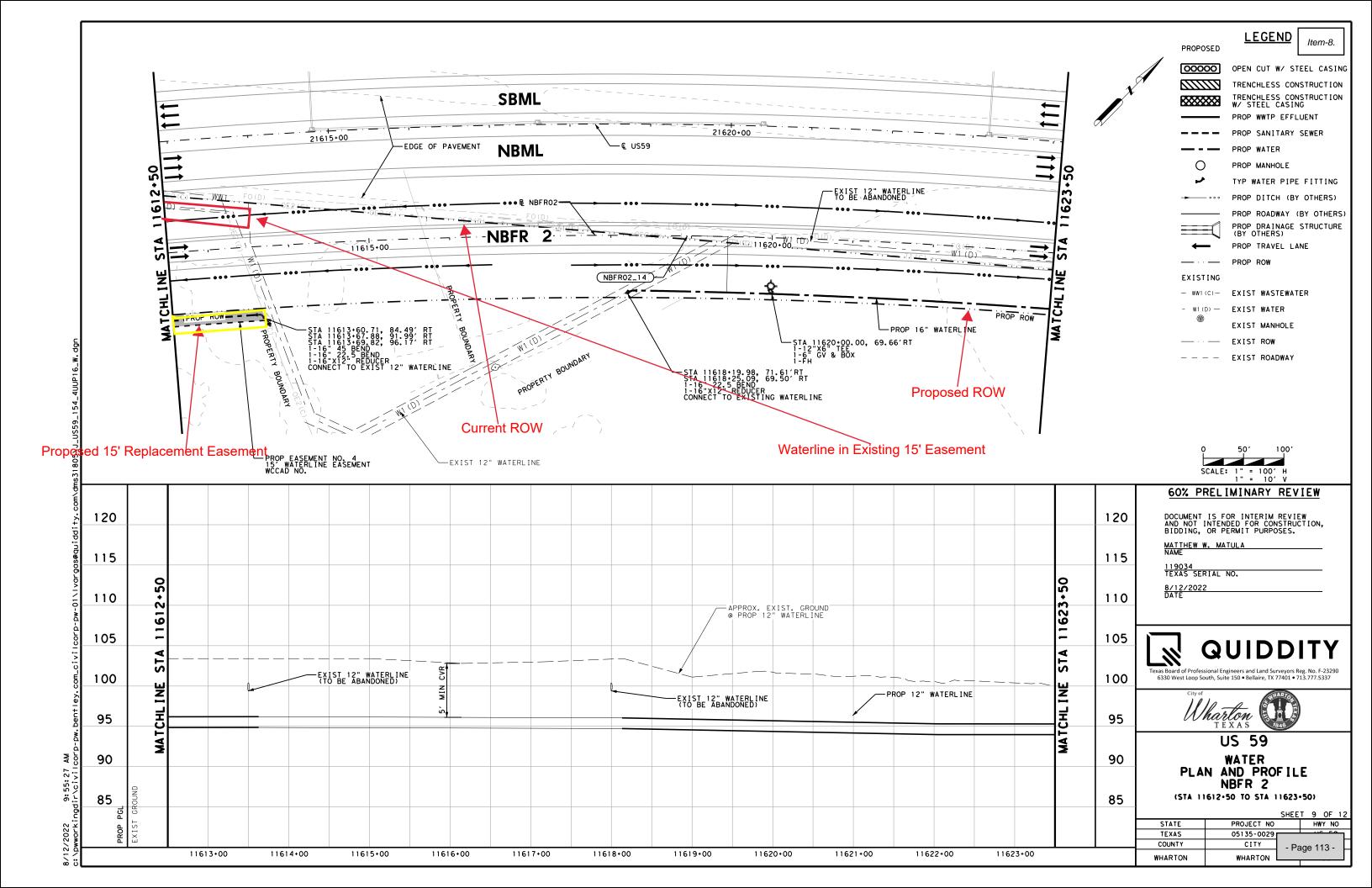





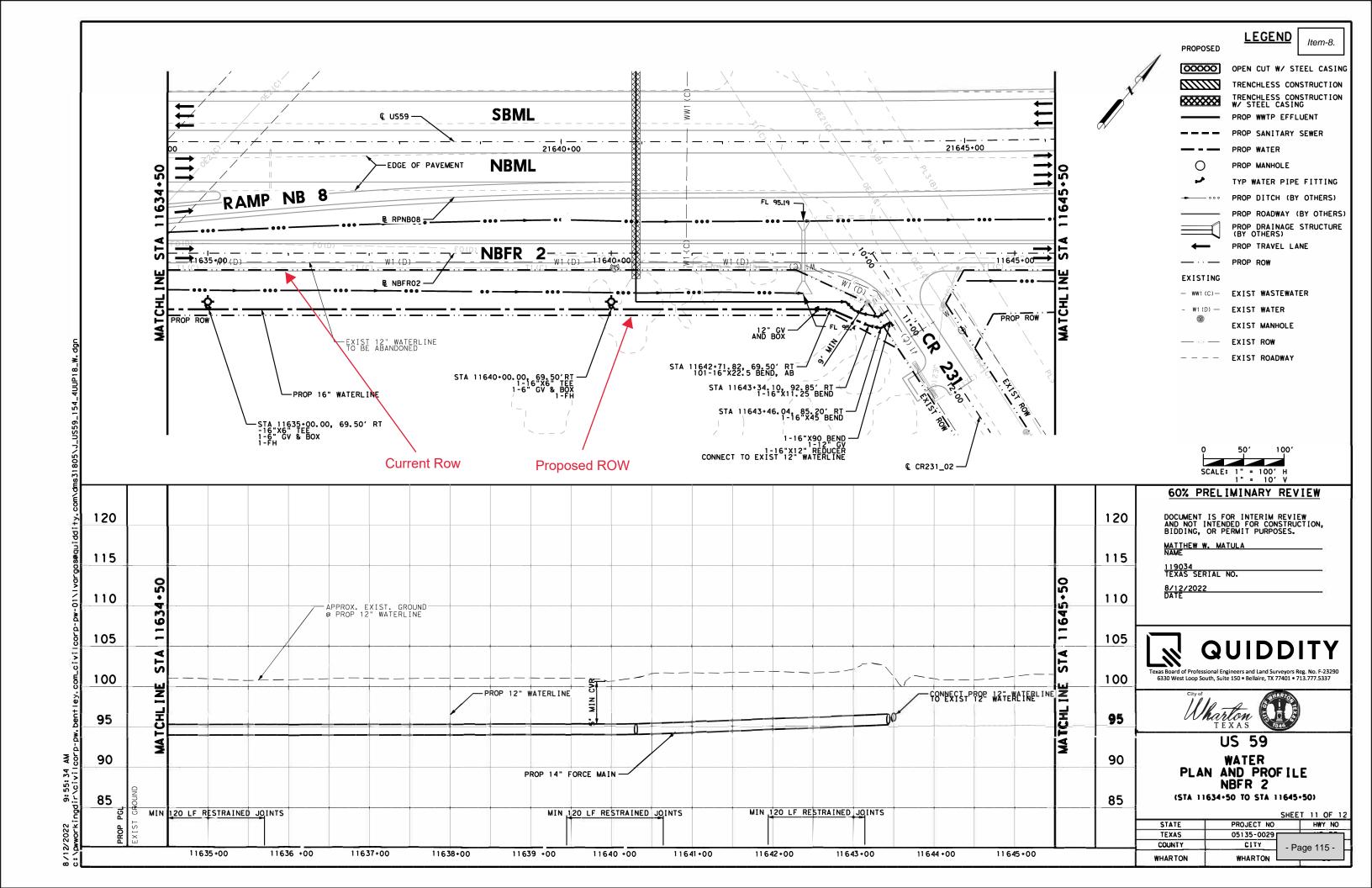












Attachment "B" Accounting Method

\boxtimes	Actual Cost Method of Accounting
	The utility accumulates cost under a work order accounting procedure prescribed by the Federal or State regulatory body and proposes to request reimbursement for actual direct and related indirect costs.
	Lump Sum Method of Accounting
	Utility proposed to request reimbursement based on an agreed lump sum amount

Attachment "C" Schedule of Work

Estimated Start Date: 03/01/2023, (subject to physical work restrictions prior to the issuance of environmental clearance as required by the provisions of this agreement)

Estimated Duration (days): 220

Estimated Completion Date: 10/09/2023

Initial Date Initial Date Utility

Attachment "D" Statement Covering Contract Work

(ROW–U–48) (ROW–U–48–1, if applicable)				
Construction Contract:				
Utility performing with their own forces (timesheets will be required at the time of billing).				
Utility will use outside forces to perform the adjustment, complete attached ROW-U-48 or ROW-U-48-1 (joint bid).				
Engineering Contract:				
Utility performing with their own forces (timesheets will be required at the time of billing).				
Utility will use consultant contract (continuing contract rate sheets or fee schedule will be required).				
TxDOT will procure utility consultant.				



STATEMENT COVERING UTILITY CONSTRUCTION CONTRACT WORK (AS APPEARING IN ESTIMATE)



		U-Number: N/A	Utility ID: U00012996
ROW CSJ Number: 0089-08-10		Number: 0089-08-10	District: Yoakum
Cou	County: Wharton		Highway No.: US 59
Fed	eral P	roject No.: F 2022(412)	
l Ti	m Bar	rker	, a duly authorized and qualified representative of
_		harton	, hereinafter referred to as Owner , am fully cognizant of the
fact	s and		ich will or may be done on a contract basis as it appears in the
		economical and/or expedient for Owner to contract to the necessary work on this project with its own force	this adjustment, or Owner is not adequately staffed or equipped es to the extent as indicated on the estimate.
		Procedure to be Use	ed in Contracting Work
	A.		pen advertising and contract is to be awarded to the lowest ity with the requirements and specifications for the work to be led to the State .
	В.	contractors and such contract is to be awarded to th	ring to a list of pre-qualified contractors or known qualified e lowest qualified bidder who submits a proposal in conformity or k to be performed. Associated bid tabulations will be provided to end below:
		 1. 2. 3. 4. 5. 	
	C.	for Owner and under which the lowest available cos	nuing contract under which certain work is regularly performed ts are developed. The existing continuing contract will be made lly acceptable to the Owner and the State . If only part of the ct, give detailed information by attachment hereto.
	D.	is attached to the estimate in order to obtain the cor	g requirements and therefore evidence in support of its proposal ncurrence of the State , and the Federal Highway Administration ction thereon (approval of the agreement shall be considered as
	E.	awarded by the State . In the best interest of both th the plans and specifications for this work in the gene in this area, so that the work can be coordinated with contract is to be awarded by the State to the lowest	n the other construction operations; and the construction qualified bidder who submits a proposal in conformity with the erformed. If this option is chosen, attach form ROW-U-48-1, the
Sigr	nature	2	Date
May	or/		
Title	5		

Attachment "E" Utility Joint Use Agreement – (ROW-U-JUA) and/or Utility Installation Request – (Form 1082)

Utility Joint Use Agreement (ROW–U–JUA)
Utility Installation Review/Permit Number: 20220705101734

Form ROW-U-35 (Rev. 10/20) Page 10

Attachment "F" Eligibility Ratio

Eligibility Ratio established: 64.30 %

\boxtimes	Non-interstate Highway (Calculations attached)
	Interstate Highway

ROW Utility Manual Chapter 8, Section 2

In developing the ratio, line length or number of poles is restricted to facilities located within the existing and proposed highway right of way. Facilities located outside the existing and proposed right of way limits will not be used in developing the ratio.

Please see example of eligibility ratio calculations below.

	In Easement (Eligible)	In Public ROW (Ineligible)
Plan Sheet or	Existing # of Poles	Existing # of Poles
Page#	or LF	or LF
1	0	0
2	84	22
3	90	385
4	238	96
Totals	412	503

Total Existing # of Poles or LF (Eligible)	412
Total Existing # of Poles or LF (Ineligible)	503
Total Existing # of Poles or LF	915
Total Existing # of Poles or LF (Eligible) divided by the Total Existing # of Poles or LF	45.03%

Eligibility Ratio Calculation Sheet

City of Wharton, A Texas Municipality

County: Wharton Hwy: US 59 From: SH 60

To: 0.26 Mi. N. of FM 102

ROW CSJ: 0089-08-104 CCSJ: 0089-08-100 Federal Project No: F 2022 (412) Utility Id No: U00012996

		In Public ROW
Plan Sheet or	In Easement (Eligible)	(Ineligible)
Page#	Existing LF	Existing LF
28	0	1115
29	804	366
30	1100	
31	1100	
32	1100	
33	1100	
34	1100	
35	1100	
36	132	523
37	0	1100
38	0	901
Totals	7536	4005
Total Existing LF (Eligible)		7536
Total Existing LF (Ineligible)	Total Existing LF (Ineligible)	
Total Existing LF		11541
Total Existing LF (Eligible)		
divided by the Total Existing	LF	65.30%

Attachment "G" Betterment Calculation and Estimate

Elective Betterment Ratio established: 10.72 % (Calculation attached and justification below)
Forced Betterment (Provide supporting documentation)
Not Applicable

Elective betterment justification statement:

The City of Wharton has elected to install a 16-inch waterline in place of the existing 12-inch water line from STA 11538+58 to STA 11643+47 to accommodate new infrastructure and future development in the area along US 59.

Betterment Ratio:

Construction Cost for 11,541 ft. of 16" Waterline \$1,794,839.13

Construction Cost for 1,481 ft. of 12" & 10,060 ft. of 16" Waterline \$1,602,403.88

Betterment Value (Upgrading 1481' of 12" to 16" Waterline) \$192,435.25

- % Betterment = Cost for 16" Waterline Cost for 12" Waterline

 Cost for 12" Waterline
- % Betterment = \$1,794,839 \$1,602,432 \$1,794,839
- % Betterment = 10.72%

Attachment "H" Proof of Property Interest

☑ Supporting documentation of compensable property interest that establishes reimbursement eligibility as referenced in Texas Transportation Code §203.092.
☐ Property interest documented through applicable affidavits and required attachments.
☐ ROW-U-Affidavit
☐ The roadway improvement project is designated as an Interstate Highway project;

THE STATE OF TEXAS
COUNTY OF WHARTON

KNOW ALL MEN BY THESE PRESENTS: DEED

DEED OF GIFT

10: 684 PM 554

THAT WE, LEONARD BOLTON OUTLAR, JR. AND MYRTIS SEALY OUTLAR, husband and wife, L. B. OUTLAR, JR. AS TRUSTEE FOR KIRKLAND BOLTON OUTLAR, AND L. B. OUTLAR, JR. AS TRUSTEE FOR PATRICIA OUTLAR LESLIE HYDE, ("GRANTORS") of the County Wharton, State of Texas, for and in consideration of the sum of ONE AND NO/100 (\$1.00) DOLLAR and with full donative intent, have given, granted and conveyed, and by these presents, do give, grant and convey into the CITY OF WHARTON, ("GRANTEE"), Wharton County, Texas, all those certain tracts or parcels of land, lying or being situated in Wharton County, Texas, to-wit:

TRACT ONE:

10.000 acre of land situated in the Alexander Jackson League, Abstract No. 34, Wharton County, Texas, and being a part of the original Lillie B. Outlar Tract (Volume 265, Page 249, of the Wharton County Deed Records), and being out of a 158.185 acres tract of land being described by metes and bounds on the attached Exhibit "A", said 10.000 acre tract of land being more particularly described by metes and bounds as follows:

BEGINNING at an iron rod set for the southwest corner of the Lillie B. Outlar Tract same being the northwest corner of the 710.0 Acre Rusk Estate Tract;

THENCE N. 17° 21' 18" E., with the West line of said Lillie B. Outlar Tract, 871.20 feet to an iron rod set for a corner;

THENCE S. 72° 29' 23' E., 500.00 feet to an iron rod set for a corner;

THENCE S. 17° 21' 18" W., 871.20 feet to an iron rod set for a corner, same being in the common line between the Outlar and Rusk Tracts;

THENCE N. 72° 29' 23" W., with the common Outlar and Rusk Tracts 500.00 feet to the Point and PLACE OF BEGINNING and containing 10.000 acres of land.

TRACT TWO:

An easement for the free and uninterrupted use, liberty and privilege and right-of-way of passing in and along a certain way across the remaining portion of the 158.185 acre of land, said right-of-way being 30 feet either side of a centerline, which centerline shall be parallel to and 250 feet from the South line of the 158.185 acre tract of land and the 710.1 acre Rusk Estate Tract of land, said right-of-way extending from U.S. Highway 59 to the 10.000 acre tract of land described as Tract One

Book : 684 Page : 554 File Number: 1985-000080

DEED

10: **684** PA # **555**

in this Deed of Gift. Grantee shall have free ingress, egress and regress by foot, automobile, other vehicles and in everyway as shall be convenient and necessary at all times and in all seasons in common with Grantors, Grantors' heirs, assigns and tenants, and shall hold such right-of-way in common with Grantors, Grantors' heirs, assigns and tenants.

Grantee shall construct along the entire length of the right-of-way, a 50 feet wide paved roadway in accordance with the specifications of the subdivision ordinances of the City of Wharton.

SUBJECT TO:

Easements, rights-of-way and prescriptive rights, whether of record or not; and all presently recorded instruments other than liens, affecting the property.

Further, as additional consideration for this transfer, GRANTORS have been given the right to take and use effluent and sludge from the sewer plant to be constructed upon Tract One, as agreed at a meeting of the City Council of the City of Wharton held April 22, 1985.

GRANTEE agrees to maintain all improvements placed upon the 10.0 acres aesthetically acceptable to GRANTOR and shall construct a solid fence around any storage area of sufficient height so that items stored are concealed from site along U. S. Highway 59.

However, there is not conveyed herein, but i t is specifically reserved under the GRANTORS and GRANTORS' successors in title all interest in minerals, royalties, bonuses and rentals, but GRANTORS do hereby agree that the surface of the above described tract of land, shall be restricted from the rights of ingress and egress over, upon or across said property for the purpose of exploring for (including, but not by way of limitation, seismics exploration) any such minerals and for drilling wells, mining or producing the same and for storing and removing when so This prohibition of ingress and egress shall mined or produced. include the right to make use of any of the surface of the land described above for mineral exploration, development, storage or production, including drilling of water wells and the erection of pipelines, storage tanks, slush pits, roads and other surface structures incidental or convenient to such mineral, exploration development, production, storage or removal.

DEED

684 pt 556 15 TO HAVE AND TO HOLD, the above described premises, together with all and singular, the rights and appurtences to the same in any manner belonging unto the said CITY OF WHARTON, its successors and assigns forever.

But it is distincly understood and agreed that this conveyance is made and accepted without covenant or warranty of any kind, either expressed or implied.

By acceptance of this conveyance, GRANTEE does agree that GRANTORS shall have a right of first refusal to repurchase the property from GRANTEE in the event that GRANTEE shall desire to sell the property to a third party. At the Time that GRANTEE has accepted an ofer from a third party for the purchase of the property, GRANTEE shall notify GRANTORS, or GRANTORS' successors in interest, of such offer and GRANTORS shall have thirty (30) days within which to match the terms of the offer received by GRANTEE or GRANTEE shall be entitled to proceed to sell the property to such third party. In the event that GRANTEE is unsuccessful in selling the property to such third party within ninety (90) days after the date that GRANTEE has sent notice to GRANTORS, this notification shall expire and upon any subsequent opportunities to sell the property, GRANTEE must once again notify the GRANTORS, and the right of GRANTORS to purchase the property shall be renewed.

WITNESS OUR HANDS THIS 6 DAY OF 5

Grantee's Address: 101 West Burleson St. Wharton, Texas 77488

LEONARD BOLTON OUTLAR,

L. B. OUTLAR, JR., FOR KIRKLAND BOLTON THUSTEE

L. B. OUTLAR JR., TRUSTEE FOR LESLIE PATRICIA OUTLAR HYDE

Book: 684 Page: 554 File Number: 1985-000080

Item-8.

DEED

70. 684 No 557

DONALD R. CARLSON, Mayor of the City of Wharton, does hereby accept the above conveyance in accordance with its terms and conditions.

onald R. Carlson

THE STATE OF TEXAS

COUNTY OF WHARTON

RUMENT, was acknowledged before me on this the 1985, by LEONARD BOLTON OUTLAR, JR. and day of

MYRTIS SEA

PUBLIC IN AND FOR THE STATE OF TEXAS

MY COMMISSION EXPIRES: 11-17-85

THE STATE OF TEXAS

COUNTY OF WHARTON

THIS INSTRUMENT, was acknowledged before me on this the of _____, 1985, by L. B. OUTLAR, JR., TRUSTEE, AND BEARD TLAR AND L. B. OUTLAR, JR. TRUSTEE, FOR _ day of FOR KIRKLAND

LESLIE PATRIC

NOTARY PUBLIC IN AND FOR THE

STATE OF TEXAS

TYPE OR PRINT NAME OF NOTARY MY COMMISSION EXPIRES: 11-17 85

THE STATE OF TEXAS

COUNTY OF WHARTON

THIS INSTRUMENT, was acknowledged before me on this the day of Antonian ity of Wharton. _, 1985, by DONALD R. CARLSON, Mayor of

the City of

NOTARY PUBLIC IN AND FOR THE

STATE OF TEXAS

MY COMMISSION EXPIRES: 93088

Book : 684 Page : 554 File Number: 1985-000080

- Page 128 -

DEED

684 PM 558

FILED FOR RECORD

CCT 1 1985

DELFIN MAREK

STATE OF TEXAS

COUNTY OF WHARTON

I hereby certify that this instrument was filed on the date and time stamped hereon by me and was duly recorded in the volume and page of the named records of Wharton County. Texas as stamped hereon by me on

OCT 3 1985

Deputy

STATE OF TEXAS

COUNTY OF WHARTON

§

Ş

224575

OFFICIAL RECORDS

VOL 461 PAGE 215

EASEMENT AGREEMENT

Grant of Utility Easement

1. That MICHAEL HINZE and wife, TERRY JO HINZE, 1519 South Caney Drive, Wharton, Wharton County, Texas 77488, hereinafter called Grantor, for the sum of \$1.00 and other valuable considerations, paid by CITY OF WHARTON, hereinafter called Grantee, do hereby grant, sell, and convey unto Grantee an easement and right-of-way upon and across the following described property of the Grantor:

A 15 foot wide utility easement, situated in the Alexander Timber League, Abstract No. 34, Wharton County, Texas, lying in and running through that certain called 1.50 acre tract of land conveyed from Eulalia Scott to W. C. Hinze, Jr. and wife, Rosemary Hinze in Deed dated June 3, 1977, recorded in Volume 480, Page 401, of the Wharton County Deed Records; said 15 foot wide utility easement being more particularly described by metes and bounds on the attached Exhibit "A" and incorporated by reference the same as if fully copied and set forth at length.

Character of Easement

2. The easement granted herein is an easement in gross.

Location of Easement

3. The easement and right-of-way hereby conveyed shall be fifteen (15) feet wide and more particularly described by metes and bounds on the attached Exhibit "A" and on the plat attached as Exhibit "B".

Purpose of Easement

4. The right-of-way, easement, rights, and privileges herein granted shall be used only for the purpose of City sewer, water, and other City utilities.

Duration of Easement

5. The easement, rights, and privileges herein granted shall be perpetual. Grantor hereby binds itself, its successors and assigns, and legal representatives, to warrant and forever defend the above described easement and rights unto Grantee, its successors, and assigns, against every person whomsoever lawfully

Utility Easement

C:\wp51\LAW-DOC\CITY\Easements\Hinze Michael & Terry Utility Easement.wpd

Page 1 of 4

- Page 130

claiming or to claim the same or any part thereof.

VOL 461 PAGE 216

Exclusiveness of Easement

6. The easement, rights, and privileges granted herein are exclusive, and Grantor covenants that it will not convey any other easement or conflicting rights within the area covered by this grant.

Secondary Easements

7. In addition to the easement, rights, and privileges herein conveyed, Grantee shall have the right to use so much of the surface of the hereinbefore-described property of Grantor as may be reasonably necessary to construct and install within the right-of-way granted hereby the facilities contemplated by this grant. During construction any fence moved shall be re-erected and upon the completion of such construction and installation, Grantee shall replace and restore all fences, walls, other structures which may have been relocated or removed during the construction period, and restore the surface.

Encroachments

8. Grantee shall have the right to cut and trim trees or shrubbery which may encroach upon the easement area herein conveyed, and Grantee shall dispose of all cuttings and trimmings by loading and hauling away from the premises.

Termination

9. The easement, rights, and privileges granted hereunder shall terminate when, or at such time, as the purposes hereof cease to exist, are abandoned by Grantee, or become impossible of performance.

Rights Reserved

10. Grantor shall retain, reserve, and continue to enjoy the use of the surface of such property for any and all purposes which do not interfere with and prevent the use by Grantee of the within easement.

Entire Agreement

11. This instrument contains the entire agreement between the parties relating to the rights herein granted and the obligations herein assumed. Any oral representations or modifications concerning this

Utility Easement

C:\wp51\LAW-DOC\CITY\Easements\Hinze Michael & Terry Utility Easement.wpd

Page 2 of 4

VOL 461 PAGE 217

instrument shall be of no force and effect excepting a subsequent modification in writing, signed by the party to be charged.

IN WITNESS WHEREOF, this instrument is executed this _______ day of March, 2002

Much Shi

TERRY HINZE

ACCEPTED by the City of Wharton, Texas, on this 28th day of March, 2002.

CITY OF WHARTON, TEXAS

BY:

Mayor

Acknowledgments

STATE OF TEXAS

Š

COUNTY OF WHARTON §



Notary Public, State of Texas

Utility Easement

C:\wp51\LAW-DOC\CITY\Easements\Hinze Michael & Terry Utility Easement.wpd

Page 3 of 4

- Page 13

Book : 461 Page : 215 File Number: 2002-000040

VOL 461 PAGE 218

STATE OF TEXAS

Ş

COUNTY OF WHARTON §

THIS INSTRUMENT was acknowledged before me on March <u>35</u>, 2002, Terry Jo Hinze.

SHERRYL S. HOUSEWORTH
NOTARY PUBLIC
STATE OF TEXAS
MY COMMISSION EXPIRES 6-24-2005

Notary Public, State of Texas

Utility Easement

C:\wp51\LAW-DOC\CITY\Easements\Hinze Michael & Terry Utility Easement.wpd

Page 4 of 4

n - Page

Book : 461 Page : 215 File Number: 2002-000040

ROBERT J. KOLACNY & ASSOC. LAND SURVEYORS

Item-8.

Registered Professional Land Surveyor - Registered Professional Engineer 140 S. Houston Street · Wharton, TX 77488 · (979) 532-8056 · Fax: (979) 532-0342

VOL 461 PAGE 219

Hinze to City of Wharton

A 15 FT. WIDE UTILITY EASEMENT, SITUATED IN THE ALEXANDER TIMBER LEAGUE, ABSTRACT NO. 34, WHARTON COUNTY, TEXAS, LYING IN AND RUNNING THROUGH THAT CERTAIN CALLED 1.50 AC. TRACT OF LAND CONVEYED FROM EULALIA SCOTT TO W.C. HINZE, JR. AND WIFE, ROSEMARY HINZE IN DEED DATED JUNE 3, 1977, RECORDED IN VOLUME 480, PAGE 401, OF THE WHARTON COUNTY DEED RECORDS; SAID 15 FT. WIDE UTILITY EASEMENT BEING MORE PARTICULARLY DESCRIBED BY METES AND BOUNDS AS FOLLOWS:

FOR REFERENCE begin at a 1-1/4 inch iron pipe called & found in the Northwest line of a called 35.40 Ac. tract of land conveyed to Johnnie Mae Edwards (Vol. 428, Pg. 578; D.R.) for the East corner of said 1.50 Ac. tract, same being the South corner of a called 1.04 Ac. tract of land conveyed to Maks Corp. Inc. (Vol. 325, Pg. 463; O.R.);

<u>THENCE</u> North 62 Deg. 37 Min. 30 Sec. West (Reference Bearing), with the common line between said 1.50 Ac. tract and said 1.04 Ac. tract, 18.79 ft. to a point for the EAST and <u>BEGINNING</u> corner hereof;

THENCE North 62 Deg. 37 Min. 30 Sec. West, continuing with the common line between said 1.50 Ac. tract and said 1.04 Ac. tract, 15.13 ft. to a point for the NORTH corner hereof;

THENCE South 19 Deg. 59 Min. 29 Sec. West, 167.95 ft. to an Interior corner hereof;

THENCE South 72 Deg. 23 Min. 25 Sec. West, 52.64 ft. to an interior corner hereof;

<u>THENCE</u> North 62 Deg. 36 Min. 35 Sec. West, parallel to and 15 ft. Northeast of the Southwest line of said 1.50 Ac. tract, 226.21 ft. to an **Interior corner** hereof;

<u>THENCE</u> North 45 Deg. 12 Min. 46 Sec. West, 48.92 ft. to a corner hereof in the Northwest line of said 1.50 Ac. tract, same being in the Southeast R.O.W. line of U.S. HIGHWAY NO. 59;

<u>THENCE</u> South 52 Deg. 36 Min. 18 Sec. West (called South 50 Deg. 20 Min. 13 Sec. West — Tx-Dot maps), with the common line between said HiGHWAY and said 1.50 Ac. tract, 32.75 ft. to a 1 inch iron pipe called & found for the West corner of said 1.50 Ac. tract, same being the **WEST corner** hereof;

THENCE South 62 Deg. 36 Min. 35 Sec. East (called South 62 Deg. 37 Min. 30 Sec. East), with the Southwest line of said 1.50 Ac. tract, 293.06 ft. to the SOUTH corner hereof; from which corner, a 1-½ inch iron pipe called & found for the South line of said 1.50 Ac. tract bears, South 62 Deg. 36 Min. 35 Sec. East, 71.71 ft.;

THENCE North 72 Deg. 23 Min. 25 Sec. East, 66.24 ft. to the Southeast corner hereof;

THENCE North 19 Deg. 59 Min. 29 Sec. East, 173.39 ft. to the PLACE OF BEGINNING of this 15 ft. Utility Easement.


NOTE: The common line between said 1.04 Ac. tract & said 1.50 Ac. tract which bears North 62 Deg. 37 Min. 30 Sec. West, is the reference bearing of record that this survey is based on.

I, Robert J. Kolacny, Registered Professional Land Surveyor No. 2320, do hereby certify that the foregoing Field Note Description correctly describes results of a Survey made under my supervision on the ground, January 15, 2002.



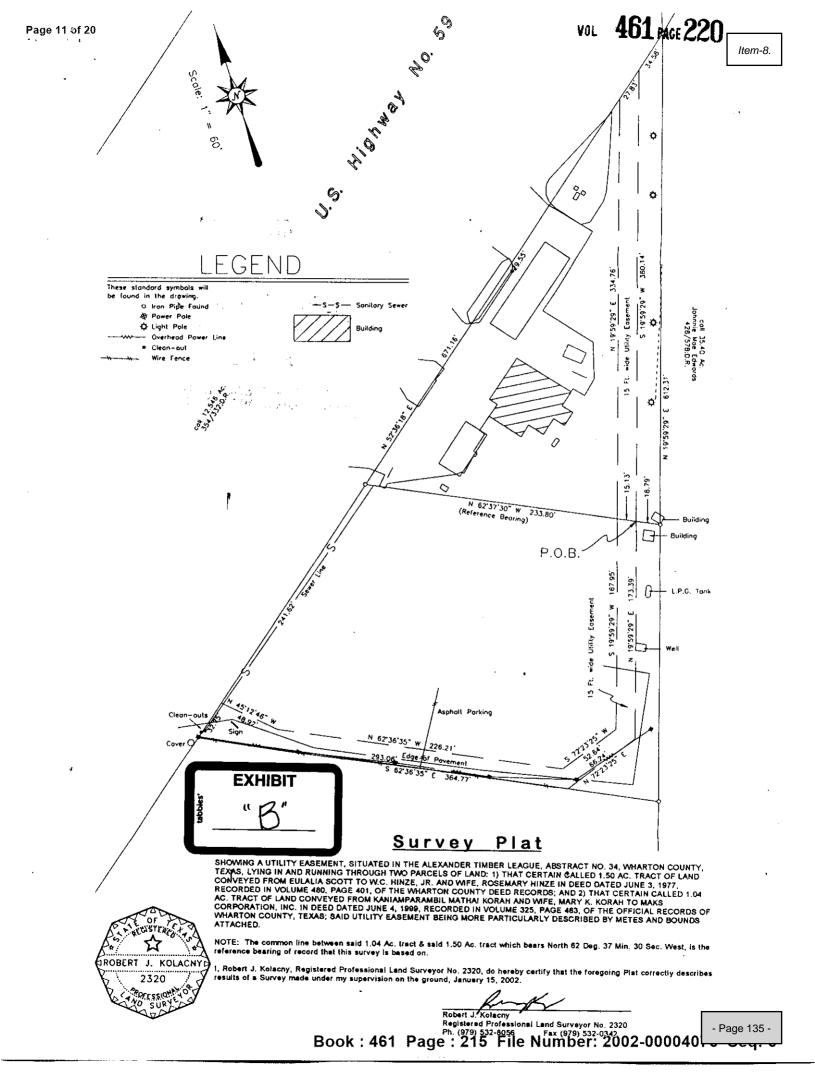
1

Robert J. Kolacny RPLS No. 2320



- Page 134 -

Book : 461 Page : 215 File Number: 2002-000040



VOL 461 PAGE 221

FILED FOR RECORD

JUN - 6 2002

SANDRA K. SANDERS COUNTY CLERK WHARTON CO. TEXAS

By Barbara Distract

00.91.69

City of Wharton
120 B. Canay
Wharton Dx 77488

STATE OF TEXAS

I hereby certify that this instrument was filed on the date and time stamped hereon by me and was duly recorded in the volume and page of the named records of Wharton County. Texas as stamped hereon by me on

JUN - 7 2002

STATE OF TEXAS

§

COUNTY OF WHARTON

226292

OFFICIAL RECORDS VOL 470 PAGE 121

EASEMENT AGREEMENT

Grant of Utility Easement

1. That the Wharton Industrial Foundation by and through Gordon Franklin, President, P.O. Box 710, Wharton, Wharton County, Texas 77488, hereinafter called Grantor, for the sum of \$1.00 and other valuable considerations, paid by CITY OF WHARTON, hereinafter called Grantee, do hereby grant, sell, and convey unto Grantee an easement and right-of-way upon and across the following described property of the Grantor:

Situated in the Alexander Jackson Timber League, Abstract No. 34, Wharton County, Texas, being out of two Tracts: 1) that certain called 9.126 acre tract of land conveyed from the M.G. and Lillie A. Johnson Foundation, Inc., to Wharton Industrial Foundation in deed dated July 16, 2001, recorded in Volume 420, Page 448 of the Official Records of Wharton County, Texas; and 2)That certain called 39.039 acre tract of land conveyed from Hugh Rust Hawes, III, and Sherrill Hawes Adams to the Wharton Industrial Foundation, Inc. in deed dated October 23, 2000, recorded in Volume 388, Page 247, of the Official Records of Wharton County, Texas.

Character of Easement

2. The easement granted herein is an easement in gross.

Location of Easement

3. The easement and right-of-way hereby conveyed shall be fifteen (15) feet wide and more particularly described by metes and bounds on the attached Exhibit "A".

Purpose of Easement

4. The right-of-way, easement, rights, and privileges herein granted shall be used only for the purpose of City sewer, water, and other City utilities.

Duration of Easement

5. The easement, rights, and privileges herein granted shall be perpetual. Grantor hereby binds

Easement Agreement
Page 1

Book: 470 Page: 121 File Number: 2002-000057

- Page 137 -

Item-8.

itself, its heirs, and legal representatives, to warrant and forever defend the above described easement and rights unto Grantee, its successors, and assigns, against every person whomsoever lawfully claiming or to claim the same or any part thereof.

Exclusiveness of Easement

6. The easement, rights, and privileges granted herein are exclusive, and Grantor covenants that it will not convey any other easement or conflicting rights within the area covered by this grant.

Secondary Easements

7. In addition to the easement, rights, and privileges herein conveyed, Grantee shall have the right to use so much of the surface of the hereinbefore-described property of Grantor as may be reasonably necessary to construct and install within the right-of-way granted hereby the facilities contemplated by this grant. During construction any fence moved shall be re-erected and upon the completion of such construction and installation, Grantee shall replace and restore all fences, walls, or other structures which may have been relocated or removed during the construction period, and Grantee shall pay Grantor reasonable compensation for such fences, walls, or structures which may not be replaceable, and for such vegetation, crops, or livestock as may have been damaged or destroyed during such construction.

Encroachments

8. Grantee shall have the right to cut and trim trees or shrubbery which may encroach upon the easement area herein conveyed, and Grantee shall dispose of all cuttings and trimmings by loading and hauling away from the premises.

Termination

9. The easement, rights, and privileges granted hereunder shall terminate when, or at such time, as the purposes hereof cease to exist, are abandoned by Grantee, or become impossible of performance.

Easement Agreement Page 2

Rights Reserved

VOL 470 PAGE 123

10. Grantor also retains, reserves, and shall continue to enjoy the use of the surface of such property for any and all purposes which do not interfere with and prevent the use by Grantee of the within easement.

Entire Agreement

11. This instrument contains the entire agreement between the parties relating to the rights herein granted and the obligations herein assumed. Any oral representations or modifications concerning this instrument shall be of no force and effect excepting a subsequent modification in writing, signed by the party to be charged.

IN WITNESS	WHEREOF, this	instrument is	s executed this	1344	day of
August		2002.			

WHARTON INDUSTRIAL FOUNDATION

BY:	- or Hault	
	GORDON FRANKLIN, PRESIDENT	_

ACCEPTED August	by the City of Wharto	n, Texas, on this	12th	day o	ıf
1					

CIPY OF WHARTON, TEXAS

BY:

GARLAND S. NOVOSAD

Mayor

Easement Agreement Page 3

Book: 470 Page: 121 File Number: 2002-000057

- Page 139 -

Acknowledgments

VOL 470 PAGE 124

STATE OF TEXAS

§

COUNTY OF WHARTON

THIS INSTRUMENT was acknowledged before me on hugust (, 2002, by Gordon Franklin, President, Wharton Industrial Foundation.

JACQUELINE R. WHEELER Notary Public, State of Texas My Commission Expires
May 05, 2004

> Easement Agreement Page 4

> > - Page 140 -

Book : 470 Page : 121 File Number: 2002-000057

Item-8.

ROBERT J. KOLACNY & ASSOC. LAND SURVEYORS

Registered Professional Land Surveyor - Registered Professional Engineer 140 S. Houston Street · Wharton, TX 77488 · (979) 532-8056 · Fax: (979) 532-0342

WHARTON INDUKTRIAL FNI, INC.

A 15 FT. WIDE EASEMENT, SITUATED IN THE WILLIAM KINCHELOE LEAGUE, ABSTRACT NO. 38, AND IN THE A. JACKSON TIMBER LEAGUE, ABSTRACT NO. 34, WHARTON COUNTY, TEXAS, BEING OFF THE SOUTH END OF TWO TRACTS OF LAND: 1) THAT CERTAIN CALLED 9.126 AC. TRACT OF LAND CONVEYED FROM THE M.G. AND LILLIÉ A. JOHNSON FOUNDATION, INC. TO THE WHARTON INDUSTRIAL FOUNDATION IN DEED DATED JULY 16, 2001, RECORDED IN VOLUME 420, PAGE 448, OF THE OFFICIAL RECORDS OF WHARTON COUNTY, TEXAS; AND 2) THAT CERTAIN CALLED 39.039 AC. TRACT OF LAND CONVEYED FROM HUGH RUST HAWES III, AND SHERRILL HAWES ADAMS TO THE WHARTON INDUSTRIAL FOUNDATION, INC. IN DEED DATED OCTOBER 23, 2000, RECORDED IN VOLUME 388, PAGE 247, OF THE OFFICIAL RECORDS OF WHARTON COUNTY, TEXAS; SAID 15 FT. WIDE EASEMENT BEING MORE PARTICULARLY DESCRIBED BY METES AND BOUNDS AS FOLLOWS:

FOR REFERENCE begin at a ½ inch iron rod called & found at the intersection of the West R.O.W. line of the Southern Pacific (G. H. & S. A.) Railroad and the North line of COUNTY ROAD NO. 222 (80 ft. wide), for the Southeast corner of Lot 2, of the City of Wharton - Peach Creek Subdivision (Slide 2061; Plat Cabinet 2);

THENCE North 70 Deg. 34 Min. 00 Sec. West (Reference Bearing), with the North line of said COUNTY ROAD NO. 222, at 586.00 ft. (call & meas.) pass a 5/8 inch iron rod capped #2320, set for the lower Southeast corner of Lot 1, of said Subdivision, same being the Southwest corner of said Lot 2, and in all, 646.35 ft. to a point for the Southwest corner of said Lot 1, same being the Southeast corner of said 39.039 Ac. tract, and the Southeast and BEGINNING corner hereof;

THENCE North 70 Deg. 34 Min. 00 Sec. West (Reference Bearing), continuing with the North line of said COUNTY ROAD NO. 222, 1016.16 ft. to a 1/2 inch iron rod called & found at the beginning of a Non-tangent curve to the right for a corner of said 39.039 Ac. tract, and a corner hereof;

THENCE continuing with the North line of said COUNTY ROAD NO. 222, same being with said Nontangent curve to the right whose radius is 80.05 ft., an arc length of 124.94 ft. (chord = North 24 Deg. 12 Min. 08 Sec. West, 112.64 ft.) to a ½ inch iron rod called & found in the East line of COUNTY ROAD NO. 231 (meas. 80 ft. wide), for the end of said Non-tangent curve, same being a corner of said 39.039 Ac. tract, and a corner hereof;

THENCE North 18 Deg. 36 Min. 16 Sec. East (called North 19 Deg. 24 Min. East), with the East line of said COUNTY ROAD NO. 231, 141.53 ft. (called 143.0 ft.) to a 1/2 inch iron rod called & found at the beginning of a Non-tangent curve to the left for a corner of said 39.039 Ac. tract, and a corner

THENCE continuing with the right-of-way of said COUNTY ROAD NO. 231, same being with said Non-tangent curve to the left whose radius is 80.80 ft., an arc length of 125.63 ft. (chord = North 25 Deg. 16 Min. 23 Sec. West, 113.35 ft.) to a 1/2 inch iron rod called & found for the Southwest corner of said 39.039 Ac. tract, same being the Southeast corner of said 9.126 Ac. tract, and a corner hereof:

THENCE North 70 Deg. 00 Min. 00 Sec. West (call & meas.) with the North line of said COUNTY ROAD NO. 231, 688.20 ft. (call & meas.) to a 5/8 inch iron rod capped #2320, set to replace the called iron rod which was destroyed, for the lower Southwest corner of said 9.126 Ac. tract, same being a corner of the turnout at U.S. HIGHWAY NO. 59, and the Southwest corner hereof;

THENCE North 07 Deg. 40 Min. 00 Sec. West (call & meas.), with the turnout, same being with the West line of said 9.126 Ac. tract, 16.94 ft. to the Northwest corner hereof;

THENCE South 70 Deg. 00 Min. 00 Sec. East, 695.91 ft. to the beginning of a Non-tangent curve to the right, and a corner hereof;

EXHIBIT

Book : 470 Page : 121 File Number: 2002-000057

- Page 141

<u>∱HENCE</u> with said Non-tangent curve to the right whose radius is 95.80 ft., an arc length of 49.06 ft. (chord = South 25 Deg. 21 Min. 50 Sec. East, 134.47 ft.) to the end of said curve for a corner hereof;

<u>THENCE</u> South 18 Deg. 36 Min. 16 Sec. West, 141.72 ft. to the beginning of a Non-tangent curve to the left, and a corner hereof;

<u>THENCE</u> with said Non-tangent curve to the left whose radius is 65.05 ft., an arc length of 105.72 ft. (chord = South 25 Deg. 50 Min. 25 Sec. East, 94.46 ft.) to the end of said curve for a corner hereof;

<u>THENCE</u> South 70 Deg. 34 Min. 00 Sec. East, 1010.16 ft. to the **Northeast corner** hereof in the common line between said 39.039 Ac. tract, and said Lot 1;

THENCE South 13 Deg. 17 Min. 37 Sec. West (call & meas.), with the common line between said 39.039 Ac. tract, and said Lot 1, 15.09 ft. to the <u>PLACE OF BEGINNING</u> of this 15 ft. wide Easement.

NOTE: The North line of said COUNTY ROAD NO. 222, which bears, North 70 Deg. 34 Min. 00 Sec. West, is the reference bearing of record that this survey is based on.

NOTE: A Plat accompanies this Metes & Bounds description.

I, Robert J. Kolacny, Registered Professional Land Surveyor No. 2320, do hereby certify that the foregoing Field Note Description correctly describes results of a Survey made under my supervision on the ground, June 5, 2002.



Robert J. Kolacny, RPLS No. 2320

- Page 142 -

VOL 470 PAGE 128

STATE OF TEXAS

OOUNTY OF WHARTON

I hereby certify that this instruction was fited on the
date and time stamped hereon by me and was duty
recorded in the volume and page of the named records
of Wharton County, Texas as stamped hereon by me on

AUG 1 9 2002

FILED FOR RECORD at 2:25 o'clock PM

AUG 1 6 2002

SANDRA K. SANDERS
COUNTY CLERK WHARTON CO. TEXAS
BY

PO \$21.00

City of Whaitere
120 E. Caney.
Wharton, 24
17488
Attn: Jackie

- Page 144 -

Book: 470 Page: 121 File Number: 2002-000057

STATE OF TEXAS

Ş

COUNTY OF WHARTON §

217602

OFFICIAL RECORDS

EASEMENT AGREEMENT

VOL. 426 PAGE 705

Grant of Utility Easement

1. That NBO FAMILY PARTNERSHIP by and through MYRTIS SEALY OUTLAR, MSO LIMITED by and through MYRTIS SEALY OUTLAR, and MYRTIS SEALY OUTLAR, Individually, 330 Bolton Place Road, Wharton, Wharton County, Texas 77488, hereinafter called Grantor, for the sum of \$1.00 and other valuable considerations, paid by CITY OF WHARTON, hereinafter called Grantee, do hereby grant, sell, and convey unto Grantee an easement and right-of-way upon and across the following described property of the Grantor:

Situated in the Alexander Jackson Timber League, Abstract No. 34, Wharton County, Texas, being out of two Tracts: 1) that certain called 102.75 acre tract of land referred to as **SECOND TRACT** conveyed from Lily B. Outlar to Lillian Ruth Conkling, et al in Deed dated May 19, 1955, recorded in Volume 279, Page 471, of the Wharton County Deed Records; and 2) that certain called 150 acre tract of land conveyed from Lily B. Outlar to Lillian Ruth Conkling, et al in Deed dated December 19, 1953, recorded in Volume 265, Page 249, of the Wharton County Deed Records.

Character of Easement

2. The easement granted herein is an easement in gross.

Location of Easement

3. The easement and right-of-way hereby conveyed shall be fifteen (15) feet wide and more particularly described by metes and bounds on the attached Exhibit "A".

Purpose of Easement

4. The right-of-way, easement, rights, and privileges herein granted shall be used only for the purpose of City sewer, water, and other City utilities.

Duration of Easement

5. The easement, rights, and privileges herein granted shall be perpetual. Grantor hereby binds

Easement Agreement

Page 1

- Page 145

Book : 426 Page : 705 File Number: 2001-000067

herself, her heirs, and legal representatives, to warrant and forever defend the above described easement and rights unto Grantee, its successors, and assigns, against every person whomsoever lawfully claiming or to claim the same or any part thereof.

Exclusiveness of Easement

6. The easement, rights, and privileges granted herein are exclusive, and Grantor covenants that she will not convey any other easement or conflicting rights within the area covered by this grant.

Secondary Easements

7. In addition to the easement, rights, and privileges herein conveyed, Grantee shall have the right to use so much of the surface of the hereinbefore-described property of Grantor as may be reasonably necessary to construct and install within the right-of-way granted hereby the facilities contemplated by this grant. During construction any fence moved shall be re-erected and upon the completion of such construction and installation, Grantee shall replace and restore all fences, walls, or other structures which may have been relocated or removed during the construction period, and Grantee shall pay Grantor reasonable compensation for such fences, walls, or structures which may not be replaceable, and for such vegetation, crops, or livestock as may have been damaged or destroyed during such construction.

Encroachments

8. Grantee shall have the right to cut and trim trees or shrubbery which may encroach upon the easement area herein conveyed, and Grantee shall dispose of all cuttings and trimmings by loading and hauling away from the premises.

Termination

9. The easement, rights, and privileges granted hereunder shall terminate when, or at such time, as the purposes hereof cease to exist, are abandoned by Grantee, or become impossible of performance.

Rights Reserved

10. Grantor also retains, reserves, and shall continue to enjoy the use of the surface of such property

Easement Agreement

Page 2

VOL 426 PAGE 70'7

for any and all purposes which do not interfere with and prevent the use by Grantee of the within easement.

Entire Agreement

11. This instrument contains the entire agreement between the parties relating to the rights herein granted and the obligations herein assumed. Any oral representations or modifications concerning this instrument shall be of no force and effect excepting a subsequent modification in writing, signed by the party to be charged.

IN WITNESS WHEREOF, this instrument is executed this _____ day of August, 2001.

NBO FAMILY PARTNERSHIP

BY: Yhytta . ()
MYRTIS S. OUTLAR,

Managing Partner

MSO LIMITED

MYRTIS S. OUTLAR,

General Partner

BY:

MYRTIS SEALY OUTLAR

ACCEPTED by the City of Wharton, Texas, on this ______ day of \text{September, 2001}{\text{Adgust, 2001}}

CITY OF WHARTON, TEXAS

BY: ______

JOEL D. WILLIAMS

Mayor

Easement Agreement

Page 3

Book : 426 Page : 705 File Number: 2001-000067

Page 147 -

Acknowledgments

VOL 426 PAGE 708

STATE OF TEXAS

Ş

COUNTY OF WHARTON

THIS INSTRUMENT was acknowledged before me on August 23rd, 2001, by MYRTIS SEALY OUTLAR.



CYNTHIA S. YOUNG
Notary Public
State of Texas
My Comm. Exp 05-24-2004

Notary Public, State of Texas

COUNTY OF WHARTON

THIS INSTRUMENT was acknowledged before me on August _______, 2001, by MYRTIS SEALY OUTLAR, as Managing Partner of NBO FAMILY PARTNERSHIP.



CYNTHIA S. YOUNG Notary Public State of Texas My Comm. Exp. 05-24-2004

Notary Public, State of Te

STATE OF TEXAS

COUNTY OF WHARTON



CYNTHIA S. YOUNG Notary Public State of Texas My Comm. Exp. 05-24-2004 Notary Public, State of Texas

Easement Agreement

Page 4

- Page 148

Book : 426 Page : 705 File Number: 2001-000067

ROBERT J. KOLACNY & ASSOC. LAND SURVEYORS

Item-8.

Registered Professional Land Surveyor - Registered Professional Engineer 140 S. Houston Street · Wharton, TX 77488 · (979) 532-8056 · Fax: (979) 532-0342 VOL 426 PAGE 709

Outlar to City of Wharton

A 2.148 AC. - 15 FT. WIDE EASEMENT, SITUATED IN THE ALEXANDER JACKSON TIMBER LEAGUE, ABSTRACT NO. 34, WHARTON COUNTY, TEXAS, BEING OUT OF TWO TRACTS: 1) THAT CERTAIN CALLED 102.75 AC. TRACT OF LAND REFERRED TO AS <u>SECOND TRACT</u> CONVEYED FROM LILY B. OUTLAR TO LILLIAN RUTH CONKLING, ETAL IN DEED DATED MAY 19, 1955, RECORDED IN VOLUME 279, PAGE 471, OF THE WHARTON COUNTY DEED RECORDS; AND 2) THAT CERTAIN CALLED 150 AC. TRACT OF LAND CONVEYED FROM LILY B. OUTLAR TO LILLIAN RUTH CONKLING, ETAL IN DEED DATED DECEMBER 19, 1953, RECORDED IN VOLUME 265, PAGE 249, OF THE WHARTON COUNTY DEED RECORDS; SAID 2.148 AC. - 15 FT. EASEMENT BEING MORE PARTICULARLY DESCRIBED BY METES AND BOUNDS AS FOLLOWS:

FOR REFERENCE begin at a 60d Nail (N=13,680,559.24', E=2,886,783.19') called & found in the root of a China Berry tree, at the intersection of the East Right-of-Way line of U.S. HIGHWAY NO. 59, and the South line of said 102.75 Ac. tract for the Northwest corner of a called 0.7966 Ac. tract of land conveyed to L.B. Outlar, Jr., etux (Vol. 674, Pg. 305; D.R.), same being Northeast corner of a called 33.867 Ac. PARCEL NO. 10, conveyed to the State of Texas (Vol. 358, Pg. 843; D.R.), and the Southeast corner of a called 51.174 Ac. PARCEL NO. 11, Part 2, conveyed to the State of Texas (Vol. 10, Pg. 226; County Court Minutes);

THENCE North 17 Deg. 22 Min. 34 Sec. East (call & meas.), with the East R.O.W. line of said HIGHWAY, same being with the East line of said 51.174 Ac. tract, 214.88 ft. to a 5/8 inch iron rod capped #2320 (N=13,680,764.29', E=2,886,847.36'), set for the Southwest and BEGINNING corner hereof;

THENCE North 17 Deg. 22 Min. 34 Sec. East (call & meas.), continuing with the East line of said 51.174 Ac. tract, at 15 ft. pass a fire hydrant that bears, North 72 Deg. 37 Min. 26 Sec. West, 6.4 ft., and in all, 3178.12 ft. to a Concrete Monument found for the South corner of a called 1.651 Ac. PARCEL NO. 11-B, conveyed to the State of Texas (Vol. 396, Pg. 281; D.R.), same being an angle point in the East R.O.W. line of said HIGHWAY, and an angle point hereof:

THENCE North 19 Deg. 17 Min. 07 Sec. East, 900.50 ft. (call & meas.) to a Concrete Monument found for a corner of said 1.651 Ac. tract, same being an angle point in the East R.O.W. line of said HIGHWAY, and an angle point hereof;

THENCE North 17 Deg. 22 Min. 34 Sec. East (call & meas.), with the East R.O.W. line of said HIGHWAY, 2084.71 ft. to a 5/8 inch iron rod capped #2320 (N=13,686,636.08', E=2,888,716.21'), set in a curve to the right for the North corner of said 1.651 Ac. tract, same being an angle of said HIGHWAY R.O.W., and an angle point hereof;

THENCE with said curve to the right, whose Radius is 2822.79 ft., and Central Angle is 07 Deg. 57 Min. 15 Sec., an Arc Distance of 391.88 ft. (Chord = North 29 Deg. 42 Min. 50 Sec. East, 391.57 ft.) to a 5/8 inch iron rod capped #2320 (N=13,686,978.12', E=2,888,910.27'), set at the intersection of the North line of said 150 Ac. tract, and the East R.O.W. of said HIGHWAY, same being in the South line of a called 60 Ac. tract of land conveyed to William Edwards (Vol. "N", Page 538; D.R.) for a corner of said 51.174 Ac. tract, same being the Northwest corner hereof;

THENCE South 72 Deg. 46 Min. 13 Sec. East (based off Highway maps), with the common line between said 150 Ac. tract, and said 60 Ac. tract, 15.64 ft. to a point in a curve to the left for the Northeast corner hereof;

THENCE with said curve to the left, whose Radius is 2807.79 ft., and Central Angle is 08 Deg. 01 Min. 21 Sec., an Arc Distance of 393.14 ft. (Chord = South 29 Deg. 48 Min. 13 Sec. West, 392.82 ft.) to an angle point hereof;

THENCE South 17 Deg. 22 Min. 34 Sec. West, 2083.86 ft. to an angle point hereof;

THENCE South 19 Deg. 17 Min. 07 Sec. West, 900.50 ft. to an angle point hereof;

THENCE South 17 Deg. 22 Min. 34 Sec. West, 3177.87 ft. to an angle point hereof;

THENCE North 72 Deg. 37 Min. 26 Sec. West, 15.00 ft. to the PLACE OF BEGINNING of this 2.148 Ac. - 15 Ft. Easement.

NOTE: Coordinates shown are Texas Coordinate System, NAD 83, South-Central Zone. Reference Mon. HGCSD 78 has published coordinates of N=13,675,487.77', E=2,891,709.01'. The Scale Factor applied is 0.9998590175. Distances reflect surface measurements, and the Scale Factor must be used to get grid distances. The bearings are based on Grid Azimuth, with the convergence = 01 Deg. 24 Min. 44 Sec. at the Southwest corner of this Easement.

NOTE: A Plat accompanies this Metes & Bounds description.

I, Robert J. Kolacny, Registered Professional Land Surveyor No. 2320, do hereby certify that the foregoing Fleld Note Description correctly describes results of a Survey made under my supervision on the ground, July 24, 2001.



Robert J. Kolacny, RPLS No. 2320



Book : 426 Page : 705 File Number: 2001-000067

- Page 149 -

217602

VOL 426 PAGE 710

FILED FOR RECORD at 3:50 o'clock P M

SEP 1 2 2001

SANDRA K. SANDERS
COUNTY CLERK, WHARTON CO. TEXAS
By Borling Doors

(8,12·0)

City of whater 120 E. Caney whater 2x 77488

STATE OF TEXAS COUNTY OF WHARTON
I hereby certify that this instrument was filed on the
date and time stamped hereon by me and was duly
recorded in the volume and page of the named records
of Wharton County. Texas as stamped hereon by me on

SEP 1 3 2001

Sandra K. Sanders
COUNTY CLERK Marton County, Texa
By

STATE OF TEXAS

Ş

COUNTY OF WHARTON 8

224576

OFFICIAL RECORDS
vol. 461 PAGE 222

EASEMENT AGREEMENT

Grant of Utility Easement

1. That EULALIA SCOTT, a widow, of <u>Route 2 Box 90C</u> East
Bernard, Wharton County, Texas, hereinafter called Grantor, for the sum of \$1.00, the installation of two waters taps, and other valuable considerations, paid by CITY OF WHARTON, hereinafter called Grantee, do hereby grant, sell, and convey unto Grantee an easement and right-of-way upon and across the following described property of the Grantor:

A 0.3334 acre - 15 foot wide easement, situated in the Alexander Jackson Timber League, Abstract No. 34, Wharton County, Texas, being out of that certain called 54 acre tract of land referred to as "Third Tract" conveyed from L. L. Duckett and J. J. Duckett to Eulalia Scott and husband, Emory Scott in Quitclaim Deed dated February 24, 1964, recorded in Volume 354, Page 434, of the Wharton County Deed Records; said 0.3334 acre - 15 foot easement being more particularly described by metes and bounds on the attached Exhibit "A" and incorporated by reference the same as if fully copied and set forth at length.

Character of Easement

2. The easement granted herein is an easement in gross.

Location of Easement

3. The easement and right-of-way hereby conveyed shall be fifteen (15) feet wide and more particularly described by metes and bounds on the attached Exhibit "A" and on the plat attached as Exhibit "B".

Purpose of Easement

4. The right-of-way, easement, rights, and privileges herein granted shall be used only for the purpose of City sewer, water, and other City utilities.

Duration of Easement

Page 1 of 3

- Page 151 -

Book : 461 Page : 222 File Number: 2002-000040

VOL 461 PAGE 223

5. The easement, rights, and privileges herein granted shall be perpetual. Grantor hereby binds herself, her heirs and legal representatives, to warrant and forever defend the above described easement and rights unto Grantee, its successors, and assigns, against every person whomsoever lawfully claiming or to claim the same or any part thereof.

Exclusiveness of Easement

6. The easement, rights, and privileges granted herein are exclusive, and Grantor covenants that she will not convey any other easement or conflicting rights within the area covered by this grant.

Secondary Easements

7. In addition to the easement, rights, and privileges herein conveyed, Grantee shall have the right to use so much of the surface of the hereinbefore-described property of Grantor as may be reasonably necessary to construct and install within the right-of-way granted hereby the facilities contemplated by this grant. During construction any fence moved shall be re-erected and upon the completion of such construction and installation, Grantee shall replace and restore all fences, walls, or other structures which may have been relocated or removed during the construction period.

Encroachments

8. Grantee shall have the right to cut and trim trees or shrubbery which may encroach upon the easement area herein conveyed, and Grantee shall dispose of all cuttings and trimmings by loading and hauling away from the premises.

Termination

9. The easement, rights, and privileges granted hereunder shall terminate when, or at such time, as the purposes hereof cease to exist, are abandoned by Grantee, or become impossible of performance.

Rights Reserved

10. Grantor shall retain, reserve, and continue to enjoy the use of the surface of such property for any and all purposes which do not interfere with and prevent the use by Grantee of the within easement.

Page 2 of 3

Entire Agreement

VOL 461 PAGE 224

11. This instrument contains the entire agreement between the parties relating to the rights herein granted and the obligations herein assumed. Any oral representations or modifications concerning this instrument shall be of no force and effect excepting a subsequent modification in writing, signed by the party to be charged.

IN WITNESS WHEREOF, this instrument is executed this 174h day of May, 2002.

Gulalia Scatt
EULALIA SCOTT

ACCEPTED by the City of Wharton, Texas, on this 28th day of May, 2002.

CITY OF WHARTON, TEXAS

BY:

GARLAND S. NOVOSAD

Mayor


Acknowledgment

STATE OF TEXAS

§

COUNTY OF WHARTON §

THIS INSTRUMENT was acknowledged before me on May _______, 2002, by EULALIA SCOTT.



Jacqueline R. Whuler rotary Public, State of Texas

Page 3 of 3

- Page 153 -

ROBERT J. KOLACNY & ASSOC. LAND SURVEYORS

Registered Professional Land Surveyor - Registered Professional Engineer 140 S. Houston Street · Wharton, TX 77488 · (979) 532-8056 · Fax: (979) 532-0342

VOL 461 PAGE 225

Scott to City of Wharton

A 0.3334 AC. - 15 FT. WIDE EASEMENT, SITUATED IN THE ALEXANDER JACKSON TIMBER LEAGUE, ABSTRACT NO. 34, WHARTON COUNTY, TEXAS, BEING OUT OF THAT CERTAIN CALLED 54 AC. TRACT OF LAND REFERRED TO AS "THIRD TRACT" CONVEYED FROM L.L. DUCKETT AND J.J. DUCKETT TO EULALIA SCOTT AND HUSBAND, EMORY SCOTT IN QUIT CLAIM DEED DATED FEBRUARY 24, 1964, RECORDED IN VOLUME 354, PAGE 434, OF THE WHARTON COUNTY DEED RECORDS; SAID 0.3334 AC. - 15 FT. EASEMENT BEING MORE PARTICULARLY DESCRIBED BY METES AND BOUNDS AS FOLLOWS:

BEGINNING begin at a 1 inch iron pipe (N=13,687,678.21', E=2,889,571.75') called & found in the Southeast Right-of-Way line of U.S. HIGHWAY NO. 59, same being in the Southeast line of a called 12.546 Ac. tract of land conveyed to the State of Texas for the West corner of a called 1.50 Ac. tract of land conveyed to W.C. Hinze, Jr., etux (Vol. 480, Pg. 401; D.R.), same being a corner of the remainder of said 54 Ac. tract, and the NORTH corner hereof;

THENCE South 64 Deg. 52 Min. 39 Sec. East, with the South line of said 1.50 Ac. tract, 16.58 ft. to a point for the EAST corner hereof;

THENCE South 50 Deg. 20 Min. 13 Sec. West, 155.94 ft. to the Point of Curvature of a curve to the left;

<u>THENCE</u> with said curve to the left whose radius is 2807.79 ft., an arc length of 811.30 ft. (Chord = South 42 Deg. 03 Min. 33 Sec. West, 808.48 ft.) to a point in the Southwest line of said 54 Ac. tract, same being in the Northeast line of a called 150 Ac. tract of land conveyed to Lillian Ruth Conkling (Vol. 265, Pg. 249; D.R.) for the **SOUTH corner** hereof;

THENCE North 72 Deg. 46 Min. 13 Sec. West, with the Northeast line of said 150 Ac. tract, 15.64 ft. to a 5/8 inch iron rod capped #2320 (N=13,686,976.12', E=2,888,910.27') set in the Southeast R.O.W. of said HIGHWAY, in a curve to the right, for a corner of said 54 Ac. tract, same being a corner of said 12.546 Ac. tract, and the WEST corner hereof;


THENCE with the Southeast R.O.W. of said HIGHWAY, same being with the Southeast line of said 12.546 Ac. tract, and with said curve to the right whose radius is 2822.79 ft., an arc length of 820.09 ft. (Chord = North 42 Deg. 00 Min. 51 Sec. East, 817.21 ft.) to a Concrete Monument found at the **Point of Tangency** hereof;

THENCE North 50 Deg. 20 Min. 13 Sec. East, continuing with the Southeast R.O.W. of said HIGHWAY, same being with the Southeast line of said 12.546 Ac. tract 148.88 ft. to the <u>PLACE OF BEGINNING</u> of this 0.3334 Ac. - 15 Ft. Easement.

NOTE: Coordinates shown are Texas Coordinate System, NAD 83, South-Central Zone. Reference Mon. HGCSD 78 has published coordinates of N=13,675,487.77', E=2,891,709.01'. The Scale Factor applied is 0.9998590175. Distances reflect surface measurements, and the Scale Factor must be used to get grid distances. The bearings are based on Grid Azimuth, with the convergence = 01 Deg. 25 Min. 00 Sec. at the North corner of this Easement.

NOTE: A Plat accompanies this Metes & Bounds description.

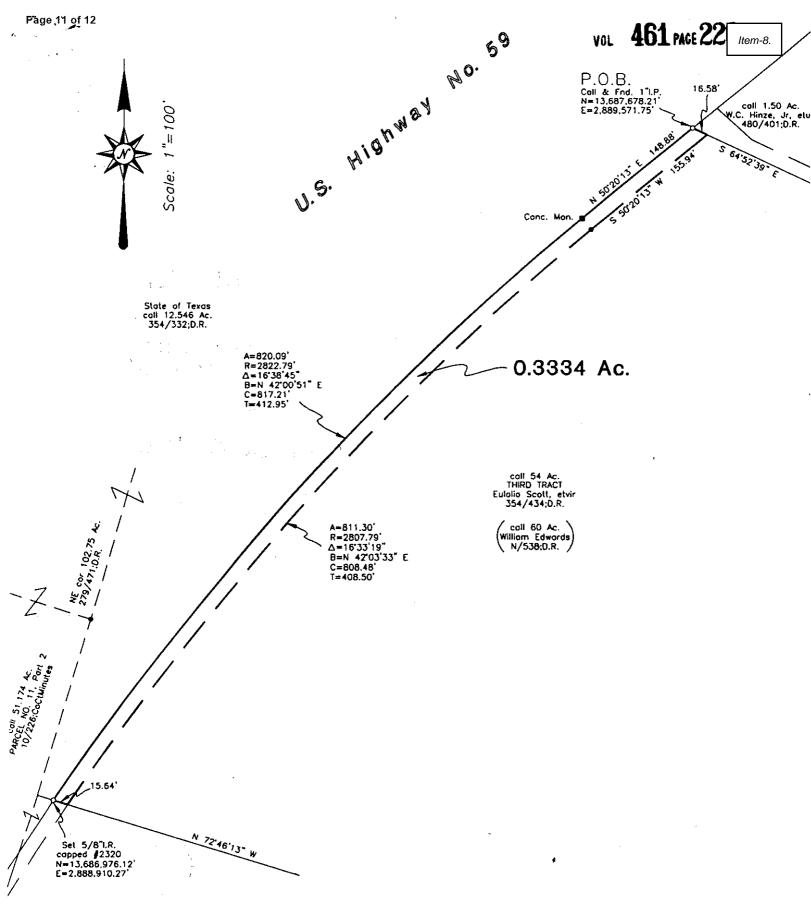
I, Robert J. Kolacny, Registered Professional Land Surveyor No. 2320, do hereby certify that the foregoing Field Note Description correctly describes results of a Survey made under my supervision on the ground, April 23, 2002.



Robert J. Kolacny, RPLS No. 2320

- Page 154 -

Book: 461 Page: 222 File Number: 2002-000040



coll 150 Ac. Lillian Ruth Conkling 265/249;D.R.

Survey Plat

SHOWING A 0.3334 AC. - 15 FT. WIDE EASEMENT, SITUATED IN THE ALEXANDER JACKSON TIMBER LEAGUE, ABSTRACT NO. 34, WHARTON COUNTY, TEXAS, BEING OUT OF THAT CERTAIN CALLED 54 AC. TRACT OF LAND REFERRED TO AS "THIRD TRACT" CONVEYED FROM L.L. DUCKETT AND J.J. DUCKETT TO <u>EULALIA SCOT</u>T AND <u>HUSBAND</u>, EMORY SCOTT IN QUIT CLAIM DEED DATED FEBRUARY 24, 1964, RECORDED IN VOLUME 354, PAGE 434, OF THE WHARTON COUNTY DEED RECORDS; SAID 0.3334 AC. - 15 FT. EASEMENT BEING MORE PARTICULARLY DESCRIBED BY METES AND BOUNDS ATTACHED.

NOTE: Coordinates shown are Texas Coordinate System, NAD 83, South-Central Zone. Reference Mon. HGCSD 78 has published coordinates of N=13,675,487.77', E=2,891,709.01'. The Scale Factor applied is 0.9998590175. Distances reflect surface measurements, and the Scale Factor must be used to get grid distances. The bearings are based on Grid Azimuth, with the convergence = 01 Deg. 25 Min. 00 Sec. at the North corner of this Easement.

I, Robert J. Kolacny, Registered Professional Land Surveyor No. 2320, do hereby certify that the foregoing Plat correctly describes results of a Survey made under my supervision on the ground, April 23, 2002.

ROBERT

J. KOLACNY

2320

Robert J. Kolacny

Registered Professional Land Surveyor No. 2320 Ph. (979) 532-8056 Fax (979) 532-0342

Book: 461 Page: 222 File Number: 2000040

- Page 155 -

FILED FOR RECORD at a o'clock P M

VOL 461 PAGE 227

JUN - 6 2002

SANDRA K. SANDERS
COUNTY CLERK WHARTON CO. TEXAS
By Soulieus Sustal

Pa'17.00 Cary of whater

STATE OF TEXAS

I hereby certify that this instrument was filled on the date and time stamped hereon by me and was duly recorded in the volume and page of the named records of Wharton County, Texas as stamped hereon by me on

JUN - 7 2002

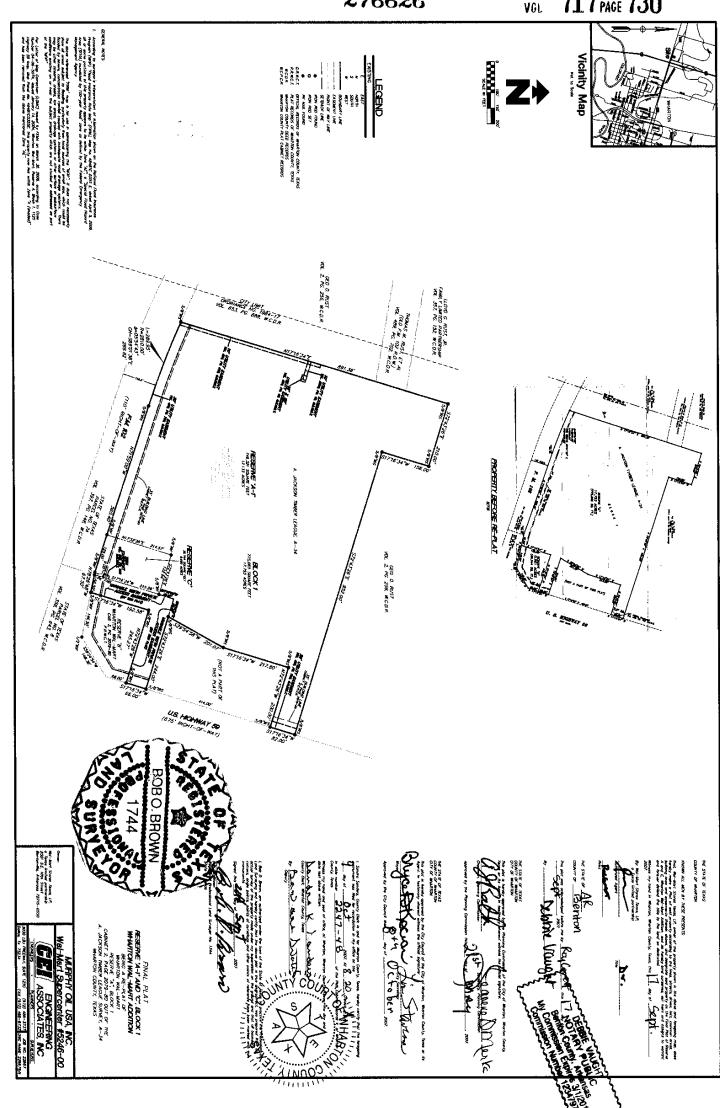
COUNTYPILIPIK WHATON COUNTY TEXAS

224576

276626

OFFICIAL RECORDS

VGL 717 PAGE 730



717 PAGE 731

FILED FOR RECORD at 8:20 o'clock ... A ... M

OCT - 9 2007

SANDRA K. SANDERS
COUNTY CLERK WHARTON CO. TEXAS
By

CG.111 º 6

City of whenton 120 E Come St Whanton 2, 17488

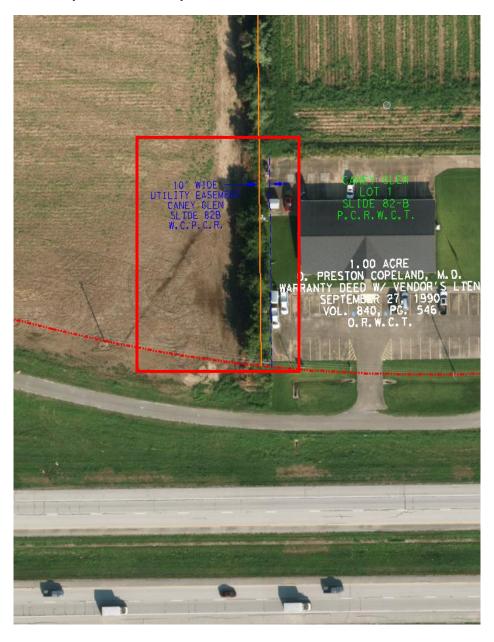
STATE OF TEXAS COUNTY OF WHARTON I, hereby certify that this instrument was filed on the date and time stamped hereon by me and was duly recorded in the volume and page of the named records of Wharton County, Texas as stamped hereon by me on

OCT 1 1 2007

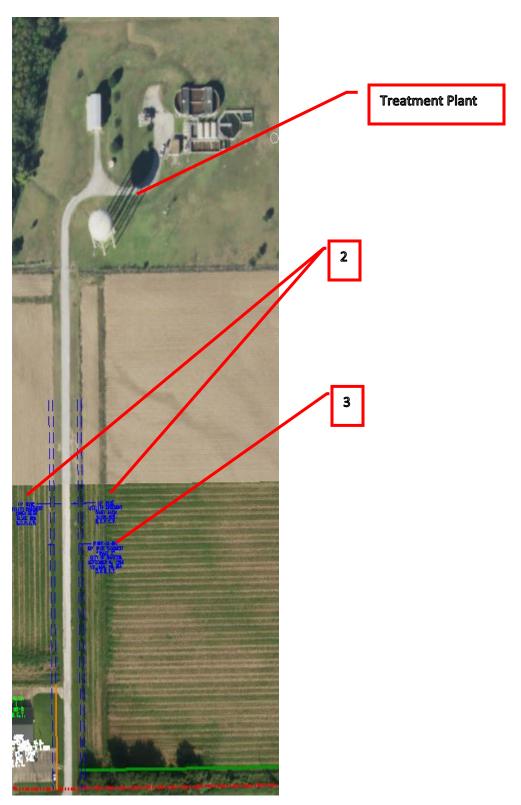
Sardu K. Sarder
COUNTY CLERK Whatton County, Texas
BY Deputy

US 59 Utility Relocation Project City of Wharton (COW) Easement Summaries

1. 10' Wide Utility Easement. Caney Glen Slide 82B W.C.P.C.R



- 2. 10' Wide Utility Easement. Caney Glen Slide 82B W.C.P.C.R
- 3. RIGHT-OF-WAY 60' WIDE EASEMENT "TRACT 2" CITY OF WHARTON SEPTEMBER 6, 1985 VOL. 684, PG. 554 D.R.W.C.T



Please see below for additional information regarding easements **2** and **3**:



4. 15' WIDE UTILTIY EASEMENT CITY OF WHARTON AUGUST 23, 2001 VOL. 426, PG. 705 O.R.C.C.T



5. 3.38 ACRES 60' WIDE RIGHT OF WAY EASEMENT WHARTON COUNTY, TEXAS JULY 30, 1971 VOL. 418, PG. 439 D.R.C.C.T




6. 0.3334 ACRE 15' WIDE EASEMENT CITY OF WHARTON MAY 17, 2002 VOL. 461, PG. 222 O.R.C.C.T



7. 15' WIDE UTILTIY EASEMENT CITY OF WHARTON MARCH 25, 2002 VOL. 461, PG. 215 O.R.C.C.T



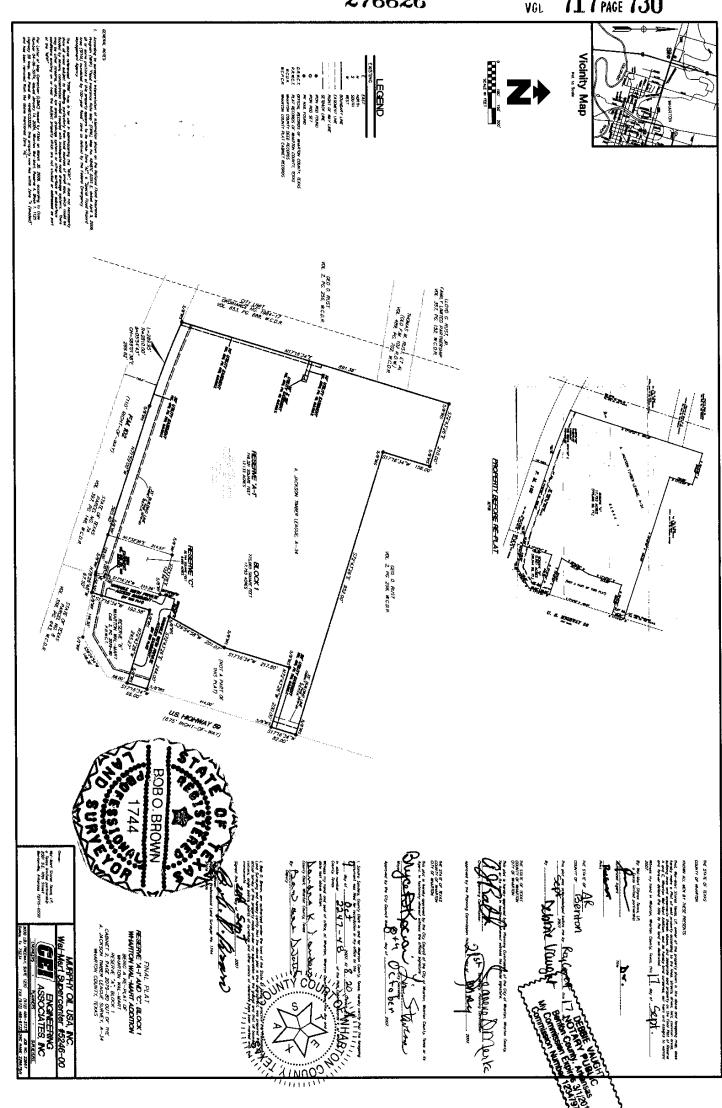
8. 15' WIDE UTILITY EASEMENT CITY OF WHARTON AUGUST 13, 2002 VOL. 470, PG. 121 O.R.C.C.T



276626

OFFICIAL RECORDS

VGL 717 PAGE 730



VGL 717 PAGE 731

FILED FOR RECORD at 8:20 o'clock ... A ... M

OCT - 9 2007

SANDRA K. SANDERS
COUNTY CLERK WHARTON CO. TEXAS
By

CG.111 º KS

City of wheaton 120 E Conney St Wranton 2, 77488 STATE OF TEXAS COUNTY OF WHARTON I, hereby certify that this instrument was filed on the date and time stamped hereon by me and was duly recorded in the volume and page of the named records of Wharton County, Texas as stamped hereon by me on

OCT 1 1 2007

Andu K. Sander
COUNTY CLERK Wharton County, Texas
BY Deputy

CITY OF WHARTON **RESOLUTION NO. 2023-XX**

A RESOLUTION OF THE WHARTON CITY COUNCIL APPROVING A UTILITY SERVICE AGREEMENT WITH THE TEXAS DEPARTMENT OF TRANSPORTATION (TXDOT) FOR UTILITY SERVICE RELOCATIONS ON US-59/FUTURE I-69 FOR REIMBURSEMENT OF COSTS AND AUTHORIZING THE MAYOR OF THE CITY OF WHARTON TO EXECUTE THE AGREEMENT.

- WHEREAS, The Wharton City Council wishes to authorize an Utility Service Agreement with TxDOT for reimbursement of costs for the relocation of utilities for the US-59/Future I-69 Project; and,
- WHEREAS, The Wharton City Council and TxDOT wishes to be bound by the terms and conditions as outlined in the agreement; and,
- WHEREAS, The Wharton City Council wishes to authorize the Mayor of the City of Wharton to execute all documents related to said agreement.

NOW, THEREFORE, BE IT RESOLVED BY THE CITY COUNCIL OF THE CITY OF **WHARTON, TEXAS** as follows:

- Section I. That the Wharton City Council hereby approves the Utility Service Agreement between the City of Wharton and TxDOT for reimbursement of costs for the relocation of utilities for the US-59/Future I-69 Project.
- That the City of Wharton and TxDOT are hereby bound by the terms and conditions Section II. as set forth in the agreement.
- Section III. The Wharton City Council hereby authorizes the Mayor to execute all documents related to said agreement.
- **Section IV.** That this resolution shall become effective immediately upon its passage.

Passed, Approved, and Adopted this 23rd day of January 2023.

By:			

CITY OF WHARTON, TEXAS

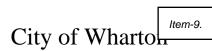
	By: TIM BARKER
	Mayor
ATTEST:	·
PAULA FAVORS	

City Secretary

City of Wharton 120 E. Caney Street Wharton, TX 77488

CITY COUNCIL COMMUNICATION

Meeting	1/23/2023	Agenda	Update of City of Wharton Grant Programs.
Date:		Item:	
Date: Attached is		Item: from Director	Update of City of Wharton Grant Programs. of Planning & Development, Gwyn Teves, providing
City Manage	er: Joseph R. Pace		Date: Thursday, January 19, 2023
Approval:	Joseph R. Face		
Mayor: Tim	Barker		





120 E. Caney Street ° Wharton, TX 77488 Phone (979) 532-2491° Fax (979) 532-0181

MEMORANDUM

Date: January 18, 2023

From: Gwyneth Teves, Director of Planning & Development

To: Honorable Mayor and City Councilmembers

Paul Webb, City Attorney

Subject: Status of City of Wharton Grant Projects Report No. 2023-1

Below, I have outlined a report on the status of the City of Wharton Grant Projects:

I. GRANT PROJECTS

Infrastructure/Construction:

1. 2021 TxCDBG DRP/MS – Downtown Sidewalk Improvements

City staff in conjunction with GrantWorks, Inc. and KSA Engineering submitted an application of up to \$350,000 for downtown sidewalk renovations/additions. Contract execution with Texas Department of Agriculture (TDA) has been completed. Construction pending design completion.

2. CDBG-DR – Infrastructure

Method of Distribution approved by GLO and HUD. City has received an award of \$1,650,172.00 for infrastructure projects related to Hurricane Harvey. A 2-year project extension request has been approved by the GLO and staff is waiting on a USACE permit determination to begin acquisition and construction.

3. 2019-2020 CDBG – South East Ave. Sanitary Sewer Repairs

City has received funding and has finalized agreement and completed kick-off meeting with Tx Dept. of Agriculture. Phase 1 of the project is being completed using CIPP (cast in place pipe) work. Phase 2 of the project will begin this spring with a possible addition to the scope due to still having funds available.

4. City of Wharton Flood Reduction Project – The Lower Colorado River Basin Phase I, Texas WHARTON FLOOD RISK MANAGEMENT PROJECT

The City of Wharton was notified that the Flood Reduction Project was funded in the early part of 2018.

Phase 2 currently under design at 35%. Cost Control Board (CCB) for Phase 2 funding will be completed tentatively Mid-February 2023.

Acquisitions for Phase 1 have been completed. City utility relocations have been completed. Phase 2 acquisitions are anticipated to be authorized to proceed late 2023 pending funding.

- Page 169 -

Phase 1 construction is currently out for solicitation with a site visit to occur late January.

5. TxDOT - Safe Routes to School

The City staff was notified of award for this project April 30, 2021. Kickoff meeting with TxDOT occurred June 29th. 100% design provided to TxDOT for review and property owners notified of the project. Project was let for construction at beginning of September and came in with a bid at \$664,041.50. Contracts are in the process of being completed through TxDot with the contractor and utilities are being coordinated for relocation. Pre-construction meeting pending.

6. 2023 TWDB Clean Water State Revolving Fund (CWSRF) – Mayfair/Linwood Waterline Replacement

The City has a history of high water loss and frequent leaks/outages in a number of areas that still have old 2" waterlines. These lines are also too small to provide any fire protection or allow the City to place fire hydrants in these older subdivisions. After completion of planning, environmental, and design the City intends to replace the 2" steel waterlines with 8" PVC waterlines improving water quality, reducing leaks/outages, and providing fire protection. Project Information Form submitted March 3, 2022.

7. 2023 TWDB Drinking Water State Revolving Fund (DWSRF) - Waste Water Treatment Plant 1 (WWTP 1) Replacement & Rehabilitation

Replacement and rehabilitation of components of WWTP 1 that have exceeded design service life to avoid possible eventual contamination of the Colorado River. Project Information Form submitted March 3, 2022.

8. 2022CDBG-MIT COG-MOD

City of Wharton was allotted \$4,360,800.00 through the HGAC Method of Distribution (MOD). City Council approved executing contract for Administration Services with MPACT Strategic Consulting and Engineering Services with Gunda/Ardurra Inc. in early November. Due to possible conflict of interest with the GLO, MPACT resigned and Ardurra assisted with completion of the application that was submitted January 9th.

Housing:

9. CDBG-DR – Buyouts/Acquisitions

Method of Distribution approved by GLO and HUD. City has received an award of \$1,693,784.00 for buyout/acquisition projects related to Hurricane Harvey. The guidelines have been approved by the GLO and no public comment was received during the required posting period. Due to lack of resolution of negotiations the acquisition is pending Eminent Domain Process with the City Attorney.

10. 2016 CDBG-DR – Housing Elevation/Reconstruction

Notification of \$2,000,000 funding was received February 4, 2019. 3 applications have been approved and are in home build selection phase. City issued notice of grant in utility billing, resulting in 12 new inquiries and a new total of 5 applicants, with 2 overall program applicant withdrawals. Construction completed on 2 homes May 2021 with 1 to begin December 2021. City staff received a 1-year extension on the grant funding in order to complete construction and allow any additional possible appl

Item-9.

to expend the funds. Applicants are still in processing, to date 3 homes have been completed.

Disaster Recovery (non-infrastructure or housing):

11. HMGP – Critical Facility Generators

The City received notification of award by TDEM 02/18/2020. Kick-off meeting conducted with TEDM on August 6th, 2020. Site preparation has been completed. Pending delivery of the Generators.

12. 2021 American Rescue Plan - Coronavirus State and Local Fiscal Recovery Funds

The City of Wharton has received all of their allocated funding. Public Management was contracted to administer the funds and required reporting. MyGov software has been installed and is being implemented as of August 15, 2022. WWTP #1 Coarse Screen was bid for construction and work began Fall 2022. The Downtown Master Plan has been awarded; contract is pending.

II. STUDIES:

13. TWDB - Internal Drainage Study and Drainage Improvements

Application submitted under the TWDB Flood Infrastructure Fund to study flood risks inside the City Limits and ETJ and move forward with the most critical projects in Phase 1. The application is being reviewed by TWDB and one RFI has been completed. The project was approved by TWDB on July 7th, 2021, for funding. City Council has procured Langford Community Management Services for Administration and Jones & Carter Engineering to complete the project. A kickoff meeting was held on March 10, 2022. Surveying for the project is currently underway.

III. OTHER PROJECTS & EVENTS:

14. FM 1301 Extension

Letting completed in early October 2022 and contracts with TxDOT are pending. Construction kick-off meeting to be scheduled and construction to start Spring 2023.

City of Wharton 120 E. Caney Street Wharton, TX 77488

CITY COUNCIL COMMUNICATION

Meeting	1/23/2023	Agenda	Update of City of Wharton on-going Projects.
Date:		Item:	
Date:	a copy of my memorandur	Item:	n update on the City of Wharton current projects as
City Manage	er: Joseph R. Pace		Date: Thursday, January 19, 2023
Approval:	Joseph R. Face		Date. Hidisaay, January 15, 2025
Mayor: Tim	Barker		



City of Wharton

120 E. Caney Street ° Wharton, TX 77488 Phone (979) 532-2491° Fax (979) 532-0181

MEMORANDUM

Date: January 10, 2023

From: Joseph R. Pace, City Manager

To: Honorable Mayor and City Councilmembers

City Attorney, Paul Webb

Subject: Status of City of Wharton Projects

Report No. 2022-12

Below, I have outlined a report on the status of the City of Wharton Projects:

FLOOD REDUCTION (LEVEE) PROJECT:

The U.S. Army Corp of Engineers (USACE) Lower Colorado River Phase I Report - City of Wharton Flood Prevention Project and Recommended report is located at the Wharton County Library and the office of the City of Wharton City Secretary for viewing or the report may be viewed on line at http://www.cityofwharton.com/information-a-notices/lcrb-feasibility-study. The Project Participation Agreement (PPA) has been executed. Phase I is currently out for solicitation and a site visit will be conducted late January. Phase II Acquisition is tentatively anticipated to be authorized by end of Fall 2023.

DRAINAGE:

1. Stavena Addition Drainage Project.

The design and construction plans are complete. The project is one of the construction projects to be constructed with the Texas Water Development Board (TWDB) Flood Infrastructure Fund Program.

2. Ahldag Ditch Improvement.

The project was approved by the City Council. The ditch improvements were proposed under the Texas General Land Office (GLO) Infrastructure Grant Program. The staff is currently working with an appraiser for ROW acquisition. The project is also listed as one of the construction projects to be completed with the Texas Water Development Board (TWDB) Flood Infrastructure Fund Program. Project has currently been delayed due to environmental concerns with USACE permitting for jurisdictional waters and we are pending a determination.

3. On-going Drainage and Maintenance Program.

The Public Works Department has continued working on cleaning residential drainage ditches that have experienced poor drainage.

4. Pecan Acres (Mahan, Kinkaid, Delmas) Drainage Project.

Installation of the drainage pipes was completed. The City Public Works Department will be regrading ditches to improve the drainage in the area. The project is listed as one of the construction projects to be completed with the Texas Water Development Board (TWDB) Flood Infrastructure Fund Program. The Public Works Department has also been looking at

this project to possibly complete in-house by City Crews.

WATER/SEWER IMPROVEMENTS:

1. On-going Water and Sewer Maintenance Program.

Water leaks and sewer failures are still being seen in the month of December.

2. Water Well and Water Plant Project - CR 222 (Halford).

Monthly progress meetings are being held. Well drilling complete and pump installation is pending electrical service connection by CenterPoint and delivery of the MCC Panel by E-Contractors. Ground storage tank construction complete. Plant construction still in progress.

STREET IMPROVEMENTS:

1. FM 1301 Extension and Overpass Project Progress Report.

TxDOT Yoakum District Office. has completed plan review and procurement for construction contractor. Construction kick off meeting to be completed early 2023 and construction to begin Spring 2023.

2. I-69 Project.

The City submitted the comments as approved by the City Council to TxDOT. TxDOT has informed the City that CivilCorp engineering has begun design and the City is involved in regular coordination meetings. City staff is coordinating with Quiddity Engineering on utility relocations of water and sewer lines along I-69 that will be impacted by the expansion. 3 easements will have to be acquired by City Staff to replace existing easements on US59 to relocate the existing sanitary sewer facilities. City Staff is working with TxDot and Quiddity to compose a reimbursement agreement to be brought to the City Council.

3. NanYa Exit Ramp Project.

TxDOT has been coordinating with NanYa and JM Eagle on the exit design. As of last coordination meeting the ramp has been implemented in the design with a turnaround under the FM 102 overpass to allow for easy access to the retail area on the alternate side of the Interstate.

City of Wharton 120 E. Caney Street Wharton, TX 77488

CITY COUNCIL COMMUNICATION

Meeting Date:	1/23/2023	Agenda Item:	Appointments, Resignations and Vacancies to the City of Wharton Boards, Commissions and Committees: A. Appointments. B. Resignations. C. Vacancies.		
	ou will find the list of post. There are still vacancies		ng on the various City Boards, Commissions and ed to be filled.		
Beautificati Resignation	on Commission.	the Mayor's	cutification Commission and Ms. Sheryl Joost to the Committee on People with Disabilities and Mr. sion.		
	Vacancies: 1. Building Standards Commission. 2. Plumbing and Mechanical Board.				
With Mr. Dimmick resigning from the Beautification Commission this leaves one vacant position. Ms. Fortenberry and Ms. Joost both have expressed their willingness to serve on this Commission.					
	er: Joseph R. Pace		Date: Thursday, January 19, 2023		
Approval:	Joseph R. Face				
Mayor: Tim	Barker				

CITY OF WHARTON BOARDS, COMMISSIONS AND COMMITTEES

WHARTON REGIONAL AIRPORT BOARD	TWO YEAR TERM	Reappointment
Jimmy Gardner	June 30, 2023	
Randy Rodriguez	June 30, 2023	
Bill Kingrey	June 30, 2023	
Larry David	June 30, 2024	
Jimmy Zissa	June 30, 2024	
Glenn Erdelt	June 30, 2024	
BEAUTIFICATION COMMISSION	TWO YEAR TERM	Reappointment
Nancy Mata	June 30, 2024	
Lucy Cruz Alanis	June 30, 2024	
Rachel Roberson	June 30, 2024	
Stephanie Konvicka	June 30, 2023	
Adraylle Watson	June 30, 2023	
Debbie Folks	June 30, 2023	
Kenneth Dimmick	June 30, 2023	
BUILDING STANDARDS COMMISSION	TWO YEAR TERM	Reappointment
Leonard Morales	June 30, 2023	
Burnell Neal	June 30, 2023	
Vacant	June 30, 2023	
Paul Shannon	June 30, 2023	
Vacant	June 30, 2024	
Howard Singleton	June 30, 2024	
Shaun Stockwell	June 30, 2024	
Claudia Velasquez, Building Official - ExOfficio		
Jeff Gubbels - Health Officer-ExOfficio		
Hector Hernandez-Fire Marshall-ExOfficio		
ELECTRICAL BOARD	TWO YEAR TERM	Reappointment
Councilmember Clifford Jackson	June 30, 2023	
Zac Henson	June 30, 2023	
Philip Hamlin	June 30, 2024	
Milton Barbee	June 30, 2024	
Hector Hernandez- Fire Marshal		
HOLIDAY LIGHT DECORATING CHAIRMAN	TWO YEAR TERM	Reappointment
Tim Barker	June 30, 2024	
MAYOR'S COMMITTEE ON PEOPLE WITH DISABILITIES	TWO YEAR TERM	Reappointment
Johnnie Gonzalez	June 30, 2024	

Faye Evans	June 30, 2024	
Rebekah Kirschke	June 30, 2024	
Adraylle Watson	June 30, 2023	
Marilyn Sebesta	June 30, 2023	
Sandy Wilkins	June 30, 2023	
Cheryl Lavergne	June 30, 2023	
Mayor Tim Barker- Ex Officio		
HEALTH OFFICER	TWO YEAR TERM	Reappointment
Dr. Jeff Gubbels, MD	June 30, 2024	
VETERINARIAN	TWO YEAR TERM	Reappointment
Dr. Cody Pohler, DVM	June 30, 2024	
MUNICIPAL COURT JUDGE	TWO YEAR TERM	Reappointment
Jared Cullar	June 30, 2023	
PLANNING COMMISSION	TWO YEAR TERM	Reappointment
Burnell Neal	June 30, 2023	
Rob Kolacny	June 30, 2023	
Michael Quinn	June 30, 2023	
Marshall Francis	June 30, 2024	
Adraylle Watson	June 30, 2024	
Michael Wootton	June 30, 2024	
Joel Williams	June 30, 2024	
PLUMBING AND MECHANICAL BOARD	TWO YEAR TERM	Reappointment
A. J. Rath	June 30, 2024	
Tom Faust	June 30, 2023	
Vacant	June 30, 2024	
Robert Sanchez	June 30, 2023	
Vacant	June 30, 2024	
Claudia Velasquez, Building Official - ExOfficio		
Public Works Director Anthony Arcidiacono- Ex Officio		
Mayor Tim Barker - Ex Officio		
WHARTON ECONOMIC DEVELOPMENT CORPORATION	TWO YEAR TERM	Reappointment
Michael Wootton	September 30, 2024	
Alice Heard Roberts	September 30, 2024	
Freddie Pekar	September 30, 2024	
Clifford Jackson (Councilmember)	September 30, 2024	
Russell Machann- (Councilmember)	September 30, 2023	
Andrew Armour	September 30, 2023	
Michael Roberson	September 30, 2023	

CITY COUNCIL COMMITTEES - Renew June 30th of Each Year

ANNEXATION COMMITTEE

Tim Barker

Russell Machann

Don Mueller

FINANCE COMMITTEE

Russell Machann

Larry Pittman

Tim Barker

HOUSING COMMITTEE

Terry Freese

Russell Machann

Clifford Jackson

INTERGOVERNMENTAL RELATIONS COMMITTEE

Terry Freese

Tim Barker

Larry Pittman

LEGISLATIVE COMMITTEE

Tim Barker

Larry Pittman

Steven Schneider

PUBLIC HEALTH COMMITTEE

Terry Freese

Larry Pittman

Russell Machann

PUBLIC SAFETY COMMITTEE

Larry Pittman

Terry Freese

Don Mueller

PUBLIC WORKS COMMITTEE

Terry Freese

Don Mueller

Clifford Jackson

TELECOMMUNICATIONS COMMITTEE

Clifford Jackson

Terry Freese

Don Mueller

WHARTON ECONOMIC DEVELOPMENT CORP BOARD OF DIRECTORS SELECTION COMMITTEE

Tim Barker

Steven Schneider

Clifford Jackson

ECONOMIC DEVELOPMENT COMITTEE

Tim Barker

Clifford Jackson

Russell Machann

PARKS AND RECREATION COMMITTEE

Steven Schneider

Russell Machann

Terry Freese



City of Wharton

120 E. Caney Street ° Wharton, TX 77488 Phone (979) 532-2491 °(979) 532-0181 FAX

Date: January 17, 2023

From: Claudia Velasquez, Building Official

To: Mayor's Committee on People with Disabilities

Subject: Resignation of Member

Commission Member Sandy Wilkins has advised she will be resigning her term on the Mayor's Committee on People with Disabilities effective January 2023.

If you have any questions, please contact me at City Hall (979) 532-4811, Ext. 232.



City of Wharton

120 E. Caney Street ° Wharton, TX 77488 Phone (979) 532-2491 °(979) 532-0181 FAX

Date: January 17, 2023

From: Claudia Velasquez, Building Official

To: Beautification Commission

Subject: Resignation of Member

Commission Member Kenneth Dimmick has advised he will be resigning his term on the Beautification Commission effective January 2023.

If you have any questions, please contact me at City Hall (979) 532-4811, Ext. 232.



120 E. Caney • Wharton, TX 77488 Phone (979) 532-2491 • Fax (979) 532-0181

MEMORANDUM

DATE: January 17, 2023

FROM: Mr. Adraylle Watson, Beautification Commission Chairperson

TO: Joseph Pace, City Manager

City of Wharton Council Members

SUBJECT: Appointment to vacant position

Ms. Barbie Fortenberry, Activities Coordinator at Just Do It Now, and Ms. Sheryl Joost have expressed their interest in filling the vacant position on the Beautification Commission.

If you should have any questions, please contact me at 979-532-4675. Thank You.

City of Wharton 120 E. Caney Street Wharton, TX 77488

CITY COUNCIL COMMUNICATION

Meeting	1/23/2023	Agenda	City Council Boards, Commissions and Committee
Date:		Item:	Reports:
			A. Economic Development Committee
			meeting held January 9, 2023.
Attached yo	ou will find the reports fron	n the above-n	nentioned Committee.
City Manage	er: Joseph R. Pace		Date: Thursday, January 19, 2023
Approval:	Joseph L. face		, , ,
Mayor: Tim	Rarker		
iviayul. Hilli	שמוגכו		



120 E. Caney Street ° Wharton, TX 77488 Phone (979) 532-2491° Fax (979) 532-0181

MEMORANDUM

Date: January 10, 2023

From: City Council Economic Development Committee

To: Mayor & City Council

Subject: Report/Recommendations from the meeting held January 9, 2023

At the January 9, 2023, City Council Economic Development Committee Meeting, the Committee met and discussed the following items:

1. Review & Consider: Minutes from the meetings held May 4, 2019, and May 5, 2019.

2. Review & Consider: Resolution- A resolution of the Wharton City Council approving a contract for services to complete the Downtown Master Plan funded through the City of Wharton American Rescue Plan Act – Federal Coronavirus Local Fiscal Recovery Fund (ARPA-CLFR), TX1666 and authorizing the Mayor of the City of Wharton to execute all documents related to said contract and setting an effective date. The Committee voted to recommend this

item to the City Council for consideration.

Adjournment.

City of Wharton 120 E. Caney Street Wharton, TX 77488

CITY COUNCIL COMMUNICATION

	1	T	
Meeting	1/23/2023	Agenda	City Manager's Reports:
Date:		Item:	A. City Secretary/Personnel.
			B. Code Enforcement.
			C. Community Services Department/Civic Center.
			D. Emergency Management.
			E. E. M. S. Department.
			F. Facilities Maintenance Department/Wharton
			Municipal Pool.
			G. Fire Department.
			H. Fire Marshal.
			I. Legal Department.
			J. Municipal Court.
			K. Police Department.
			L. Public Works Department.
			M. Water/Sewer Department.
			N. Weedy Lots/Sign Ordinance.
			O. Wharton Regional Airport.
			5 1
City A A	aw Jaconh D. Dana		Date: Thursday, January 10, 2022
	er: Joseph R. Pace		Date: Thursday, January 19, 2023
Approval:	Joseph R. face		
Mayor: Tim	Barker		



120 E. Caney Street ° Wharton, TX 77488 Phone (979) 532-2491° Fax (979) 532-0181

MEMORANDUM

Date: December 31, 2022

From: Paula Favors, TRMC, City Secretary

To: Joseph R. Pace, City Manager

Subject: November 2022 Monthly Personnel Report

HIRED

Robert Lister was hired as a full time Patrol Sergeant in the month of November 2022. Gregg Flores was hired as a full time Equipment Operator in the month of November 2022. Anthony Ephran was hired as a full time Utility Maintenance Worker I in the month of November 2022.

PROMOTION

There were no promotions in the month of November 2022.

TERMINATION

There were no separations from employment in the month of November 2022.

INCREASE IN WAGES

There were no increases in wages in the month of November 2022.

If you have any questions, please contact me at City Hall. Thank you.



120 E. Caney Street ° Wharton, TX 77488 Phone (979) 532-2491° Fax (979) 532-0181

MEMORANDUM

Date: December 31, 2022

From: Paula Favors, TRMC, City Secretary

To: Joseph R. Pace, City Manager

Subject: December 2022 Monthly Personnel Report

HIRED

David Hunter was hired as a full time Police Detective in the month of December 2022. Nathan Vogt was hired as a full time Code Enforcement Officer in the month of December 2022.

PROMOTION

There were no promotions in the month of December 2022.

TERMINATION

Ronald Bollom retired from employment in the month of December 2022. Jimmy Nickloyn retired from employment in the month of December 2022.

INCREASE IN WAGES

There were no increases in wages in the month of December 2022.

If you have any questions, please contact me at City Hall. Thank you.



120 E. Caney Street ° Wharton, TX 77488 Phone (979) 532-2491 °(979) 532-0181 FAX

Date: November 18, 2022

From: Ronnie Bollom, Building Official

To: Joseph R. Pace, City Manager

Subject: Permit Report for November 2022

Please see the following for your review; Project Valuation and Fee Report from the Permitting/Code Enforcement Department for the month of November 2022.

If you should have any questions, please contact me at City Hall at 979-532-2491. Thank you.

11/18/2022 1:38 PM

PROJECT VALUATION AND FEE REPORT

PROJECTS: 0 -ZZZZZZZZZZ

PROJECT ISSUE DATE NAME

APPLIED DATES: 11/01/2022 THRU 11/18/2022

ISSUED DATES: 0/00/0000 THRU 99/99/9999 USE SEGMENT DATES

STATUS: ALL

EXPIRE DATES: 0/00/0000 THRU 99/99/9999

LOCATION CONTRACTOR DESCRIPTION

Item-13.

PROJ TYPE

PAGE: 1

SEGMENT	SEGMENT DT	DESCRIPTION	BUILDING CODE	SEG. CONT.	VALUATION	FEE
2200914	11/01/2022	CHAPEL CREEK INVESTMENTS LL	1113 COLLEGE	EA BETTER	NEW ELECT. FOR 3-STORY RESI	BLD-EC
BLD-EC	11/01/2022	BUILDING (E) COMMERCIAL	300 - BUILDING-ELECTRICAL	EA BETTER	15,000.00	0.00
2200915	11/02/2022	JETSTREAM COMMUNITIES LLC	2601 N RICHMOND	PA1 QUALIT	PLUMBING FOR RECREATION BLD	PLB
PLB	11/02/2022	PLUMBING PERMIT	900 - PLUMBING PERMITS	PA1 QUALIT	0.00	200.00
2200917	11/02/2022	ONDRUCH, DUANE	1617 CRESTMONT	BJESUS E	91LNFT REPLACE PRIVACY FENC	BPR
BPR	11/02/2022	BUILDING RESID. PERMIT	436 - NONRESIDENTIAL ADDITI	BJESUS E	0.00	27.30
2200918			401 N RUSK			
BPR	11/03/2022	BUILDING RESID. PERMIT	439 - ROOFING	BEXUMA	0.00	25.00
2200919			1113 COLLEGE			BPC
PLB	11/03/2022	PLUMBING PERMIT	350 - FIRE ALARM SYSTEMS	FAMER FIRE	0.00	0.00
2200920	11/03/2022	WHARTON ISD - STADIUM	1625 E BOLING HWY	STHE SIGN	WALL SIGN	SIG
SIG	11/03/2022	SIGN PERMIT	330 - SIGNS	STHE SIGN	1,670.00	46.25
2200921	11/03/2022	WHARTON ISD - STADIUM	1625 E BOLING HWY	STHE SIGN	ELECTRICAL FOR WALL SIGN	BLD-EC
BLD-EC	11/03/2022	BUILDING (E) COMMERCIAL	300 - BUILDING-ELECTRICAL	STHE SIGN	2,500.00	40.50
			122 KINKAID			BPR
BPR	11/03/2022	BUILDING RESID. PERMIT	500 - RESIDENTIAL SOLAR PHO	STITAN SOL	0.00	437.50
2200923	11/04/2022	RICO, LAURA	614 SPEED	PB & C	GAS TEST	PLB
PLB	11/04/2022	PLUMBING PERMIT	900 - PLUMBING PERMITS	PB & C	0.00	35.00
2200924	11/04/2022	SENF, ROBERT	417 TENNIE	BPRIORITYR	REROOF W/30YR SHINGLES	BPR
BPR	11/04/2022	BUILDING RESID. PERMIT	439 - ROOFING	BPRIORITYR	0.00	32.50
2200925	11/07/2022	SINGLETON, HOWARD H	314 N RESIDENT	MELDRIDGE	1&2 TON MINI-SPLIT SYS.	MEC
MEC	11/07/2022	MECHANICAL PERMIT	800 - MECHANICAL PERMITS	MELDRIDGE	17,477.64	140.00
2200926	11/07/2022	PABLO & ORELIA GALVAN	523 BRIETLING	OWNER	WEEDY LOT	MOW
MOW	11/07/2022	MOWING		OWNER	0.00	0.00
2200927	11/07/2022	BAIRD, RUSSELL	313 W MILAM	BSAM CORTE	INTERIOR/EXTERIOR REMODEL	BPC
BPC	11/07/2022	BUILDING COMM. PERMIT	435A - COMMERCIAL REMODELS	BSAM CORTE	20,000.00	163.00
2200929	11/08/2022	ROGERS, LARRY	1305 WESTGATE	OWNER	PLACE A 16 FT BY 12 FT STOR	DEV
DEV	11/08/2022	DEVELOPMENT PERMIT	DEV - DEVELOPMENT PERMIT	OWNER	0.00	50.00
2200930	11/08/2022	SZYMKOWSKI, JACEK	506 FRANKIE	EH&M ELEC	200AMP SERVICE+SWITCH GENER	BLD-ER
BLD-ER	11/08/2022	BUILDING (E) RESIDENTIAL	300 - BUILDING-ELECTRICAL	EH&M ELEC	3,500.00	35.00
2200931	11/08/2022	SIMS, BERNARD	2727 NELGA	PAFTER HRS	REPLACE SMALL SEC OF SEWER	PLB
PLB	11/08/2022	PLUMBING PERMIT	900 - PLUMBING PERMITS	PAFTER HRS	0.00	35.00

11/18/2022 1:38 PM

PROJECT VALUATION AND FEE REPORT PAGE: 2 PROJECTS: 0 -ZZZZZZZZZZ

APPLIED DATES: 11/01/2022 THRU 11/18/2022

ISSUED DATES: 0/00/0000 THRU 99/99/9999 USE SEGMENT DATES

EXPIRE DATES: 0/00/0000 THRU 99/99/9999

STATUS: ALL

PROJECT SEGMENT	ISSUE DATE SEGMENT DT	NAME DESCRIPTION	LOCATION BUILDING CODE	CONTRACTOR SEG. CONT.	DESCRIPTION VALUATION	PROJ '	TYPE FEE
2200932 MOW	11/08/2022 11/08/2022	SORIA, NANCY MOWING	213 LINCOLN	OWNER OWNER	WEEDY LOT 0.00	MOW	0.00
2200933 BLD-ER		GUEVARA, OBDULIA BUILDING (E) RESIDENTIAL	502 E AHLDAG 300 - BUILDING-ELECTRICAL		ELECTRICAL PORCH/REPAIR 0.00	BLD-E	R 0.00
2200934 MOW	11/08/2022 11/08/2022	COVARRUBIAS, RICARDO MOWING	206 W FIRST	OWNER OWNER	WEEDY LOT 0.00	MOW	0.00
2200935 MOW	11/08/2022 11/08/2022	CHRISTINE FRANKS TRUST	602 KOEHL	OWNER OWNER	WEEDTY LOT 0.00	MOW	0.00
2200936 MOW	11/08/2022 11/08/2022	SULAK, ANTHONY MOWING	533 N RICHMOND	OWNER OWNER	WEEDY LOT 0.00	MOW	0.00
2200938 MOW	11/09/2022 11/09/2022	ELIZONDO, WILLIAM E & ART	542 E ELM	OWNER OWNER	WEEDY LOT 0.00	MOW	0.00
2200939 MOW	11/09/2022 11/09/2022	MICHAEL T WELLS ETUX THERES MOWING	3611 FAIRWAY	OWNER OWNER	WEEDY LOT 0.00	MOW	0.00
2200940 BLD-ER			1205 CRESTMONT 300 - BUILDING-ELECTRICAL		REPAIR OUTLETS/METER CAN		R 0.00
2200941 PLB		VANALSTINE, ZOE PLUMBING PERMIT	1808 LINWOOD 900 - PLUMBING PERMITS	PARS PARS	REPAIR SEWER LINE 0.00	PLB	5.00
2200942 PLB		VANALSTINE, TIM PLUMBING PERMIT	1808 LINWOOD 900 - PLUMBING PERMITS	PARS PARS	REPLACE 20 FT OUTDOOR SEWER 0.00		5.00
2200944 PLB		OVALLE, ABEL & PATSY PLUMBING PERMIT			INSTALL NEW DRAIN LINES 0.00	PLB	0.00
			1305 WESTGATE 329 - STRUCTURES OTHER THAN			BPR 4:	
		·	2807 JR COLLEGE BLVD 900 - PLUMBING PERMITS			PLB	
			506 FRANKIE 900 - PLUMBING PERMITS			PLB	
			2511 N RICHMOND 300 - BUILDING-ELECTRICAL				R 5.00
			1601 JOHN KNOX 1/2 900 - PLUMBING PERMITS				5.00

Item-13.

11/18/2022 1:38 PM

PROJECT VALUATION AND FEE REPORT

PROJECTS: 0 -ZZZZZZZZZZ

PROJECT ISSUE DATE NAME

APPLIED DATES: 11/01/2022 THRU 11/18/2022

EXPIRE DATES: 0/00/0000 THRU 99/99/9999

STATUS: ALL

Item-13. ISSUED DATES: 0/00/0000 THRU 99/99/9999 USE SEGMENT DATES

LOCATION CONTRACTOR DESCRIPTION

PROJ TYPE

PAGE: 3

SEGMENT	SEGMENT DT	DESCRIPTION	BUILDING CODE	SEG. CONT.	VALUATION	FEE
2200050	11/15/2022	CUPNYAN C TON TO DUTT D	217 W FIRST	OMNED	MPPDV IOT	MOW
	11/15/2022					0.00
2200951	11/15/2022	BUSY BEE CHILDCARE CENTER	1207 N ALABAMA RD	BJ&R SERVI	BUILD 144 FT COMMERCIAL FEN	BPC
BPC	11/15/2022	BUILDING COMM. PERMIT	329 - STRUCTURES OTHER THAN	BJ&R SERVI	3,420.00	51.00
			313 LINCOLN			
BPR	11/15/2022	BUILDING RESID. PERMIT	500 - RESIDENTIAL SOLAR PHO	SSYNAPTIC	0.00	437.50
2200953			10358 HWY 59 B 330 - SIGNS			
SIG	11/15/2022	SIGN PERMIT	330 - SIGNS	SMAM SIGNS	2,000.00	46.25
			107 CORRELL			MOW
MOW	11/16/2022	MOWING		OWNER	0.00	0.00
2200955	11/16/2022	N G SWAIN LLC	112 CORRELL	OWNER	WEEDY LOT	MOW
MOW	11/16/2022	MOWING		OWNER	0.00	0.00
2200956	11/17/2022	BAIRD, RUSSELL	307 W MILAM	BSAM CORTE	2 BATHROOMS: INSUL.S/R, ETC	BPC
BPC	11/17/2022	BUILDING COMM. PERMIT	435A - COMMERCIAL REMODELS	BSAM CORTE	1,400.00	46.25
2200957	11/17/2022	BAIRD, RUSSELL	313 W MILAM	BSAM CORTE	2 BATHROOMS: INSUL.S/R, ETC	BPC
BPC	11/17/2022	BUILDING COMM. PERMIT	435A - COMMERCIAL REMODELS	BSAM CORTE	1,400.00	46.25
2200958	11/17/2022	BAIRD, RUSSELL	313 W MILAM	PPRECISION	TOILETS/LAVATORIES FOR BATH	PLB
PLB	11/17/2022	PLUMBING PERMIT	900 - PLUMBING PERMITS	PPRECISION	0.00	45.00
2200959	11/17/2022	BAIRD, RUSSELL	307 W MILAM	PPRECISION	TOILETS/LAVATORIES FOR BATH	PLB
PLB	11/17/2022	PLUMBING PERMIT	900 - PLUMBING PERMITS	PPRECISION	0.00	45.00
2200961	11/17/2022	HARRISON BROTHERS PROPERTIE	224 W MILAM	BTOTAL	BREAKROOM/STAIRCASE/CONC.	BPC
BPC	11/17/2022	BUILDING COMM. PERMIT	435A - COMMERCIAL REMODELS	BTOTAL	2,000.00	37.00
2200962	11/17/2022	TEXANA MHMR	619 UNIVERSITY	MHUNTER'S	4TON GAS HEAT SYSTEM	MEC
MEC	11/17/2022	MECHANICAL PERMIT	800 - MECHANICAL PERMITS	MHUNTER'S	8,500.00	95.00
2200963	11/17/2022	REEVES, WILLIAM & PAULA	1312 KELVING WAY	MHUNTER'S	4TON 16SEER GAS FURNANCE	MEC
MEC	11/17/2022	MECHANICAL PERMIT	800 - MECHANICAL PERMITS	MHUNTER'S	8,500.00	95.00
2200964	11/17/2022	ROSALES, TERESA L	201 MAYS	MROBERSON	3TON HEAT PUMP W/EMRG. STRI	MEC
MEC	11/17/2022	MECHANICAL PERMIT	800 - MECHANICAL PERMITS	MROBERSON	10,300.00	105.00
2200965	11/18/2022	ABUNDANT LIFE CHRIST FELL	121 E AHLDAG	EGULF	BACKSIDE OF CHURCH: REWIRE	BLD-EC
BLD-EC	11/18/2022	BUILDING (E) COMMERCIAL	300 - BUILDING-ELECTRICAL	EGULF	2,000.00	37.00
2200966	11/18/2022	FERRER, MARITZA V	519 COLORADO	PJANICEK	NEW WATER HEATER	PLB
PLB	11/18/2022	PLUMBING PERMIT	900 - PLUMBING PERMITS	PJANICEK	0.00	30.00

11/18/2022 1:38 PM PROJECT VALUATION AND FEE REPORT

PROJECTS: 0 -ZZZZZZZZZZ

APPLIED DATES: 11/01/2022 THRU 11/18/2022

ISSUED DATES: 0/00/0000 THRU 99/99/9999 USE SEGMENT DATES

EXPIRE DATES: 0/00/0000 THRU 99/99/9999

STATUS: ALL

LOCATION PROJECT ISSUE DATE NAME CONTRACTOR DESCRIPTION PROJ TYPE SEGMENT DT DESCRIPTION BUILDING CODE SEG. CONT. VALUATION FEE

*** TOTALS *** NUMBER OF PROJECTS: 48 VALUATION: 99,667.64 FEES: 2,955.30

PAGE: 4

Item-13.

11/18/2022 1:38 PM PROJECT VALUATION AND FEE REPORT

PROJECTS: 0 -ZZZZZZZZZZ

APPLIED DATES: 11/01/2022 THRU 11/18/2022

ISSUED DATES: 0/00/0000 THRU 99/99/9999 USE SEGMENT DATES

EXPIRE DATES: 0/00/0000 THRU 99/99/9999

STATUS: ALL

*** SEGMENT RECAP ***

PROJECT SEGMENT - DESCRIPTION	# OF SEGMEN	TS VALUAT	CION FEE
BLD-EC - BUILDING (E) COMMERCIA	т.	3 19,500	77.50
BLD-ER - BUILDING (E) RESIDENTI		4 3,500	
BPC - BUILDING COMM. PERMIT	AL	5 28,220	343.50
BPR - BUILDING RESID. PERMIT	AL	6 0	1,001.80
DEV - DEVELOPMENT PERMIT	AL	1 0	50.00
MEC - MECHANICAL PERMIT	AL	4 44,777	435.00
MOW - MOWING	AL :	10 0	0.00
PLB - PLUMBING PERMIT	AL	13 0	0.00 695.00
SIG - SIGN PERMIT	AL	2 3,670	92.50
*** TOTALS ***	•	48 99 , 667	2,955.30

Item-13.

PAGE: 5

11/18/2022 1:38 PM PROJECT VALUATION AND FEE REPORT

PROJECTS: 0 -ZZZZZZZZZZZ

APPLIED DATES: 11/01/2022 THRU 11/18/2022

ISSUED DATES: 0/00/0000 THRU 99/99/9999 USE SEGMENT DATES

EXPIRE DATES: 0/00/0000 THRU 99/99/9999

STATUS: ALL

*** BUILDING CODE RECAP ***

BUILDING CODE - DESCRIPTION	# OF PROJECTS	# OF SEGMENTS	VALUATION	FEES
BLANK - *BLANK*	10	10	0.00	0.00
300 - BUILDING-ELECTRICAL	7	7	23,000.00	337.50
329 - STRUCTURES OTHER THAN BUILDINGS	2	2	3,420.00	93.00
330 - SIGNS	2	2	3,670.00	92.50
350 - FIRE ALARM SYSTEMS	1	1	0.00	0.00
435A - COMMERCIAL REMODELS	4	4	24,800.00	292.50
436 - NONRESIDENTIAL ADDITIONS	1	1	0.00	27.30
439 - ROOFING	2	2	0.00	57.50
500 - RESIDENTIAL SOLAR PHOTOVOLTAIC SYSTEM	2	2	0.00	875.00
800 - MECHANICAL PERMITS	4	4	44,777.64	435.00
900 - PLUMBING PERMITS	12	12	0.00	695.00
DEV - DEVELOPMENT PERMIT	1	1	0.00	50.00
*** TOTALS ***	48	48	99,667.64	2,955.30

PAGE: 6

Item-13.

	Recreational Vehicles (RV's) : Property LOG										
NO.	Recent Variance EXPIRES Inspection Date Location Owner		Utilities	Comments							
1	YES	12/9/2022	08/30/22	517 Black	Haywood Ross	NO	No Permits obtained for Water/Sewer or Electricity NOTE: No Water Acct. as of 11/18/22. On 10/11/22 60-day Variance Extentsion GRANTED				
2	YES	1/24/2023	07/06/22	212 E Dahlgren	Valerie Jefferson	YES	Variance Expired-Residential Construction in Progress (Extension Granted)				
4	YES	3/26/2023	08/30/22	532 E Elm	Juan Vasquez	YES	NOTE: No Water Acct. as of 8/30/22. On 9/26/22 6-Month Variance Extentsion GRANTED				
5	YES	4/10/2023	08/30/22	1605 Goode	Doran Steele	YES	NOTE: No Water Acct. as of 8/30/22. On 10/11/22 6-Month Variance Extentsion GRANTED				
15	YES	4/24/2023	08/30/22	820 Old Caney Rd.	Charles Washington	YES	On 10/24/22 6-Month Variance Extentstion GRANTED				
16											
17											
18											
19											

PAGE:

Item-13.

PROJECTS: 0 -ZZZZZZZZZZZ

APPLIED DATES: 12/01/2022 THRU 12/31/2022

ISSUED DATES: 0/00/0000 THRU 99/99/9999 USE SEGMENT DATES EXPIRE DATES: 0/00/0000 THRU 99/99/9999 USE SEGMENT DATES

STATUS: ALL

DEV

PROJECT ISSUE DATE NAME LOCATION CONTRACTOR DESCRIPTION PROJ TYPE SEGMENT SEGMENT DT DESCRIPTION BUILDING CODE SEG. CONT. VALUATION FEE

2200980 12/01/2022 NUTAITIS, JAMES 115 S FULTON EMARGON 2ND FLOOR: 200 AMP SERVICE BLD-ER 12/01/2022 BUILDING (E) RESIDENTIAL 300 - BUILDING-ELECTRICAL EMARGON 0.00 BLD-ER 35.00 2200981 12/02/2022 SIMS, BERNARD 2727 NELGA PB & C PLUMBING FOR DUPLEX ADDITIO PLB 900 - PLUMBING PERMITS 12/02/2022 PLUMBING PERMIT PB & C 0.00 65.00 2200982 12/05/2022 IRACHETA, MELISSA 603 LINCOLN BJOSEL REROOF W/25YR SHINGLES BPR 12/05/2022 BUILDING RESID. PERMIT 439 - ROOFING BJOSEL 0.00 31.25 2200983 12/05/2022 SANTES, MIGUEL A 315 E AHLDAG A MMEDINA 1.5TON MIN ISPLIT SYSTEM MEC 12/05/2022 MECHANICAL PERMIT 800 - MECHANICAL PERMITS MMEDINA 2,500.00 65.00 MEC 616 BOLING GREEN BWHARTON P 12X24' STORAGE BUILDING DEV 2200984 12/05/2022 FOLMAR, KELSEY 12/05/2022 DEVELOPMENT PERMIT DEV - DEVELOPMENT PERMIT BWHARTON P 50.00 2200985 12/05/2022 ST THOMAS THRIFT SHOP 530 E MILAM BSTOCKWELL PLAN REVIEW STRUCTURAL REMO PLNREV 12/05/2022 PLAN REVIEW COMMERCIAL PLAN - PLAN REVIEW BSTOCKWELL 31,000.00 PLNC 60.00 BFIRETRON NEW FIRE ALARM SYSTEM BFIRETRON 21,850.00 12/05/2022 BUILDING COMM. PERMIT 350 - FIRE ALARM SYSTEMS BPC 221.25 2100 REGIONAL MEDICAL DR PRLSITEWRK INSTALLATION STORM SEWER PLB 2200987 12/05/2022 MEHOP 900 - PLUMBING PERMITS PRLSITEWRK 12/05/2022 PLUMBING PERMIT 35.00 2200988 12/05/2022 RAHIM, SADDAIN 526 WILKES BDANIELG WHOLE COMPLEX: REROOF 30YR BPC 12/05/2022 BUILDING COMM. PERMIT 439 - ROOFING BDANIELG 60.000.00 634.00 2200989 12/06/2022 ST THOMAS EPISCOPAL CHURCH 418 W MILAM BSTOCKWELL OFFICE/WAITING RM BUILDOUT BPC 12/06/2022 BUILDING COMM, PERMIT 435A - COMMERCIAL REMODELS BSTOCKWELL 31,000.00 240.00 BPC 12/06/2022 ST THOMAS THRIFT SHOP 2200990 530 E MILAM BSTOCKWELL OFFICE/WAITING RM BUILDOUT DEV 12/06/2022 DEVELOPMENT PERMIT DEV - DEVELOPMENT PERMIT BSTOCKWELL 0.00 50.00 OWNER COSMETIC+REMOVE WALL 2200991 12/06/2022 STAVINOHA, KEVIN 123 STAVENA BPC 12/06/2022 BUILDING COMM. PERMIT 435A - COMMERCIAL REMODELS OWNER 300.00 30.00 522 W MILAM 2200992 12/06/2022 EMERSON HEIGHTS LLC BNATIONS NEW AFFORDABLE HOUSING+POND BPC 12/06/2022 BUILDING COMM. PERMIT 102 - NEW CONSTRUCTION-MULT BNATIONS 3,676,000.00 522 W MILAM 2200993 12/06/2022 EMERSON HEIGHTS LLC BNATIONS NEW AFFORDABLE HOUSING+POND DEV DEV - DEVELOPMENT PERMIT BNATIONS 12/06/2022 DEVELOPMENT PERMIT 0.00 DEV 50.00 521 W MILAM 2200994 12/06/2022 EMERSON HEIGHTS LLC BNATIONS NEW AFFORDABLE HOUSING COMP BPC 12/06/2022 BUILDING COMM. PERMIT 18,676.00 BPC 102 - NEW CONSTRUCTION-MULT BNATIONS 4,450,000.00 2200995 12/06/2022 EMERSON HEIGHTS LLC 521 W MILAM BNATIONS AFFORDABLE HOUSING COMPLEX DEV 0.00 12/06/2022 DEVELOPMENT PERMIT DEV - DEVELOPMENT PERMIT BNATIONS

50.00

PAGE: 2

Item-13.

PROJECTS: 0 -ZZZZZZZZZZ

APPLIED DATES: 12/01/2022 THRU 12/31/2022

ISSUED DATES: 0/00/0000 THRU 99/99/9999 USE SEGMENT DATES EXPIRE DATES: 0/00/0000 THRU 99/99/9999 USE SEGMENT DATES

STATUS: ALL

PROJECT SEGMENT	ISSUE DATE SEGMENT DT	NAME DESCRIPTION		CONTRACTOR SEG. CONT.	DESCRIPTION VALUATION	PROJ TYPE FEE
2200996 DEV		COFFMAN, ANNA DEVELOPMENT PERMIT	314 S SHEPPARD DEV - DEVELOPMENT PERMIT			DEV 50.00
2200997		•	408 PRICE DRIVE		PLACE 105 FT OF 6 FT TALL F	
BPR	12/08/2022	BUILDING RESID. PERMIT	329 - STRUCTURES OTHER THAN	OWNER	0.00	31.50
2200998 BPC		,	305 W MILAM 435A - COMMERCIAL REMODELS		DEMO AWNING/8'X5' OPENING+B 2,800.00	BPC 55.00
2200999 BPC		BAIRD, RUSSELL BUILDING COMM. PERMIT	307 W MILAM 435A - COMMERCIAL REMODELS		DEMO FRONT AWNING	BPC 30.00
2201000 BPC			1902 N RICHMOND 435A - COMMERCIAL REMODELS		17FTX22FT ADDON REAR OF BLD 5,000.00	BPC 72.50
2201001 BLD-ER		WILLEFORD, BOBBY BUILDING (E) RESIDENTIAL	1104 CRESTMONT 300 - BUILDING-ELECTRICAL		SERVICE UPGRADE 200AMP 2,500.00	BLD-ER 35.00
2201002 BPC		HARRISON BROTHERS PROPERTIE BUILDING COMM. PERMIT	224 W MILAM 300 - BUILDING-ELECTRICAL		ELECTRICAL: OULETS + SWITCH 1,200.00	BPC 37.00
2201003 BLD-EC		•	2727 NELGA 300 - BUILDING-ELECTRICAL		ELECT. FOR DUPLEX 4,500.00	BLD-EC 54.50
2201004 BPR		DELGADO, JOSE & DAISEY BUILDING RESID. PERMIT	515 E WAYSIDE 436 - NONRESIDENTIAL ADDITI	BMATA BMATA	6'X28' PATIO COVER EXTENDIN 0.00	BPR 50.00
2201005 PLB		SANCHEZ, MARIA E PLUMBING PERMIT	408 MOUTRAY 900 - PLUMBING PERMITS	PMASON PMASON	ELECT. TANKLESS W/H 0.00	PLB 30.00
2201006 BPR	12/12/2022 12/12/2022	·	509 SUNSET DRIVE 331 - CONCRETE APPLICATIONS		540SQFT OF CONC. DRIVEWAY 0.00	BPR 51.00
			109 E EMILY 645 - RESIDENTIAL STRUCTURE			
		•	613 BOLING GREEN 900 - PLUMBING PERMITS			PLB 35.00
	12/13/2022 12/13/2022		911 E BOLING HWY 331 - CONCRETE APPLICATIONS			
			2601 N RICHMOND 300 - BUILDING-ELECTRICAL			BLD-EC 303.00
	12/14/2022 12/14/2022		2829 GOLF CREST DR		WEEDY LOT 0.00	MOW 0.00

PROJECTS: 0 -ZZZZZZZZZZ APPLIED DATES: 12/01/2022 THRU 12/31/2022

ISSUED DATES: 0/00/0000 THRU 99/99/9999 USE SEGMENT DATES EXPIRE DATES: 0/00/0000 THRU 99/99/9999 USE SEGMENT DATES

STATUS: ALL

PROJECT ISSUE DATE NAME LOCATION CONTRACTOR DESCRIPTION PROJ TYPE SEG. CONT. VALUATION SEGMENT SEGMENT DT DESCRIPTION BUILDING CODE FEE 2201012 12/14/2022 WEAVER, FRANCIS BOONE 416 E ELM OWNER WEEDY LOT 0.00 12/14/2022 MOWING MOW OWNER 0.00 2201013 12/14/2022 ST THOMAS THRIFT SHOP 530 E MILAM EGULF ELECT. FOR NEW OFFICES BLD-EC 12/14/2022 BUILDING (E) COMMERCIAL 300 - BUILDING-ELECTRICAL EGULF 2,200.00 12/15/2022 HOUSOS, NICK & SUMMER 902 MEADOW LANE GARAGE CONVERSION/LIVING SP BPR 2201014 OWNER 12/15/2022 BUILDING RESID. PERMIT OWNER 0.00 160.00 MSALYER'S 3 DUCTS TO 2 ROOMS 2201015 12/16/2022 ST THOMAS THRIFT SHOP 530 E MILAM MEC 12/16/2022 MECHANICAL PERMIT 800 - MECHANICAL PERMITS MSALYER'S 900.00 55.00 30' X 20' ADDON FOR OFFICES BPC BRUBENS 647.50 12/16/2022 BUILDING COMM. PERMIT 436 - NONRESIDENTIAL ADDITI BRUBENS 73,379.00 2201017 12/16/2022 CUSTOM CREATIONS 202 N HOUSTON PAFTER HRS GAS TEST ONLY PT.B 900 - PLUMBING PERMITS PAFTER HRS 0.00 12/16/2022 PLUMBING PERMIT 35.00 PLB 2201018 12/19/2022 HUGHES, CONNIE 817 DAVID OWNER DEMOLITION OF STRUCTURE DEM 12/19/2022 DEMOLITIONS PERMIT 645 - RESIDENTIAL STRUCTURE OWNER DEM 0.00 50.00 2201019 12/19/2022 HUGHES, CONNIE 817 DAVID OWNER FLOODPLAIN DEVELOPMENT DEV - DEVELOPMENT PERMIT OWNER 12/19/2022 DEVELOPMENT PERMIT 50.00 2201020 12/20/2022 SPITZMILLER, ROBERT 719 LILY LANE MHUNTER'S REPLACE 3 TON GAS FURNACE MEC 800 - MECHANICAL PERMITS MHUNTER'S 6,500.00 110.00 12/20/2022 MECHANICAL PERMIT 2201021 12/20/2022 TEXANA CENTER 619 UNIVERSITY FHG FIRE INSTALL 26 HD SPRINKLER SYS PLB 12/20/2022 PLUMBING PERMIT 355 - FIRE SUPPRESSION SYST FHG FIRE 0.00 51.00 PT₂B 2201022 12/27/2022 HOBBS, KATY 2508 N FULTON OWNER REMODEL 78 SQ FT OF BATHROO BPR 36.00 12/27/2022 BUILDING RESID. PERMIT 0.00 435 - RESIDENTIAL REMODELS OWNER PLNREV 2201023 12/27/2022 NANYA PLASTICS CORP. 2081 FM 102 BMISSION PLAN REVIEW FOUNDATION 12/27/2022 PLAN REVIEW COMMERCIAL PLAN - PLAN REVIEW BMISSION 500,000.00 2201024 12/27/2022 BERGARA, AURORA 402 DELMAS OWNER HANDICAP RAMP + PLATFORM AD BPR 12/27/2022 BUILDING RESID. PERMIT 436 - NONRESIDENTIAL ADDITI OWNER 0.00 1902 N RICHMOND 2201025 12/27/2022 ALAS, GLADYS BRAUL 17'X22' ADD-ON TO EXISTING BPC 12/27/2022 BUILDING COMM. PERMIT 435A - COMMERCIAL REMODELS BRAUL 5,000.00 BPC 58.00 36' X 19' CONCRETE SLAB BPC 2201026 12/27/2022 ALAS, GLADYS 1902 N RICHMOND BHENRY BPC 12/27/2022 BUILDING COMM. PERMIT 331 - CONCRETE APPLICATIONS BHENRY 58.00 5,000.00 714 ROBERT VONDERAU EGULF BLD-EC FUEL BLDG: METER LOOP 12/27/2022 BUILDING (E) COMMERCIAL 300 - BUILDING-ELECTRICAL EGULF 1.00 0.00 BLD-EC

Item-13.

PAGE:

01/17/2023 6:16 PM

PROJECTS: 0 -ZZZZZZZZZZ

PROJECT VALUATION AND FEE REPORT

APPLIED DATES: 12/01/2022 THRU 12/31/2022

*** TOTALS *** NUMBER OF PROJECTS: 58

ISSUED DATES: 0/00/0000 THRU 99/99/9999 USE SEGMENT DATES

EXPIRE DATES: 0/00/0000 THRU 99/99/9999 USE SEGMENT DATES

STATUS: ALL

PROJECT SEGMENT	ISSUE DATE SEGMENT DT	NAME DESCRIPTION	LOCATION BUILDING CODE	CONTRACTOR SEG. CONT.	DESCRIPTION VALUATION	PROJ TYPE FEE
2201028 BPR		·	2807 JR COLLEGE BLVD 500 - RESIDENTIAL SOLAR PHO		INSTALL 27 SOLAR PANELS 0.00	BPR 437.50
2201029 BPR		ROBERSON, MICHAEL BUILDING RESID. PERMIT	1619 KELVING WAY 439 - ROOFING	BWEATHER BWEATHER	REROOF 19,787.00	BPR 163.00
2201030 BPC		CROSBY, JOHN BUILDING COMM. PERMIT		LLEVEL PRO	FOUNDATION REPAIR 32 PIERS 15,300.00	BPC 135.00
2201031 BPC		,	412 BREEZY LANE 439 - ROOFING	BFIRSTCALL BFIRSTCALL	REROOF W/30YR SHINGLES 13,000.00	BPC 114.00
		FRANCIS, MARSHALL BUILDING COMM. PERMIT	808 N RICHMOND 100 - NEW COMMERCIAL CONSTR		COMM LEAN TO ATTACH TO CAR 2,500.00	BPC 44.00
		VASQUEZ, JUAN PANIAGUA BUILDING (E) RESIDENTIAL		EJ&J OWNER	REPAIR METER LOOP & SERVICE 0.00	BLD-ER 35.00
2201034 PLB		RUST, ROSEMARY PLUMBING PERMIT	616 BOB O LINK 900 - PLUMBING PERMITS		GAS LINE FOR GENERATOR 0.00	PLB 85.00
2201035 MEC		SANCHEZ, JENNIFER MECHANICAL PERMIT		MROBERSON MROBERSON	3TON GAS FURNANCE 7,737.00	MEC 90.00
2201036 BLD-ER		MENDOZA, MARK BUILDING (E) RESIDENTIAL		EA BETTER EA BETTER	200AMP METER LOOP SERVICE 0.00	BLD-ER 35.00
	12/30/2022 12/30/2022	WCJC GYM PLUMBING PERMIT	911 E BOLING HWY 3-GYM 900 - PLUMBING PERMITS	PSOUTH TX	RELOCATE GAS LINE/TEST 0.00	PLB 95.00

Item-13.

PAGE: 4

VALUATION: 8,981,955.00 FEES: 41,176.40

01/17/2023 6:16 PM

PROJECT VALUATION AND FEE REPORT PAGE: 5

PROJECTS: 0 -ZZZZZZZZZZ APPLIED DATES: 12/01/2022 THRU 12/31/2022

ISSUED DATES: 0/00/0000 THRU 99/99/9999 USE SEGMENT DATES EXPIRE DATES: 0/00/0000 THRU 99/99/9999 USE SEGMENT DATES

STATUS: ALL

*** SEGMENT RECAP ***

PROJECT SEGMENT - DESCRIPTION	# OF SEGMENTS	VALUATION	FEE
BLD-EC - BUILDING (E) COMMERCIAL	4	46,701.00	395.90
BLD-ER - BUILDING (E) RESIDENTIAL	4	2,500.00	140.00
BPC - BUILDING COMM. PERMIT AL	17	8,364,330.00	36,669.25
BPR - BUILDING RESID. PERMIT AL	10	19,787.00	1,447.75
DEM - DEMOLITIONS PERMIT AL	1	0.00	50.00
DEV - DEVELOPMENT PERMIT AL	6	0.00	300.00
MEC - MECHANICAL PERMIT AL	4	17,637.00	320.00
MOW - MOWING AL	2	0.00	0.00
PLB - PLUMBING PERMIT AL	8	0.00	431.00
PLNC - PLAN REVIEW COMMERCIAL L	2	531,000.00	1,422.50
*** TOTALS ***	58	8,981,955.00	41,176.40

Item-13.

Monthly Report Nov-22

Room	Rentals	Amount	YTD
Main Hall	5	\$ 4,670.00	\$ 9,970.00
Pre-Function	0	\$ -	\$ -
O'Quinn	9	\$ 590.00	\$ 1,723.00
MTG A	6	\$ 325.00	\$ 550.00
MTG B		\$ -	\$ -
Duncan	3	\$ 420.00	\$ 1,418.00
Total	23	\$ 6,005.00	\$ 13,661.00

Room Rentals

Date	Room	Organization	Fee
11/2/2022	O'Quinn	Rotary	\$ 120.00
11/2/2022	MTG A	McCunis-Fox Health Insurance	\$ 50.00
11/5/2022	Duncan	Amber Glass	\$ 140.00
11/5/2022	Main Hall	Edwards Ministerial Alliance	\$ 1,070.00
11/6/2022	Duncan	Janelle Mendoza	\$ 140.00
11/8/2022	O'Quinn	Pilot Club	\$ 75.00
11/9/2022	O'Quinn	Rotary	\$ -
11/9/2022	MTG A	McCunis-Fox Health Insurance	\$ 50.00
11/12/2022	Duncan	Mercedes Watkins	\$ 140.00
11/12/2022	O'Quinn	C.G. Walwyn	\$ 160.00
11/13/2022	Main Hall	Melissa Gomez	\$ 300.00
11/16/2022	O'Quinn	Rotary	\$ -
11/16/2022	MTG A	McCunis-Fox Health Insurance	\$ 50.00
11/17/2022	O'Quinn	El Campo Memorial Seniors Program	\$ 75.00
11/17/2022	MTG A	DNA	\$ 75.00
11/18/2022	O'Quinn	Tamara McGrew	\$ 160.00
11/19/2022	Main Hall	Diamonback Gun Show	\$ 1,000.00
11/20/2022	Main Hall	Diamonback Gun Show	\$ 1,000.00
11/22/2022	O'Quinn	Pilot Club	\$ -
11/23/2022	MTG A	McCunis-Fox Health Insurance	\$ 50.00
11/26/2022	Main Hall	Emma Quintero	\$ 1,300.00
11/30/2022	MTG A	McCunis-Fox Health Insurance	\$ 50.00
11/30/2022	O'Quinn	Rotary	\$ -
Total:			\$ 6,005.00

Monthly Report Dec-22

Room	Rentals	Amount	YTD
Main Hall	4	\$ 3,110.00	\$ 13,080.00
Pre-Function	0	\$ -	\$ -
O'Quinn	8	\$ 625.00	\$ 2,348.00
MTG A	1	\$ 75.00	\$ 625.00
MTG B	0	\$ -	\$ -
Duncan	0	\$ -	\$ 1,418.00
Total	13		\$ 17,471.00

Room Rentals

Date	Room	Organization	Fee
12/3/2022	O'Quinn	Kristy Rico	\$ 220.00
12/7/2022	O'Quinn	Arlyn Fernandez	\$ 50.00
12/8/2022	Main Hall	Greg Brinkley	\$ 300.00
12/10/2022	Main Hall	Janet Knight	\$ 1,000.00
12/11/2022	O'Quinn	Martina Perez	\$ 160.00
12/13/2022	O'Quinn	Pilot Club	\$ 75.00
12/14/2022	O'Quinn	Rotary	\$ 120.00
12/17/2022	Main Hall	T.L. Pink	\$ 810.00
12/21/2022	O'Quinn	Rotary	\$ -
12/22/2022	MTGA	DNA	\$ 75.00
12/27/2022	O'Quinn	Pilot Club	\$ -
12/28/2022	O'Quinn	Rotary	\$ -
12/31/2022	Main Hall	Brittani May	\$ 1,000.00
Total:			\$ 3,810.00



Office of Emergency Management 1407 N. Richmond Rd., Wharton, TX 77488

Phone (979) 532-4811 x 502 Fax (979)532-1800

Date: October 24, 2022 To: Mr. Joseph Pace

Projects for November:

Continuing to work on updating NIMS training for all city employees (Police, EMS, City Hall, Civic Center and Municipal Court are done, still needing Fire 4, Public Works 10 and Parks 2)

Dates have been set to host the ICS 300 and 400 at the Wharton Civic Center Jan. 23 thru Jan. 27 with Instructors Rodney Grimmer and Gregory Babst, Ft Bend OEM.

Active Shooter Presentation for Boling Fire Department in Boling was done on 10/24/2022 at 7pm.

An Active Shooter Presentation has been scheduled for WCJC on November 16, 2022 at 630pm.

Submitted monthly reports to TxDot for the yearlong Comprehensive Traffic Grant for August.

Always tracking and monitoring possible severe weather information from the National Weather Service.

Disaster Financial Q & A class was hosted at the Wharton Civic Center on October 24 and 25, 2022, 9am to 5pm

Attend the 2022 Crime Stopper Conference in Abilene, Texas, on October 18 thru 21

Still waiting on WISD to conform a date & time for the third meeting for the Active Shooter Tabletop at the Wharton Civic Center. The drill will be based on a shooter at Wes Elementary.

National Night Out and Party Under the Bridge were two successful events in October.

DEA National Takeback was scheduled for Saturday October 29, 2022 from 10am to 2pm in the front parking lot of the Police Department. An IAP was completed for the event.

Participating in meetings with the Holiday Parade Committee and helping with planning for the parade which is scheduled for downtown on November 22, 2022. An IAP will be completed.

Registered to attend the 2022 Crime Stopper Conference in Abline, Texas, October 18 thru 21

Scheduled to attend the SETRAC Conference in Galveston, Texas, November 1 thru November 4

Bailiff duties for Wharton Municipal Court on November 9 for a Jury Trial and Bailiff duties for November 30 starting at 2pm on days.

Lt. Ben Guanajuato



Office of Emergency Management

1407 N. Richmond Rd., Wharton, TX 77488 Phone (979) 532-4811 x 502 Fax (979)532-1800

Date: November 5, 2022 To: Mr. Joseph Pace

Projects for December:

Continuing to work on updating NIMS training for all city employees (Police, EMS, City Hall, Civic Center and Municipal Court are done, still needing Fire 4, Public Works 10 and Parks 2)

Dates have been set to host the ICS 300 and 400 at the Wharton Civic Center Jan. 23 thru Jan. 27 with Instructors Rodney Grimmer and Gregory Babst, Ft Bend OEM.

Active Shooter Presentation for Maxim Egg Farm was done on 11/30/2022 and 12/01/2022 at 9:30am.

An Active Shooter Presentation was scheduled for WCJC Dorm Students on November 16, 2022 at 630pm. There were 120 students

Submitted monthly reports to TxDot for the yearlong Comprehensive Traffic Grant for August.

Always tracking and monitoring possible severe weather information from the National Weather Service.

Programed several portables for Wharton and Boling Fire Departments.

Still waiting on WISD to conform a date & time for the third meeting for the Active Shooter Tabletop at the Wharton Civic Center. The drill will be based on a shooter at Wes Elementary.

Holiday Parade this year was a successful event downtown on November 22, 2022. An IAP will be completed.

Working on the Blue Santa program for the Police Department last year we were able to help 689 kids, 238 Families in Wharton County. Our Goal this year is to reach 700 kids and 250 families. To date we have collected 21,025.00 and have spent over 20,000.00 on toys this year. Delivery Dates have been set for December 20 & 21 starting at 1pm each day.

Will be assisting with Movie Night on the Courthouse Lawn on December 16, 2022 starting at 630pm. The event is sponsored by the Wharton Lions Club.

No Bailiff duties for Wharton Municipal Court for the month of December.

Lt. Ben Guanajuato

CITY OF WHARTON **ESD 3 RESPONSE REPORT** FISCAL YEAR 2021-22 COMPARED WITH 2022-23

Month of	Resp	Emerg	Non	No		911	911		
Service	Per mon	Resp	Emerg	Loads	Transfers	OOCH	OBW	Flights	
Oct-20	315	176	0	137	2	41	126	3	2-MVA/1-GSW
Nov-20	246	141	0	105	0	33	100	2	Head Injury/Gun Shot
Dec-20	239	142	0	97	2	27	87	1	MVA
Jan-21	322	172	0	146	4	49	95	5	2MVA/2CVA/1GSW
Feb-21	281	176	0	105	2	38	129	6	GSW/MVA/ASSAULT/CVA/2TRAUMA
Mar-21	308	203	0	105	1	53	137	7	*See comment below
Apr-21	270	154	0	116	0	56	81	6	GSW/2AMS/2CVA/2FALLS
May-21	282	153	0	129	0	52	86	10	*See comment below
Jun-21	281	171	0	109	1	49	112	4	MVA/GI/GSW/AMS
Jul-21	326	186	0	140	0	54	125	3	CVA/SelfHarm/Cardiac
Aug-21	292	176	1	115	1	53	115	3	2CVA/1MVA
Sep-21	311	200	0	111	1	56	103	15	*See comment below
Totals	3473	2050	1	1415	14	561	1296	65	

Month of	Resp	Emerg	Non	No		911	911	
Service	Per mon	Resp	Emerg	Loads	Transfers	OOCH	OBW	Flights
Oct-22	286	181	0	105	0	58	107	6
Nov-22	283	158	0	125	0	48	98	4
Dec-22								
Jan-23								
Feb-23								
Mar-23								
Apr-23								
May-23								
Jun-23								
Jul-23								
Aug-23								
Sep-23								
Totals	569	339	0	230	0	106	205	10

2-Assault/1-MVA/1-Seizures/2-CVA 1MVA/2Seizures/1Fall

^{*}SEPT-22:3MVA/1Hemorrhage/2Fall/1Suicide/1Seizure/2Cardiac/1Respiratory/2CVA/1Trauma*

Yearly Tot	tals	Mon. Avg			Mon. Avg.
2001/02	2491	207	2012-2013	3253	271
2002/03	2688	224	2013-2014	3326	277
2003/04	2784	232	2014-2015	3770	314
2004/05	2444	203	2015-2016	3545	295
2005/06	2874	239	2016-2017	3490	291
2006/07	2928	244	2017-2018	3248	270
2007/08	3309	275	2018-2019	3244	270
2008/09	3425	285	2019-2020	3211	268
2009/2010	3205	267	2020-2021	3410	284
2010/2011	3208	267	2021-2022	3473	289
2011/2012	3364	280	2022-2023	286	285

³⁷ more calls than last year.

¹⁷ more emergent responses: last year 20 more no loads

^{*}MAR-22; 2 MVA/2 CARDIAC/1 FALL/1 CRUSH INJURY/1 SUICIDE ATTEMPT*

^{*}MAY-22: 1TRAUMA/2MVA/2CVA/2AM/S2CARDIAC/1SHOCK

CITY OF WHARTON **ESD 3 RESPONSE REPORT** FISCAL YEAR 2021-22 COMPARED WITH 2022-23

Month of	Resp	Emerg	Non	No		911	911		
Service	Per mon	Resp	Emerg	Loads	Transfers	OOCH	OBW	Flights	
Oct-20	315	176	0	137	2	41	126	3	2-MVA/1-GSW
Nov-20	246	141	0	105	0	33	100	2	Head Injury/Gun Shot
Dec-20	239	142	0	97	2	27	87	1	MVA
Jan-21	322	172	0	146	4	49	95	5	2MVA/2CVA/1GSW
Feb-21	281	176	0	105	2	38	129	6	GSW/MVA/ASSAULT/CVA/2TRAUMA
Mar-21	308	203	0	105	1	53	137	7	*See comment below
Apr-21	270	154	0	116	0	56	81	6	GSW/2AMS/2CVA/2FALLS
May-21	282	153	0	129	0	52	86	10	*See comment below
Jun-21	281	171	0	109	1	49	112	4	MVA/GI/GSW/AMS
Jul-21	326	186	0	140	0	54	125	3	CVA/SelfHarm/Cardiac
Aug-21	292	176	1	115	1	53	115	3	2CVA/1MVA
Sep-21	311	200	0	111	1	56	103	15	*See comment below
Totals	3473	2050	1	1415	14	561	1296	65	

Month of	Resp	Emerg	Non	No		911	911		1
Service	Per mon	Resp	Emerg	Loads	Transfers	ООСН	OBW	Flights	l
Oct-22	286	181	0	105	0	58	107	6	ŀ
Nov-22	283	158	0	125	0	48	98	4	ŀ
Dec-22	295	201	0	94	0	64	125	3	l
Jan-23									l
Feb-23									l
Mar-23									l
Apr-23									l
May-23									l
Jun-23									l
Jul-23									l
Aug-23									I
Sep-23									I
Totals	864	540	0	324	0	170	330	13	l

2-Assault/1-MVA/1-Seizures/2-CVA 1MVA/2Seizures/1Fall Fall/CVA/Assault

56 more calls than last year.

59 more emergent responses: last year 7 less no loads

^{*}SEPT-22:3MVA/1Hemorrhage/2Fall/1Suicide/1Seizure/2Cardiac/1Respiratory/2CVA/1Trauma*

Yearly To	tals	Mon. Avg	я.		Mon. Avg.
2001/02	2491	207	2012-2013	3253	271
2002/03	2688	224	2013-2014	3326	277
2003/04	2784	232	2014-2015	3770	314
2004/05	2444	203	2015-2016	3545	295
2005/06	2874	239	2016-2017	3490	291
2006/07	2928	244	2017-2018	3248	270
2007/08	3309	275	2018-2019	3244	270
2008/09	3425	285	2019-2020	3211	268
2009/2010	3205	267	2020-2021	3410	284
2010/2011	3208	267	2021-2022	3473	289
2011/2012	3364	280	2022-2023	864	288

^{*}MAR-22: 2 MVA/2 CARDIAC/1 FALL/1 CRUSH INJURY/1 SUICIDE ATTEMPT*

^{*}MAY-22: 1TRAUMA/2MVA/2CVA/2AM/S2CARDIAC/1SHOCK

City of Wharton Facilities Maintenance 2010 N. Fulton WHARTON, TEXAS 77488

INTERDEPARTMENTAL MEMO

DATE: DECEMBER 5, 2022

TO: JOSEPH PACE FROM: ROBERT BAKER

RE: PARKS DEPARTMENT MONTHLY REPORT – NOVEMBER

Mr. Pace,

Provided below is our Parks Department Monthly Report.

- 1. Routine Maintenance at City Parks & Facilities
- 2. Routine Maintenance for City Pool
- 3. Getting quotes for EMS sewer repair
- 4. Repaired leak at Riverfront Park restrooms
- 5. Wrapped court house trees with holiday lights
- 6. Repaired downtown building lights for holidays
- 7. Picked up and placed generator lights for parade
- 8. Assisted Chamber of Commerce with parade preparations
- 9. Assisted with farmer's market
- 10. Installed flashing over door at EMS to prevent rain from entering doorway
- 11. Cleaned trach receptacles for city parks
- 12. Trimmed limbs at police department
- 13. Spray all parks with herbicide & EMS
- 14. Trimmed trees at park area behind Little League

Thank you,

Bob

Robert Baker, Facility's Maintenance Director

bjimenez@cityofwharton.com

From: Robert Baker <rbaker@cityofwharton.com>

Sent: Wednesday, January 18, 2023 9:21 AM

To: bjimenez

Subject: December 2022 council report for Parks Department

Bob Baker

December 2022 council report for Parks Department

- 1. Routine maintenance at city parks
- 2. Routine maintenance at the city pool
- 3. Routine maintenance at city facilities
- 4. Removed fallen tree at Harris Park
- 5. Installed a new faucet at the police department
- 6. installed a new faucet in the city hall restroom
- 7. Drained and deep-cleaned fountain on the Santa Fe Trail
- 8. made preparations at city parks, the pool, and city facilities for freeze
- 9. replaced damaged fence at harris park
- 10. removed tree lights at the courthouse
- 11. trimmed trees at Mayfair, dinosaur, and riverfronts park
- 12. repaired drinking fountain at Croom park #1
- 13. got automatic locks installed on bathrooms at Croom park #1
- 14. sprayed herbicide at all parks
- 15. Removed fallen limbs and leaves at headstart
- 16. Filled in for animal control

November 2022

Incident Reports By Incident Type, Summary

Page 1 of 1

Incident '	Гуре	Total Incidents:
100	Fire, other	1
131	Passenger vehicle fire	3
150	Outside rubbish fire, other	1
322	Vehicle accident with injuries	5
324	Motor vehicle accident with no injuries	10
400	Hazardous condition, other	1
444	Power line down	1
445	Arcing, shorted electrical equipment	2
511	Lock-out	1
600	Good intent call, other	1
611	Dispatched & canceled en route	9
651	Smoke scare, odor of smoke	1
700	False alarm or false call, other	1
745	Alarm system sounded, no fire - unintentional	3
	Total Number of Incidents	
	Total Number of Incident Types	: 14

Print Date: 12/6/2022

Item-13.

December 2022

Incident Reports By Incident Type, Summary

Page 1 of 1

ncident	Туре	Total Incidents:
111	Building fire	3
131	Passenger vehicle fire	1
143	Grass fire	1
150	Outside rubbish fire, other	1
311	Medical assist, assist EMS crew	1
320	Emergency medical service incident, other	1
322	Vehicle accident with injuries	5
324	Motor vehicle accident with no injuries	2
412	Gas leak (natural gas or LPG)	3
445	Arcing, shorted electrical equipment	1
611	Dispatched & canceled en route	3
651	Smoke scare, odor of smoke	3
745	Alarm system sounded, no fire - unintentional	6
	Total Number of Incidents	: 31
	Total Number of Incident Types	: 13

Print Date:

1/3/2023

Item-13.

December 2022

Incident Reports By Incident Type, Summary

Page 1 of 1

Incident T	ype	Total Incidents:
111	Building fire	3
131	Passenger vehicle fire	1
143	Grass fire	1
150	Outside rubbish fire, other	1
311	Medical assist, assist EMS crew	1
320	Emergency medical service incident, other	1
322	Vehicle accident with injuries	5
324	Motor vehicle accident with no injuries	2
412	Gas leak (natural gas or LPG)	3
445	Arcing, shorted electrical equipment	1
611	Dispatched & canceled en route	3
651	Smoke scare, odor of smoke	3
745	Alarm system sounded, no fire - unintentional	6
	Total Number of Incidents	: 31
	Total Number of Incident Types	: 13

Print Date: 1/3/2023

PAUL WEBB, P.C.

ATTORNEYS AT LAW 221 NORTH HOUSTON STREET WHARTON, TEXAS 77488

PAUL WEBB VINCENT L. MARABLE III AMY ROD *

TELEPHONE: 532-5331 AREA CODE 979 FACSIMILE: 532-2902

* BOARD CERTIFIED - FAMILY LAW TEXAS BOARD OF LEGAL SPECIALIZATION

November 30, 2022

City of Wharton 120 E. Caney

Wharton, Texas 77488

Ambulance Service Applications / Permits

11/03 St. Christina's Ambulance Service, LLC - Nine e-mails and review of same;

11/04 Integrity Alliance Partners, LLC - Nine e-mails and review of same; 11/07 Research Secretary of State and Comptroller for account status on:

Research Secretary of State and Comptroller for account status on:
(1) St. Christina's Ambulance Service, LLC; and

(1) St. Christilla's Allibulance Service, ELC.

Integrity Alliance Partners, LLC;

11/09 St. Christina's Ambulance - Review and one e-mail to Paula Favors to approve; Integrity

Ambulance - Review of Permit; One e-mail to Paula Favors regarding approval;

City Council

11/10 Four e-mails of Agenda;

11/14 Review of Agenda; Trip to City Hall and attend Council meeting;

Four e-mails of Agenda and review of same;

Compute North

11/02 Two e-mails regarding Chapter 11;

Development Agreement

11/16 Review and sign Agreement; Telephone call to Gwyn Teves;

EMS / Prudencia

11/10 One e-mail to Christy Gonzales; One e-mail from Christy Gonzales; Telephone call to

Christy Gonzales;

11/16 Office conference with Christy Gonzales;

Frazier / FEMA

11/27 Review of Mayor Barker's FEMA letter;

Haywood Ross

11/02 Three e-mails and review of same;

I-69 Overpass

11/11 Office conference with Domingo Montalvo; Office conference with Josh Owens;

11/14 Prepare for meeting; Trip to Commissioner's Court; Attend meeting regarding overpass;

Telephone conference with Mayor Barker; Office conference with Doming

DEC 0 5 2872 - Page 213 -

Municipal Court

11/09 Attend City Trials and Pre-Trials;

TxDot

11/10

Telephone conference with Gwyn Teves; Three e-mails and review of same; Telephone conference with Domingo Montalvo; Telephone call to Christy Gonzales at EMS; Research of Transportation Code;

Wharton Little League

11/01	Fou

Four e-mails of Contract;

11/10

One e-mail to Brandi Jimenez; Four e-mails of Contract;

Attorney Fees

	•				
	(1)	Amy Rod		4.00) hrs. @ \$175.00 per hour =
	(2)	Paul Webb	ı	21.25	5 hrs. @ \$175.00 per hour = 3,718.75
	(3)	Tripp Marable	, ,		hrs. @ \$175.00 per hour =0-
	(4)	Audra Smith	1		hrs. @ \$175.00 per hour = <u>-0-</u>
Total.	Attorney	s Fees			
Expen	ses:		<i></i>		
_	Facsim	ile pages @	75 each		

Ex	penses:
	Facsimile pages @ .75 each
ļ	Xerox copies @ .10 each
ĺ	E-Mail 46 pages @ .25 each
	Color copies @ .30 each
То	tal Expenses

Previous Balance 3,7	10.95
Payment Received - 11/14/223,7	10.95

TOTAL INVOICE DUE 4,430.25



120 E. Caney Street ° Wharton, TX 77488 Phone (979) 532-2491° Fax (979) 532-0181

MEMORANDUM

Date: December 31, 2022

From: Paula Favors, City Secretary

To: Joseph R. Pace, City Manager

Subject: Wharton Municipal Court Monthly Report

Please find attached the monthly report for Wharton Municipal Court for the month of November and December 2022.

If you have any questions, please contact Paula Favors at (979) 532-2491 Ext. 225. Thank you.

City of Wharton Municipal Court Monthly Report

Description	Code	Amount	G/L Acct	Oct-22	Nov-22	Dec-22
Administration Fee	AF	\$10.00	3462	\$ 10.00	\$ 20.00	\$ 40.00
Arrest Fee	AR	\$5.00	3466	\$ 340.05	\$ 399.77	\$ 428.90
Administration Fee	AF2	\$20.00	3462	\$ 80.00	\$ 200.00	\$ 300.00
Court Technology Fund	CTF	\$4.00	13 3850	\$ 33.87	\$ 45.36	\$ 45.32
Driving Safety Course Administrative Fo	DSC	\$10.00	3453	\$ 50.00	\$ 40.00	\$ 90.00
Indigent Defense Fee	IDF	\$2.00	2050	\$ 16.94	\$ 18.35	\$ 13.32
State Traffic Fee &STF 19	STF - 5% SF	\$30.00	2050	\$ 1,554.85	\$ 1,601.23	\$ 1,502.73
School Crossing Guard Program	CS	\$20.00	3467			
Traffic Fee City	TFC	\$3.00	3471	\$ 102.36	\$ 102.07	\$ 98.56
Child Safety	CS-2	\$25.00	3467	\$ 25.00	\$ 75.00	\$ 67.61
Fine	FINE		3450	\$ 7,348.70	\$ 8,230.00	\$ 8,056.95
Judicial Fee City	JFCI	\$0.60	3462	\$ 5.08	\$ 5.50	\$ 4.00
Municipal Court Building Security	MCBS	\$3.00	19 3850	\$ 25.39	\$ 27.52	\$ 19.99
State Jury Fee	SJRF	\$4.00	2050	\$ 33.87	\$ 36.68	\$ 26.66
Time Payment Plan Local	TP-L	\$10.00	3448	\$ 20.00		
Time Payment Plan State	TP-S	\$12.50	2050	\$ 25.00		
Administration Fee	ADMIN	\$10.00	3462	\$ 150.90	\$ 253.80	\$ 804.80
Consolidated Costs	CC04	\$40.00	2050	\$ 338.63	\$ 366.92	\$ 266.54
Judicial Fee State	JFCT2	\$5.40	2050	\$ 45.71	\$ 49.53	\$ 35.98
Time Payment Fee Local	TP-L-E	\$2.50	3449	\$ 5.00		
Warrant Fee	WRNTFE	\$50.00	3462	\$ 866.23	\$ 926.76	\$ 563.01
Over Payment	ov		3462			
Collection Agency Fee	COLAGY		2058	\$ 907.58	\$ 1,096.28	\$ 759.19
Judicial Fee State	JFCT	\$3.40	2050			
State Jury Fee	FEE	\$4.00	2050			
State Indigent Fee	ST-IDF	\$2.00	2050			
Corrections Management Inst.	СМІ	\$0.50	2053			
Comp to Victims of Crime Fund	CVC	\$15.00	2050			
Juvenile Delinquency	JCD2	\$0.50	2050			
Consolidated Court Costs	ССС	\$17.00	2050			
Judicial Training	JCPT2	\$2.00	2050			
Civil Justice Fee State - MVF	CJFS	\$0.09	2050	\$ 0.39	\$ 0.27	
Civil Justice Fee Court - MVF	CJFC	\$0.01	462 - 2050	\$ 0.04	\$ 0.03	
Fugitive Apprehension	FA	\$5.00	2050			
Child Safety Seat	CSS	\$0.15	2050			
Texas Seat Belt - Children	TXSBLT	50%	2055	\$ 54.80	\$ 100.90	\$ 100.45

City of Wharton Municipal Court Monthly Report

Description	Code	Amount	G/L Acct	Oct-22	Nov-22	Dec-22		
Truancy Prevention Fund	TPF	\$2.00		\$ 16.95	\$ 10.35	\$	13.32	
Restitution	RST							
FTA Program - State	TLFTA1	\$20.00	10 2050	\$ 123.60	\$ 156.40	\$	80.00	
FTA Program - Vendor	TLFTA2	\$6.00	10 2059	\$ 107.40	\$ 114.00	\$	66.00	
FTA Program - City	TLFTA3	\$4.00	10 3451	\$ 71.60	\$ 76.00	\$	44.00	
Local Municipal Jury Fund	LMJF	\$0.10	2049	\$ 6.08	\$ 5.99	\$	8.11	
Time Payment Reimbursement Fee	TPRF	\$15.00	3448	\$ 223.55	\$ 97.17	\$	127.99	
CCC 2020	CCC20	\$62.00	2050	\$ 3,691.81	\$ 3,718.86	\$	4,905.39	
Local Court Technology Fund	LMCTF	\$4.00	13 3850	\$ 242.17	\$ 239.92	\$	324.47	
Local Truancy Prevention Fund	LTPDF	\$5.00	10 2050	\$ 302.73	\$ 299.91	\$	405.58	
Local Building Security Fund	LMCBSF	\$4.90	13 3851	\$ 296.66	\$ 239.90	\$	397.48	
Total				\$ 17,122.94	\$ 18,554.47	\$	19,596.35	
State Revenue				\$ 5,847.79	\$ 5,958.62	\$	6,843.94	
Less Service Fee				\$ 116.73	\$ 123.15	\$	107.65	
Total State Revenue				\$ 5,731.06	\$ 5,835.47	\$	6,736.29	
Monthly Separate Report								
Child Safety Seat	CSS	\$0.15	2050	\$ -	\$ -	\$	-	
Annual Separate Report								
Texas Seat Belt - Children	TXSBLT	50%	2055	\$ 54.80	\$ 100.90	\$	100.45	
City Revenue				\$ 10,205.37	\$ 11,284.67	\$	11,826.77	
Collection Agency - Linebargar				\$ 907.58	\$ 1,096.28	\$	759.19	
FTA Program - Vendor				\$ 107.40	\$ 114.00	\$	66.00	
Grand Total				\$ 17,122.94	\$ 18,554.47	\$	19,596.35	
	_							
Traffic Non-Parking				49	94		130	
Parking				1	2		4	
Non-Traffic State Law				38	23		10	
City Ordinance				28	33			
Dispositions prior to Trial				11	8		18	
Fined				10	8		-	
Cases Dismissed				0	0			
Dispositions dismissed by Prosecution				1	0			

City of Wharton Municipal Court Monthly Report

Description	Code	Amount	G/L Acct	Oct-22	Nov-22	Dec-22
Dispositions at Trial				102	95	116
Finding of Guilty				67	65	105
Dismissed at Trial by Prosecution				35	30	11
Dismissed After Driver Safety Course				11	5	6
Dismissed After Deferred Disposition				6	1	3
Dismissed After Proof of Financial Res			0	0	0	
Dismissed Compliance				5	12	19
Cases Appealed				1	0	0
Juvenile/Minor Transportation Code C	Juvenile/Minor Transportation Code Cases Filed				0	0
Juvenile/Alcoholic Beverage Code				0	1	0
Juvenile - Non-Traffic				0	0	0
Search Warrants				0	0	0
Arrest Warrants Issued - Class C				59	27	0
Arrest Warrants Issued - Felonies, Clas	s A & B			12	8	8
Magistrate - Class A & B & C				0	0	0
Magistrate - Felonies				0	0	0
Magistrate - Orders for Emergency Pro			0	0	0	

Memorandum

To: Joseph R. Pace

From: Chief Terry David Lynch

Date: 12/12/2022

Re: City Council Monthly Reports

Mr. Pace,

The attached report for the Wharton Police Department is for the month of November, for inclusion in the City Council packet.

Please contact me if you have any questions.

WHARTON PD YR 2022														
CATEGORY	JAN	FEB	MAR	APR	MAY	JUN	JUL	AUG	SEP	ОСТ	NOV	DEC	YR END TOTAL	AVERAGE PER DAY
CITATIONS	163	155	225	107	159	107	137	116	80	50	85		1,384	4.14
WARNINGS	177	235	208	182	156	92	125	93	66	55	76		1,465	4.39
CRASH REPORTS	35	21	26	26	28	21	23	25	27	29	22		283	0.85
CRIMINAL REPORTS	112	82	117	133	149	116	133	127	100	81	101		1,251	3.75
PATROL SECURITY CHECKS	3,968	3,381	3,066	3,928	4,466	4,642	4,502	4,989	4,291	3,863	3,375		44,471	133.15
POLICE CALLS FOR SERVICE	1,101	1,339	1,736	1,368	1,292	1,208	1,320	1,260	1,056	1,073	1,141		13,894	41.60
WEMS CALLS FOR SERVICE	183	274	286	258	272	256	306	284	281	269	269		2,938	8.80
WVFD CALLS FOR SERVICE	58	40	56	50	56	53	32	50	54	65	43		557	1.67
TOTAL CALLS FOR SERVICE-PD/FD/EMS	5,310	5,034	5,144	5,604	6,369	6,416	5,824	6,935	5,966	5,502	4,828		62,932	188.42
VICTIM ASSISTANCE CONTACTS	41	0	0	83	41	37	49	15	10	11	21		308	0.92
OPEN RECORDS REQUESTS	12	9	16	15	15	8	11	15	10	10	10		131	0.39
VISITOR LOG IN	62	43	63	45	44	31	43	47	43	48	35		504	1.51
911 CALL INTAKE	810	710	725	734	697	746	792	811	733	719	747		8,224	24.62
ANIMAL CONTROL CALLS	153	174	151	157	156	188	157	159	123	161	126		1,705	5.10
TAGGED JUNK VEHICLES	4	2	8	1	5	2	6	3	2	0	0		33	0.10

911 calls for November '22 were answered by WPD Telecommunicators under 10 seconds 88.22 % of the time.

Memorandum

To: Joseph R. Pace

From: Chief Terry David Lynch

Date: 1/18/2023

Re: City Council Monthly Reports

Mr. Pace,

The attached report for the Wharton Police Department is for the month of December, for inclusion in the City Council packet.

Please contact me if you have any questions.

WHARTON PD YR 2022														
CATEGORY	JAN	<u>FEB</u>	MAR	APR	MAY	JUN	JUL	<u>AUG</u>	<u>SEP</u>	ОСТ	NOV	DEC	YR END TOTAL	AVERAGE PER DAY
CITATIONS	163	155	225	107	159	107	137	116	80	50	85	124	1,508	4.13
WARNINGS	177	235	208	182	156	92	125	93	66	55	76	127	1,592	4.36
CRASH REPORTS	35	21	26	26	28	21	23	25	27	29	22	14	297	0.81
CRIMINAL REPORTS	112	82	117	133	149	116	133	127	100	81	101	89	1,340	3.67
PATROL SECURITY CHECKS	3,968	3,381	3,066	3,928	4,466	4,642	4,502	4,989	4,291	3,863	3,375	3,566	48,037	131.61
POLICE CALLS FOR SERVICE	1,101	1,339	1,736	1,368	1,292	1,208	1,320	1,260	1,056	1,073	1,141	1,170	15,064	41.27
WEMS CALLS FOR SERVICE	183	274	286	258	272	256	306	284	281	269	269	280	3,218	8.82
WVFD CALLS FOR SERVICE	58	40	56	50	56	53	32	50	54	65	43	28	585	1.60
TOTAL CALLS FOR SERVICE-PD/FD/EMS	5,310	5,034	5,144	5,604	6,369	6,416	5,824	6,935	5,966	5,502	4,828	5,044	67,976	186.24
VICTIM ASSISTANCE CONTACTS	41	0	0	83	41	37	49	15	10	11	21	11	319	0.87
OPEN RECORDS REQUESTS	12	9	16	15	15	8	11	15	10	10	10	12	143	0.39
VISITOR LOG IN	62	43	63	45	44	31	43	47	43	48	35	39	543	1.49
911 CALL INTAKE	810	710	725	734	697	746	792	811	733	719	747	734	8,958	24.54
ANIMAL CONTROL CALLS	153	174	151	157	156	188	157	159	123	161	126		1,705	4.67
TAGGED JUNK VEHICLES	4	2	8	1	5	2	6	3	2	0	0	6	39	0.11

911 calls for December '22 were answered by WPD Telecommunicators under 10 seconds 90.74 % of the time.



City of Wharton Public Works Department

1005 E. Milam Street ° Wharton, TX 77488 Phone (979) 532-2491 ext. 801 ° Fax (979) 531-1744

MEMORANDUM

Date: December 20, 2022

To: Joseph R. Pace, City Manager

From: Anthony Arcidiacono, Public Works Director

Subject: Public Works Monthly Report

The monthly report for the Public Works Department for November 20, 2022 through December 20, 2022 is as follows:

Streets

Asphalt all City streets

Maintenance all equipment; Completed inspections for equipment\vehicles due for the month

Mow and weed-eat all City right of ways

Street sweeper swept all City streets

Repair/Replace street and stop signs

Clean signs

Mowed at the Airport

Mowed Hwy 59 south and north

Mowed Santa Fe Ditch

Mowed Levee lots

Fleet inspections

Swept up leaves on Gallaher, Outlar, Rusk (street sweeper down indefinitely)

Prep old fire truck for Street Dept use

Trimmed bushes (at City barn) on Alabama Rd and Milam

Picked up cold lay from Waller County Asphalt

Demolished old burned house on Levee lot at Sunset St.

Set up barricades and traffic control for Christmas parade

Shaved edge of N. Alabama Rd from 1301 to Ahldag for striping

Blading and reshaping S. Sheppard

Repaired road in front of 1404 LaDelle

Training new employees on Gradall

Striped parking lot at Public Works

Drainage

Cleaned catch basins during heavy rain

Installed driveway approach – 30 ft of culvert pipe at 398 Hamilton, Brooks at Caney Creek Installed 40 ft of culvert pipe and covered with limestone for handi cap parking at Croom Park #2 Installed 50 ft of culvert pipe and covered with limestone for handi cap parking at Croom Park #1 Repaired culvert pipe separation at 302 Mahan

If you have any questions, please contact me at 979-532-2491 Ext. 800. Thank you.



City of Wharton Public Works Department

1005 E. Milam Street ° Wharton, TX 77488 Phone (979) 532-2491 ext. 801 ° Fax (979) 531-1744

MEMORANDUM

Date: January 20, 2023

To: Joseph R. Pace, City Manager

From: Anthony Arcidiacono, Public Works Director

Subject: Public Works Monthly Report

The monthly report for the Public Works Department for December 20, 2023 through January 20, 2023 is as follows:

Streets

Asphalt all City streets

Maintenance all equipment; Completed inspections for equipment\vehicles due for the month

Mow and weed-eat all City right of ways

Street sweeper swept all City streets

Repair/Replace street and stop signs

Clean signs

Mowed at the Airport

Mowed Hwy 59 south and north

Mowed Santa Fe Ditch

Mowed Levee lots

Fleet inspections

Prepared fleet for freeze

Repairs to Gradall

New tires for Motor Grader

Precut sink hole on N. East Ave near Alabama St

Filled in large sinkhole on N East Ave between Davis and Alabama St

Pulled up sidewalk and backfilled with dirt at Hesed House

Drainage

Cleaned catch basins during heavy rain

Repaired culvert pipe separation at 122 Kinkaid and Oliver

Cleaned out ditch and reset walkway at 505 S. East Ave

Clean out ditch and adjust driveway on 804 Koehl to improve drainage

Cleaned out ditch at 425 Croom to improve drainage

Cleaned out ditches on Boatwright to improve drainage

If you have any questions, please contact me at 979-532-2491 Ext. 800. Thank you.





120 E. Caney Street ° Wharton, TX 77488 Phone (979) 532-2491° Fax (979) 532-0181

MEMORANDUM

Date: December 15, 2022

From: Selena Rios, Customer Service Clerk To: Mr. Joseph R. Pace, City Manager

Subject: November 2022 Monthly Water / Sewer Report

GRAND TOTALS

SE WER TREATED		
Plant # 1 (S. East Ave.)	1.052	Million Gallons per Day Capacity 1.5 MGD
Plant # 2 (Highway 59)	0.278	Million Gallons per Day Capacity 0.5 MGD
DRINKING WATER PUMPED		
Well # 1 (Alabama Road)	5.938	Million Gallons
Well # 2 (Cloud Street)	7.383	Million Gallons
Well # 3 (Alabama Road)	4.770	Million Gallons
Well # 4 (Valhalla Street)	14.839	Million Gallons
Re-Read & Check for Leak	8	
Miscellaneous	4	
Turn off for no deposit	0	
OCC Chg-Read & Leave on	9	
Turn off service	16	
Turn on service	12	
Reconnection	26	
Check sewer backup	18	
Water leak	2	
Locate Lines	1	
Meter Maintenance	11	
Turn off for repairs	17	
Check for leak @ meter	5	
New Meter	7	
Take off vacation	2	
Put on vacation	0	
Water/sewer taps	1	
Pull Meter	0	
Get reading - curr billing	0	
Check for water pressure	3	
Public Work Service Requests	8	
Meter Information	0	
Read Check after Billing	0	

150





120 E. Caney Street ° Wharton, TX 77488 Phone (979) 532-2491° Fax (979) 532-0181

MEMORANDUM

Date: January 17, 2023

From: Selena Rios, Customer Service Clerk To: Mr. Joseph R. Pace, City Manager

Subject: December 2022 Monthly Water / Sewer Report

SEWER TREATED

SE WER TREATED		
Plant # 1 (S. East Ave.)	0.716	Million Gallons per Day Capacity 1.5 MGD
Plant # 2 (Highway 59)	0.247	Million Gallons per Day Capacity 0.5 MGD
DRINKING WATER PUMPED		1 7
Well # 1 (Alabama Road)	8.479	Million Gallons
Well # 2 (Cloud Street)	8.918	Million Gallons
Well # 3 (Alabama Road)	8.347	Million Gallons
Well # 4 (Valhalla Street)	16.695	Million Gallons
Re-Read & Check for Leak	11	
Miscellaneous	10	
Turn off for no deposit	0	
OCC Chg-Read & Leave on	12	
Turn off service	21	
Turn on service	11	
Reconnection	60	
Check sewer backup	17	
Water leak	3	
Locate Lines	0	
Meter Maintenance	10	
Turn off for repairs	53	
Check for leak @ meter	14	
New Meter	4	
Take off vacation	0	
Put on vacation	1	
Water/sewer taps	0	
Pull Meter	0	
Get reading - curr billing	11	
Check for water pressure	2	
Public Work Service Requests	6	
Meter Information	0	
Read Check after Billing	0	



120 E. Caney Street ° Wharton, TX 77488 Phone (979) 532-2491° Fax (979) 532-0181

MEMORANDUM

Date: December 27, 2022

From: Jimmy F. Nickolyn

To: City Manager, Joseph Pace.

Subject: Weedy Lot Report for the month of November 2022

There were $\underline{20}$ weedy lot letters mailed out. $\underline{5}$ memos were sent to mow during this time period. $\underline{25}$ lots were addressed during this time period.



120 E. Caney • Wharton, TX 77488 Phone (979) 532-2491 • Fax (979) 532-0181

MEMORANDUM

DATE: January 17, 2023

FROM: Claudia Velasquez, Building Official

TO: Joseph Pace, City Manager

City of Wharton Council Members

SUBJECT: Weedy Lot Report for the month of December 2022

There were 7 weedy lot letters mailed out of those 6 memos were sent to mow during this time period. 30 lots were addressed during this time period.

If you should have any questions, please contact me at (979) 532-4811 ext. 232. Thank You.





120 E. Caney Street ° Wharton, TX 77488 Phone (979) 532-2491° Fax (979) 532-0181

MEMORANDUM

Date: December 02, 2022

From: Dwayne Pospisil, Airport

To: Joseph R. Pace, City Manager

Subject: Wharton Regional Airport Fuel Report / Fuel Inventory November 2022.

1 2 3	63.59					
				Ī	63.59	
3		15	236		251	
	5	91.18			96.18	
4		22.94	860		882.94	
5	15.66	239.75		145.3	400.71	
6			550	-	550	
7			135	_	135	
8	16.44	30.67		_	47.11	
9					О	
10	41.38	5		•	46.38	
11	81.3	5.88		-	87.18	
12	40.89			-	40.89	
13	59.9			-	59.9	
14				-	О	
15		14.53	217	-	231.53	
16		20			20	
17		7.06		360	367.06	
18		47.49	6		53.49	
19				•	О	
20					О	
21				438	438	
22		50	600	•	650	
23	18	42.04	168	•	228.04	
24					О	
25					О	
26	180.5		970	-	1150.5	
27	10	30	690.5	-	730.5	
28	15.12	54.6		-	69.72	
29		_		450	450	
30		71.86	317	_	388.86	
31				-	О	
Total	547.78	748	4749.5	1393.3	7438.58	
100LL	6,858G					
JetA	12,393G					
Truck Usage	1,776G					





120 E. Caney Street ° Wharton, TX 77488 Phone (979) 532-2491° Fax (979) 532-0181

MEMORANDUM

Date: January 3, 2023

From: Dwayne Pospisil, Airport

To: Joseph R. Pace, City Manager

Subject: Wharton Regional Airport Fuel Report / Fuel Inventory December 2022.

	100LL B	100LL T	JetA B	JetA T	Total	
1	0	145.81	62		207.81	
2				500	500	
3	21.57				21.57	
4		39.51			39.51	
5					0	
6			550	320	870	
7	46.91	21.79		500	568.7	
8		39.64		300	339.64	
9	16.3	27.55	200		243.85	
10		50.06			50.06	
11					0	
12		28.99			28.99	
13		12			12	
14		4.39	6	150	160.39	
15	39.51		350	100	489.51	
16	37.3		300	78	415.3	
17	25.9	11.69			37.59	
18		12.02			12.02	
19		22.56	252	•	274.56	
20	26.4	5.9			32.3	
21	46.87	14.72	71	•	132.59	
22					0	
23				•	0	
24		13.56		•	13.56	
25	18			•	18	
26	279.47	86.81		•	366.28	
27	77.45	93.06		•	170.51	
28			390		390	
29	50.1	85.9			136	
30			500		500	
31	169.7	39.57			209.27	
Total	855.48	755.53	2681	1948	6240.01	
100LL	5,328G					
JetA	7,056G					
Truck Usage	2,820G					